Planning Studies and Zoning

Department of Planning and Economic Development

Anton Jerve, Long-Range Planning Manager

Bill Dermody, Current Planning Manager



STPAUL.GOV



Part 1: Studies and Plans

- What are planning studies?
- Where do they come from?
- Prioritization and relationships

Part 2: Zoning

- What is zoning?
- Zoning districts
- Types of zoning applications and processes
- Amending the code/zoning studies
- Administration of Master plans



What Are Planning Studies?

Citywide Plans	Small Area Plans	Zoning Studies	Master Plans
 General policy documents that direct City funding, decisions, and efforts under categories such as: Land Use Transportation Housing Parks 	Detailed policy document on neighborhoods or smaller areas. Typically has similar categories to citywide plans. Provide a vision for a specific area. Flexibility in implementation.	 Study resulting in changes to the Zoning Code or Zoning Map. 40-Acre studies Based on specific geography Text amendments Property owner- initiated Follow plans 	Detailed development regulations for large redevelopment sites (> 15 acres). May include: • Public infrastructure • Parks space • Development standards • Building design requirements Adopted as zoning.
Planning Tools		Implementation Tools	
Less Detailed			More Detailed



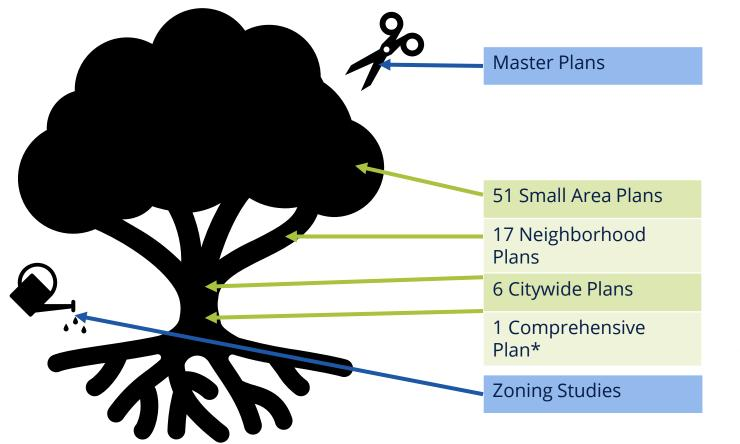
Where Do Planning Studies Come From?

Who	How	Yes, and
 State/Met Council State Law changes Comprehensive Plan Planning Commission Studies to implement plans Timely planning issues City Council Initiate through Planning Commission. Community request Request through City Council or Planning Commission to initiate a study OR may lead a study and submit to City. 	 Initiation Resolution Typically includes: A statement of the policy/zoning question or problem Scope of study Request to Planning Commission May include: Backing statistics Key events Community partners Geography Timeline 	 Coordinate with Planning Director to help with: Drafting resolution Providing research support Refining timeline for study Coordinating with Planning Commission Outreach with other city departments

How Are New Planning Studies Prioritized?



How Do New Planning Studies Relate to Each Other?



*Required to be updated every 10 years by state law. Comprehensive Plan rules when there is conflict between plans.



State requires comprehensive plans to be updated every 10 years through Metropolitan Council.

- Metropolitan Council sets regional growth estimates and policy (*Imagine 2050*) that cities must respond to in their comprehensive plan updating process.
- When a new Comprehensive Plan is adopted, the previous plan is decertified.
- Small area and neighborhood plans should be updated or recertified on that schedule.
- This policy has not been enforced consistently.
- Many small area plans relate to comprehensive plans that have been decertified.
- Planning to address this in the next plan update (kick off in winter 2025/2026).

2 Small Area Plans	26 Small Area Plans	19 Small Area Plans	4 Small Area Plans
1 Neighborhood Plan	4 Neighborhood Plans	7 Neighborhood Plans	5 Neighborhood Plans (including 2 under review)
-	2 Citywide Plans	2 Citywide Plans	2 Citywide Plans
20 th Century Comprehensive Plans*	2020 Comprehensive Plan (1999)*	2030 Comprehensive Plan (2010)*	2040 Comprehensive Plan (2019)

*decertified



Factors that contribute to implementation of planning studies:

- Timeliness: Too early or too late?
- Funding availability: Are there funding sources for implementation?
- Context: Has a there been fundamental change in context?
- Community support: Do people affected by the plan support it?
- Ambition: Is the plan over-ambitious or underwhelming?
- Inspiration: Does the plan inspire action?
- Land control: Does the City have sufficient influence on the land?
- Age: Has the plan aged beyond it's functional "shelf life"?
- Complexity: Is the plan overly complicated?



Project Stage	Potential Role (depends upon project)
1. Initiation	 Resolution to Planning Commission Coordination on outreach plan Identification of issues Refining scope
2. Drafting	Coordination on outreach eventsProject updates
3. Adoption	 Review and public hearing Responding to public hearing Direction to Planning Commission Official action (adoption, approval, etc.)



Part 2: Zoning

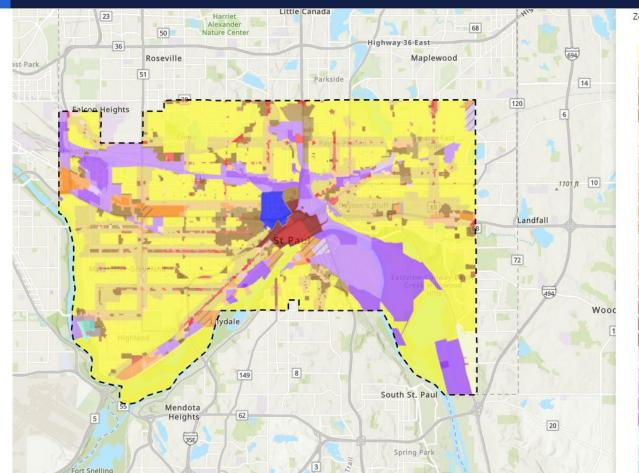


What is Zoning?

- Districts (on a map) + land use regulations (text)
 - Online zoning map: <u>https://www.stpaul.gov/departments/planning-and-economic-development/maps-and-data</u>
 - Chapters 60-69 in the Saint Paul Legislative Code: <u>https://library.municode.com/mn/st._paul/codes/code_of_ordinances?nodeId=PTII</u> <u>LECO_TITVIIIZOCO</u>
- Specifies which land uses are permitted (or conditionally permitted) in each zone
- Provides standards and conditions that govern each use, whether citywide or by district
- Addresses signage, site plans, subdivisions/plats, and processes too



Zoning Districts



Zoning RL One-Family Large Lot H1 Residential H2 Residential RM1 Multiple-Family **RM2** Multiple-Family RM3 Multiple-Family T1 Traditional Neighborhood T1M T1 with Master Plan T2 Traditional Neighborhood T3 Traditional Neighborhood T3M T3 with Master Plan T4 Traditional Neighborhood T4M T4 with Master Plan OS Office-Service B1 Local Business BC Community Business (converted) **B2** Community Business B3 General Business **B4** Central Business B5 Central Business Service IT Transitional Industrial ITM IT with Master Plan I1 Light Industrial 12 General Industrial 13 Restricted Industrial F1 River Residential F2 Residential Low F3 Residential Mid



Types of Zoning Applications

- Rezoning
- Conditional use permits (CUP)
- Variances
- Nonconforming use permits (NCUP; establishment, reestablishment, change)
- Determinations of similar use (DSU)
- Subdivisions/plats
- Appeals of zoning decisions (whether administrative or by board/commission)



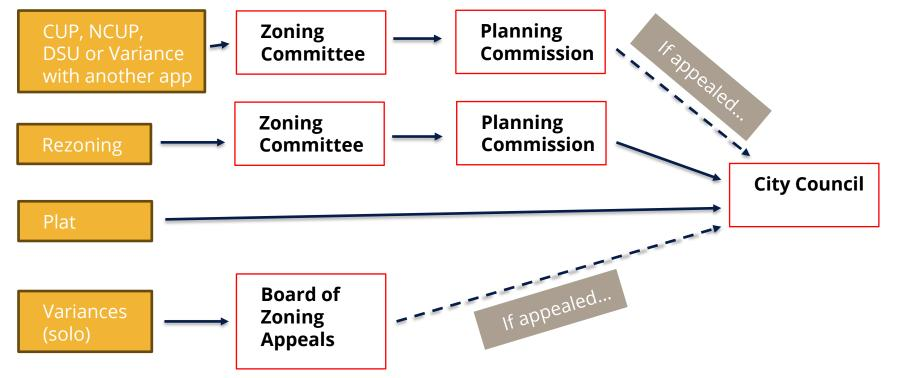
Conditional Use Permits

Must meet certain findings:

- a) The extent, location and intensity of the use will be in substantial compliance with the Saint Paul Comprehensive Plan and any applicable subarea plans which were approved by the city council.
- b) The use will provide adequate ingress and egress to minimize traffic congestion in the public streets.
- c) The use will not be detrimental to the existing character of the development in the immediate neighborhood or endanger the public health, safety and general welfare.
- d) The use will not impede the normal and orderly development and improvement of the surrounding property for uses permitted in the district.
- e) The use shall, in all other respects, conform to the applicable regulations of the district in which it is located.



Zoning Application Processes (that might go to City Council)





Amending the Zoning Code: Map Amendments

- Individual rezonings initiated by a property owner application
- Larger rezoning studies initiated by the Planning Commission or City Council
 - Typically accompany adopted area plans or are in response to a specific opportunity (e.g. a planned transit line)
 - Examples:
 - Marshall Avenue Zoning Study
 - Central Corridor Zoning Study
 - Hillcrest (The Heights) Zoning Study



Amending the Zoning Code: Text Amendments

- Initiated by the Planning Commission or City Council
- Typically takes 6+ months
 - Steps include research, formal initiation, release for public comment, 30+ day comment period, Planning Commission public hearing, Planning Commission recommendation, another 30-day comment period, City Council public hearing and action
- Recent examples:
 - Cannabis Zoning Study
 - 1-4 Housing Units Zoning Study

Master Plans

- Authorized by the Zoning Code, but live outside of it; are adopted by City Council resolution
- Can include more specific guidance on site layout, design, signage, and more
- Intended for large developments. Examples:
 - Hillcrest (The Heights) Master Plan
 - Ford (Highland Bridge) Master Plan
 - Snelling-Midway (United Village) Master Plan
 - West Side Flats Master Plan
 - Victoria Park Master Plan





Questions?

Anton Jerve Long-Range Planning Manager <u>Anton.Jerve@stpaul.gov</u>

Bill Dermody Current Planning Manager <u>Bill.Dermody@stpaul.gov</u>

Planning & Economic Development www.StPaul.gov/PED

