# SOUTHPORT BARGE TERMINAL

KNOW ALL PERSONS BY THESE PRESENTS: That Port Authority of the City of Saint Paul, a Minnesota corporation, fee owner, of the following described property situated in the City of Saint Paul, County of Ramsey, State of Minnesota:

Those parts of Lots 1, 2, 3, 4, 5, 6, 7, 8 and 9, inclusive, Block 50, The West St. Paul Real Estate and Improvement Syndicate Addition No. 4, lying Westerly of a curved line concave to the East having a radius of 2,906.62 feet, and which line passes through a point on the Northwesterly line of said Lot 1 distant 133.12 feet Northeasterly from the most Westerly corner of said Lot 1 and through a point on the Southeasterly line of said Lot 9 distant 86.41 feet Northeasterly from the most Southerly corner of said Lot 9, and those parts of adjoining Wyoming Street, vacated, and of the Southeasterly half of adjoining Winona Street, formerly Lucy Street, vacated, which lie between the extensions across said streets of said curved line and the Southwesterly line of said Block 50.

#### AND

Lots 1, 2, 3, 4, 5, 6, 7, 8 and 9, inclusive, Block 57, The West St. Paul Real Estate and Improvement Syndicate Addition No. 4, that part of the Southwesterly half of adjoining Versailles Avenue, vacated, lying between the extensions across said avenue of the Northwesterly line of said Lot 1 and the Southeasterly line of said Lot 9 and those parts of adjoining Belvidere Street, vacated, and of the Northwesterly half of adjoining Winona Street, formerly Lucy Street, vacated, which lie between the extension across said streets of the center line of said Versailles Avenue and the Southwesterly line of said Block 57.

#### AND

Those parts of Blocks 45, 46, 47, 48 and 49, and all vacated alleys within said blocks, The West St. Paul Real Estate and Improvement Syndicate Addition No. 3; Blocks 51, 52, 53, 54, 55 and 56, and all alleys within said blocks, The West St. Paul Real Estate and Improvement Syndicate Addition No. 4; the following vacated streets and avenues: Annapolis Street, Greve Avenue, Wyoming Street, Winona Street (formerly Lucy Street), Belvidere Avenue (formerly Belvidere Street), Lamprey Avenue, Argonne Street (formerly Woodford Avenue), and Versailles Avenue; the Levees shown on said The West St. Paul Real Estate and Improvement Syndicate Addition No. 3 and said The West St. Paul Real Estate and Improvement Syndicate Addition No. 4; and Government Lot 8, all in Section 9, Township 28 North, Range 22 West, Ramsey County, Minnesota, described as follows:

Commencing at the southwest corner of said Section 9; thence easterly, on an assumed bearing of North 89 degrees 28 minutes 04 seconds East, along the south line of said Section 9, a distance of 1869.76 feet to the southeasterly extension of the center line of vacated Versailles Avenue, said point being the point of beginning of the land to be described; thence North 31 degrees 55 minutes 56 seconds West, along the center line of said vacated Versailles Avenue, a distance of 545.30 feet to the intersection with a line 50.00 feet Northeasterly of, and parallel with, the main track center line of the Chicago, Rock Island and Pacific Railroad Company; thence northwesterly, along said parallel line, being a 2806.62 foot radius non-tangential curve, concave to the northeast, having a central angle 1 degree 16 minutes 26 seconds, an arc length of 62.40 feet and a chord bearing of North 28 degrees 01 minute 29 seconds West, to the intersection with the center line of said vacated Wyoming Street, said point of intersection also being a point on the southeasterly extension of the following described Line A:

# Line A

Beginning at a point on the Northwesterly line of Lot 10, said Block 51, distant 124.71 feet Southwesterly from the most Northerly corner of said Lot 10, measured along said Northwesterly line; thence Southerly along a curved line concave to the East having a radius of 2806.62 feet and passing through a point on the Southwesterly line of Lot 13, said Block 51, distant 185.03 feet Northwesterly from the most Southerly corner of said Block 51, measured along the Southwesterly line of said Block 51,

thence Northwesterly, along said Line A and its extensions, being a 2806.62 foot non-tangential curve, concave to the northeast, central angle 7 degrees 53 minutes 33 seconds, having a chord bearing of North 23 degrees 22 minutes 07 seconds West, a distance of 386.61 feet to the center line of said vacated Winona Street; thence South 58 degrees 04 minutes 04 seconds West, not tangent to the last described curve, along said center line, a distance of 0.50 feet to said line 50.00 feet Northeasterly of, and parallel with, the main track center line of the Chicago, Rock Island and Pacific Railroad Company; thence Northwesterly, along said parallel line, being a non-tangential, 2806.62 foot radius curve, concave to the northeast, central angle 4 degrees 02 minutes 49 seconds, chord bearing North 17 degrees 28 minutes 24 seconds West, a distance of 198.24 feet; thence North 15 degrees 27 minutes 00 seconds West, tangent to said curve, a distance of 198.22 feet to the northwesterly line of said The West St. Paul Real Estate and Improvement Syndicate Addition No. 4, said line also being known as the center line of Belvidere Street; thence North 58 degrees 04 minutes 04 seconds East, along said northwesterly line of said The West St. Paul Real Estate and Improvement Syndicate Addition No. 4, a distance of 18.60 feet to the west line of said Government Lot 8; thence North 0 degrees 37 minutes 15 seconds West, along said west line of Government Lot 8, as distance of 43.38 feet, to the Northwest corner of said Government Lot 8; thence North 89 degrees 35 minutes 17 seconds East, along the north line of said Government Lot 8, a distance of 1807 feet, more or less, to the shoreline of the Mississippi River; thence southerly, along said shoreline, to the south line of said Section 9; thence westerly, along said south line of Section 9, a distance of 1358 feet, more or less, to the point of beginning and there terminating.

# AND

That part of the Southwest Quarter of the Southwest Quarter of Section 9, Township 28, Range 22, lying Northeasterly of the Chicago, Rock Island and Pacific Railroad Company's right-of-way, being bounded on the Southerly side by the center line of Belvidere Street.

# AND

That part of Government Lot 9, Section 9, Township 28, Range 22, lying Northeasterly of the Chicago, Rock Island and Pacific Railroad Company's right-of-way and lying Southeasterly and Easterly of the hereinafter described Line A:

#### Line A

Commencing at the southwest corner of Section 9, Township 28, Range 22, Ramsey County, Minnesota; thence North 89 degrees 28 minutes 04 seconds East, assumed bearing, along the south line of the Southwest Quarter of said of Section 9, a distance of 290.72 feet to the point of beginning of the line to be described; thence North 25 degrees 04 minutes 25 seconds East 2363.69 feet; thence North 64 degrees 23 minutes 37 seconds East 269.33 feet; thence North 8 degrees 42 minutes 37 seconds East 195.00 feet; thence North 85 degrees 32 minutes 37 seconds East 200.00 feet and there terminating.

#### AND

Tracts C, D, E, F, G and H, Registered Land Survey Number 446, Ramsey County, Minnesota

#### AND

That part of Government Lot 7, Section 9, T.28N., R.22W., Ramsey County, Minnesota, shown as Levee on the recorded plat of Moriarty's Addition to St. Paul Minn., said Ramsey County, more particularly described as follows:

Beginning at the most southerly southeast corner of Registered Land Survey No. 446, said Ramsey County, said point being on the south line of said Government Lot 7; thence North 9 degrees 57 minutes 58 seconds East, along an east line of said Registered Land Survey No. 446; thence North 89 degrees 35 minutes 17 seconds East, along a south line of said Registered Land Survey No. 446, a distance of 133 feet, more or less, to the shoreline of the Mississippi River; thence southerly, along said shoreline, also being the east line of said Government Lot 7, to the southeast corner of said Government Lot 7; thence South 89 degrees 35 minutes 17 seconds West along said south line of Government Lot 7, a distance of 130 feet, more or less, to the point of beginning and there terminating.

## AND

Those parts of Government Lots 7 and 15, Section 9, Township 28 North, Range 22 West, Ramsey County, Minnesota and those parts of vacated Minerva Street and vacated Jeanne Avenue, Campbell's Addition to St. Paul Minn., said Ramsey County, all lying north of the north line of Registered Land Survey Number 446, said Ramsey County, lying southeasterly of the hereinafter described Line A, and lying southwesterly of the following described line and its southeasterly extension:

Commencing at the center of said Section 9; thence South 0 degrees 50 minutes 30 seconds East, assumed bearing, along the East line of the Southwest Quarter of said Section 9 for 894.00 feet; thence North 89 degrees 38 minutes 00 seconds East for 282.68 feet, to the point of beginning of the line to be described; thence North 60 degrees 11 minutes 00 seconds West for 2,482.2 feet and said described line there terminating.

### Line A

Signature

Commencing at the southwest corner of Section 9, Township 28, Range 22, Ramsey County, Minnesota; thence North 89 degrees 28 minutes 04 seconds East, assumed bearing, along the south line of the Southwest Quarter of said Section 9, a distance of 290.72 feet to the point of beginning of the line to be described; thence North 25 degrees 04 minutes 25 seconds East 2363.69 feet; thence North 64 degrees 23 minutes 37 seconds East 269.33 feet; thence North 08 degrees 42 minutes 37 seconds East 195.00 feet; thence North 85 degrees 32 minutes 37 seconds East 200.00 feet and there terminating.

Has caused the same to be surveyed and platted as SOUTHPORT BARGE TERMINAL, and does hereby dedicate to the public for public use forever the public ways and the drainage and utility easements as shown on this plat.

In witness whereof said Port Authority of the City of Saint Paul, a Minnesota corporation, has caused these presents to be signed by its proper officer this \_\_\_\_\_ day of \_\_\_\_\_\_, 20\_\_\_\_\_.

# SIGNED: PORT AUTHORITY OF THE CITY OF SAINT PAUL

corporation, on behalf of the corporation.

STATE OF \_\_\_\_\_\_
COUNTY OF \_\_\_\_\_

The foregoing instrument was acknowledged before me this \_\_\_\_\_ day of \_\_\_\_\_\_, 20\_\_\_\_\_, by \_\_\_\_\_\_, as \_\_\_\_\_\_ of Port Authority of the City of Saint Paul, a Minnesota

Printed Name, Title

# Signature Printed Name, Notary Notary Public, \_\_\_\_\_ County, \_\_\_\_\_ My Commission Expires \_\_\_\_\_

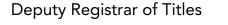
#### SURVEYORS CERTIFICATION

I, Max I. Stanislowski, Licensed Land Surveyor, do hereby certify that I have surveyed or directly supervised the survey of the property described on this plat; prepared this plat or directly supervised the preparation of this plat; that this plat is a correct representation of the boundary survey; that all mathematical data and labels are correctly designated on this plat; that all monuments depicted on this plat have been correctly set; that all water boundaries and wet lands, as defined in Minnesota Statutes, Section 505.01, Subd. 3, as of the date of the surveyor's certification are shown and labeled on this plat; and all public ways are shown and labeled on this plat.

| plat; and all pub                              | olic ways are sho | own and labeled                       | on this plat | t.        |         |                   |          |                |              |
|--|-------------------|---------------------------------------|--------------|-----------|---------|-------------------|----------|----------------|--------------|
| Dated this                                     | day of            |                                       | , 20_        | ·         |         |                   |          |                |              |
|  |                   |                                       |              |           |         |                   |          |                |              |
| Max L. Stanislov<br>Minnesota Licer            |                   | yor                                   |              |           |         |                   |          |                |              |
| STATE OF MIN<br>COUNTY OF H                    |                   |                                       |              |           |         |                   |          |                |              |
|  | =                 | tificate was ack<br>ki, a Licensed La | _            |           | ne this |                   | day of _ |                |              |
| Signature<br>Notary Public, H<br>My Commission | •                 | -                                     |              | Printe    | ed Name | e, Notar <u>y</u> | <b>/</b> |                |              |
| CITY OF SAINT                                  | PAUL, MINNE       | SOTA                                  |              |           |         |                   |          |                |              |
| I do hereby ce<br>Saint Paul, Min              |                   | e day o<br>d this plat.               | of           |           |         | _, 20             | , the C  | ity Council of | the City of  |
| Ву:  |                   | , Cl                                  | erk          |           |         |                   |          |                |              |
|  |                   | ND ELECTION S                         |              |           |         | the ver           | or 20    | on the land h  | parainhafara |
| described have                                 | been paid. Al     | so, pursuant to<br>day of             | Minnesota    | Statutes, | Section | n 272.12          |          |                |              |
| Christopher A.                                 | Samuel, Ramsey    | County Auditor                        | r/Treasurer  |           |         |                   |          |                |              |
| Ву:  |                   | , De <sub>l</sub>                     | puty         |           |         |                   |          |                |              |
|  |                   |                                       |              |           |         |                   |          |                |              |
| COUNTY SURV                                    | 'EYOR             |                                       |              |           |         |                   |          |                |              |
| Pursuant to                                    |                   | tutes Section<br>)                    | 383A.42,     | this pla  | t has   | been              | approved | this           | _ day of     |
| <br>Daniel D. Baar                             | I S               |                                       |              |           |         |                   |          |                |              |

# **REGISTRAR OF TITLES**, County of Ramsey, State of Minnesota

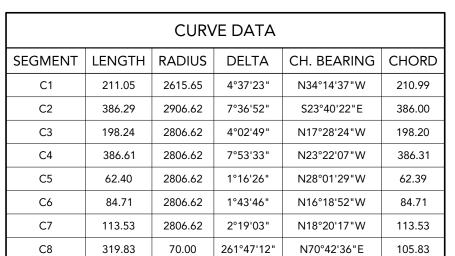
I hereby certify that this plat of SOUTHPORT BARGE TERMINAL was recorded in the office of the Registrar of Titles for public record on this \_\_\_\_\_\_ day of \_\_\_\_\_\_\_, 20\_\_\_\_\_, at \_\_\_\_\_ o'clock \_\_\_\_\_.M. and was duly filed in Book \_\_\_\_\_\_ of Plats, Pages \_\_\_\_\_\_, \_\_\_\_\_, and \_\_\_\_\_\_, as Document Number \_\_\_\_\_\_.



Ramsey County Surveyor

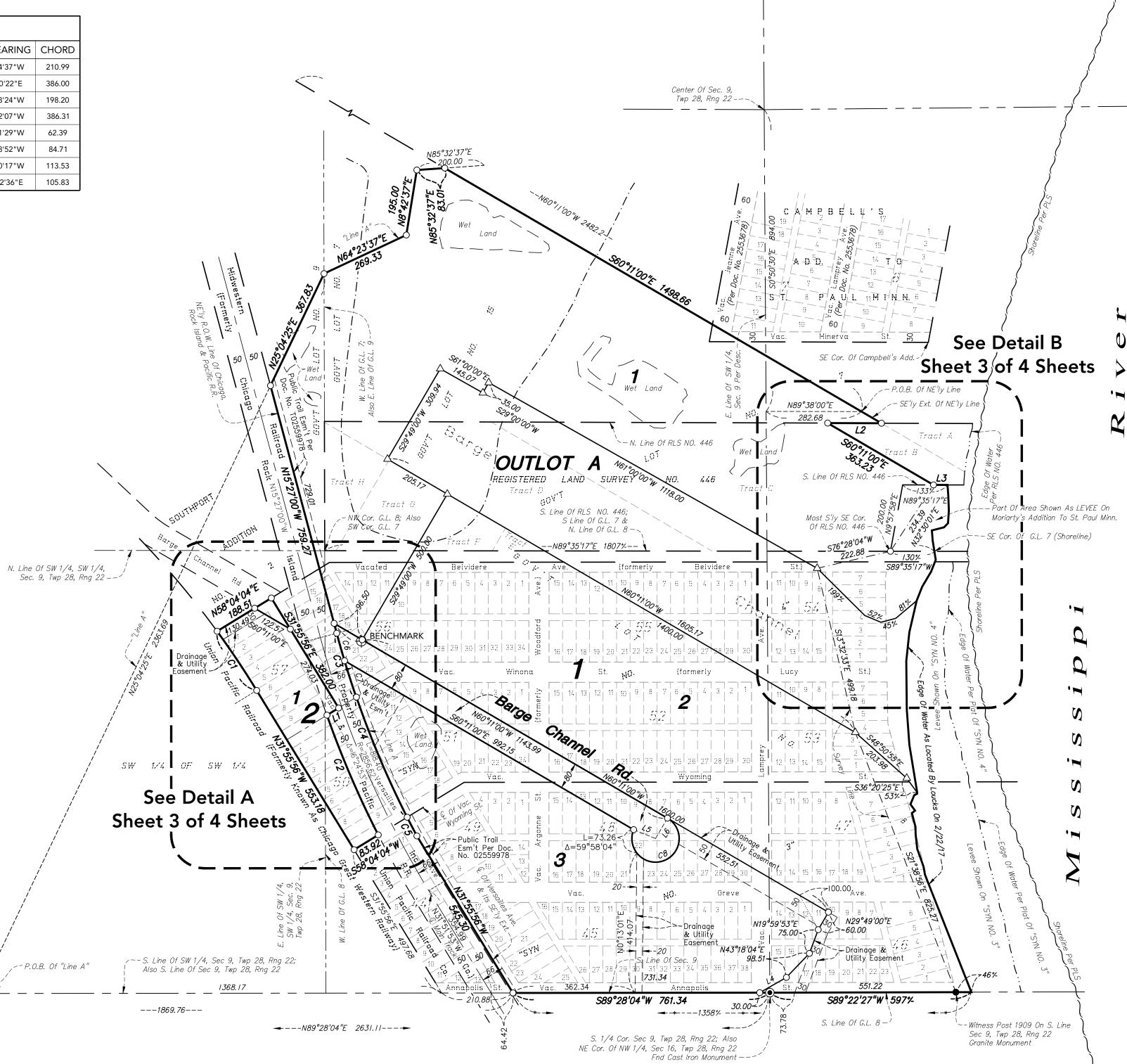


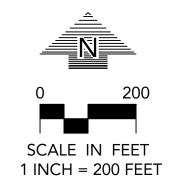
# SOUTHPORT BARGE TERMINAL



\_\_\_ SW Cor. Sec 9, Twp 28, Rng 22 Fnd Cast Iron Mon.

| LINE DATA |        |             |  |  |  |  |  |
|-----------|--------|-------------|--|--|--|--|--|
| SEGMENT   | LENGTH | DIRECTION   |  |  |  |  |  |
| L1        | 40.63  | S58°04'04"W |  |  |  |  |  |
| L2        | 159.52 | S89°42'38"W |  |  |  |  |  |
| L3        | 42±    | N89°35'17"E |  |  |  |  |  |
| L4        | 91.01  | N59°43'58"E |  |  |  |  |  |
| L5        | 70.00  | S68°23'48"E |  |  |  |  |  |
| L6        | 70.00  | N29°49'00"E |  |  |  |  |  |





BEARINGS ARE BASED ON THE SOUTH LINE OF THE SW 1/4, SEC 9, TWP 28, RNG 22 HAVING A BEARING OF NORTH 89°28'04" EAST.

O DENOTES 1/2 INCH X 14 INCH IRON PIPE SET, MARKED "LS 48988"

△ DENOTES "PK NAIL" SET WITH WASHER, MAKED "LS 48988"

DENOTES FOUND 1/2 INCH IRON PIPE, UNLESS
OTHERWISE SHOWN

G.L. DENOTES GOVERNMENT LOT

RLS DENOTES REGISTERED LAND SURVEY

"SYN NO. 3" DENOTES PLAT OF THE WEST ST. PAUL REAL ESTATE AND IMPROVEMENT SYNDICATE ADDITION NO. 3

"SYN NO. 4" DENOTES PLAT OF THE WEST ST. PAUL REAL ESTATE AND IMPROVEMENT SYNDICATE ADDITION

#### BENCHMARK

TOP NUT OF HYDRANT LOCATED ON N. SIDE OF BARGE CHANNEL ROAD & 100 FT EAST OF RAILROAD, AS SHOWN HEREON.
ELEVATION = 704.31 FT (NAVD88)

HIGHEST KNOWN WATER ELEVATION: 709.79 FEET (NAVD 88) PER NATIONAL OCEANIC & ATMOSPHERIC ADMINISTRATION ON 4/16/1965

SEE DETAIL E (SHEET 4 OF 4 SHEETS) FOR PLATTED STREETS WIDTHS AND VACATION DOCUMENT NUMBERS.

# VICINITY MAP

SECTION 9, TOWNSHIP 28, RANGE 22, RAMSEY COUNTY, MINNESOTA

