



Carroll Ave

ocument was prepared by the Saint Paul Planning and Economic Development Department and is intended to be used for ce and illustrative purposes only. This drawing is not a legally recorded plan, survey, official tax map or engineering scher not intended to be used as such. Data sources: City of Saint Paul (Parks, Street Centerlines, Libraries, Rec Centers); Rar

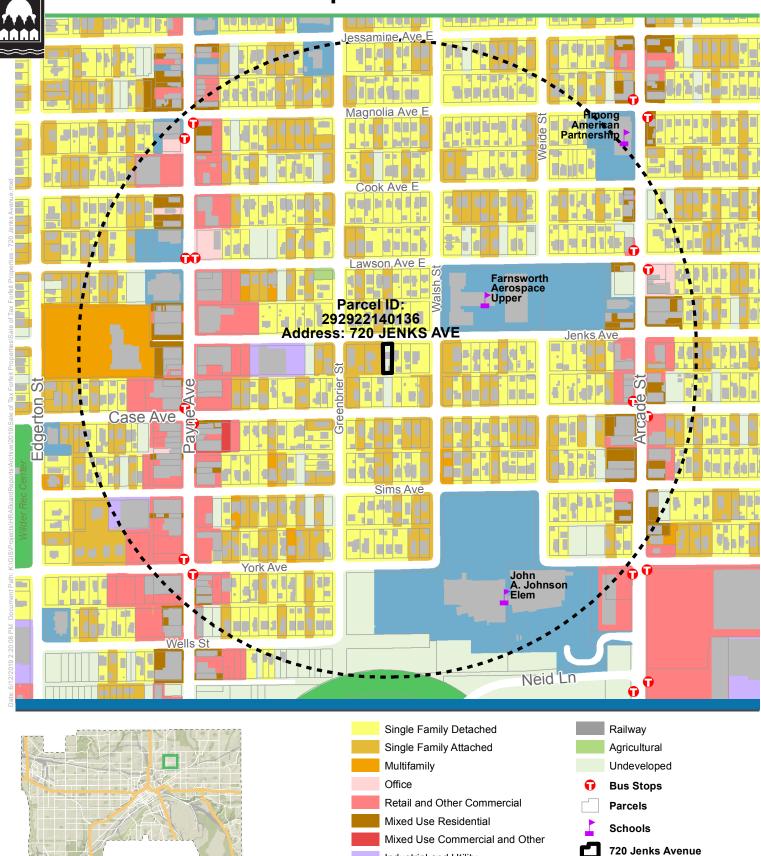
1.0

0.05 0.1 0.2 Miles

1

Saint Paul Housing & Redevelopment Authority Sale of Tax Forfeit Properties - 720 Jenks Avenue

SAINT PAUL



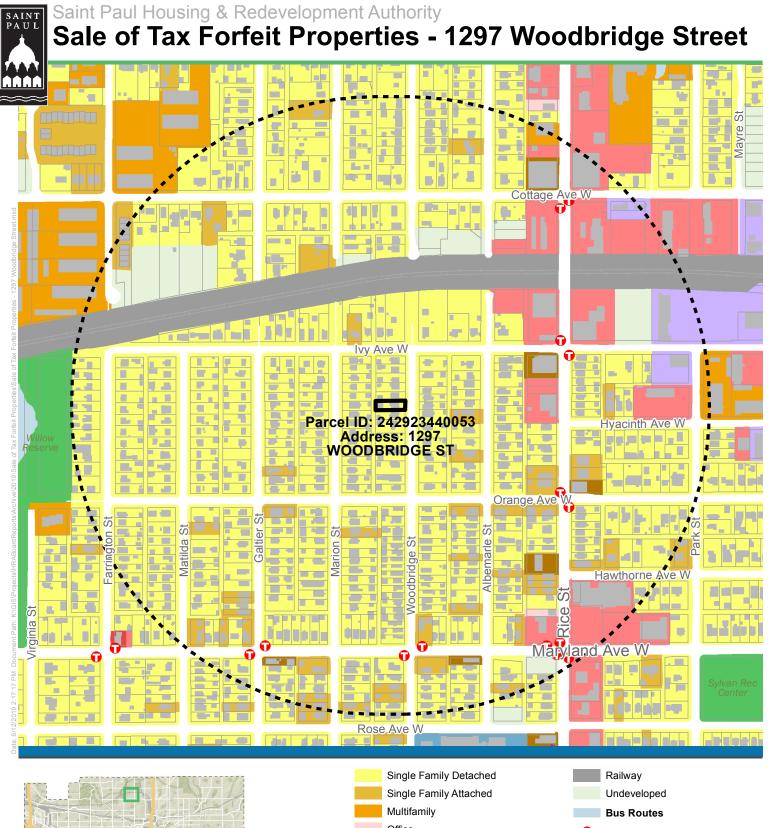
- Industrial and Utility Institutional
- Park, Recreational or Preserve

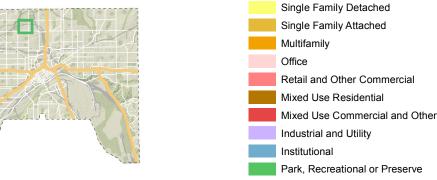
This document was prepared by the Saint Paul Planning and Economic Development Department and is intended to be used for reference and illustrative purposes only. This drawing is not a legally recorded plan, survey, official tax map or engineering schematic and is not intended to be used as such. Data sources: City of Saint Paul (Parks, Street Centerlines, Licrares, Rec Centers); Ramsev 0.05 0.1

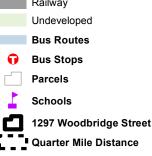
Quarter Mile Distance

0.2

Miles 🚺







0.2

Miles 🚺

0.05

0.1

is document was prepared by the Saint Paul Planning and Economic Development Department and is intended to be used for ference and illustrative purposes only. This drawing is not a legally recorded plan, survey, official tax map or engineering schema (is not intended to be used as such. Data sources: Citv of Saint Paul (Parks. Street Centerlines. Libraries. Rec Centers). Rams