Dear Mayor Carter, Council President Brendmoen, City Councilmembers, and Ms. Dadlez:

Please find attached images of several west Marshall Avenue historic structures located within the six-block stretch from Wilder to Wheeler streets. These blocks are covered by the 12-month interim ordinance, which was sponsored by former Councilmember Stark and passed unanimously by the City Council last October. The interim ordinance provided City staff breathing room to complete the West Marshall Avenue Zoning Study, uninterrupted by redevelopment pressures. And it protected the integrity of the West Marshall Avenue Zoning Study and the countless hours devoted by City experts, the Planning Commission, the Union Park District Council, and many others to this major effort.

The interim ordinance also provided City staff time to create a more precise zoning scheme to prevent the six-block stretch from Wilder to Wheeler from potentially turning into one long uninterrupted cavern lined with new five-story apartment buildings, which is actually permitted under the existing zoning code. (There is a sharp disconnect between the existing uniform high-density zoning code and the actual current land uses, some historic, over these six blocks; please see Map 2 in the City's attached existing land use maps).

Retaining the existing zoning code from Wilder to Wheeler would potentially sacrifice the heart of west Marshall Avenue's most diverse and historic neighborhoods, which provide a wide range of affordable housing options to many and are what attracts new residents (renters, homeowners, students, sober and transitional housing). We are not saying that all things old need to be frozen in time and recognize the City of Saint Paul is facing a significant affordable housing shortage. Balanced, higher density where it makes the most sense at Marshall intersections with better transit availability, and preservation of strong neighborhoods with ample housing for all current and new Marshall Avenue residents, renters and homeowners, are what we seek. Accordingly, between Wilder and Wheeler streets, the West Marshall Avenue Study's recommendations provide new higher-density Traditional Neighborhood mixed-use redevelopment opportunities at the traffic-controlled Prior and Fairview avenue intersections. And the Study recommends medium- and higher-density residential zoning immediately east of Wilder, at the Marshall/Moore intersection, east of Prior Avenue, on both sides of Dewey Street, and east of Fairview Avenue.

Thank you very much to City staff and the Planning Commission for their thoughtful review of west Marshall Avenue's land uses and zoning. Please vote in favor of the west Marshall Avenue rezoning ordinance.

Respectfully, Dean Nelson

Dean Nelson
Marshall Avenue Resident &
Co-chair, Union Park District Council Committee on Land Use and Economic
Development
2000 Marshall Avenue
St. Paul, MN 55104

# A Sampling of Marshall Avenue Structures Located Within the 2017 Interim Ordinance (Moratorium) Area (Between Wilder & Wheeler Streets)

1824 Marshall Avenue (at Fairview), built in 1916
Charles Thompson Memorial Hall (Social Club for the Deaf)

Designer: Dr. Olof Hanson

On the National Register of Historic Places

Courtesy McGhiever/Gallery ©

Original architectural rendering





1853 Marshall Avenue, built in 1896 for F. A. Bedell Owners: Dr. Christopher Scorzelli & Erin Heitkamp Architect: Louis F. Lockwood



**1840 Marshall Avenue,** built in 1902 for Dr. F. L. Beckley **Architect: Louis F. Lockwood** 



**1846 Marshall Avenue,** built in 1904 for C. W. Turner **Architect: J. Walter Stevens** 

Original Cost: \$8,000 (a substantial sum in 1904)

Circa 1910
Courtesy Minnesota Historical Society ©





1893 Marshall Avenue, built in 1891 for W. D. Madigan Owners: Brian & Lisa Zinnel

**Architect: Allen Stem** (designed Grand Central Station in Manhattan)



1894 & 1898 Marshall Avenue, both built in 1901 by Gust A. Anderson Owners: Simmons and Donato-Hashmi Families



1899 Marshall Avenue, built in 1897 for George C. Waller

**Owner: Transition Homes (Sober House)** 

**Architect:** Louis F. Lockwood



1910 Marshall Avenue, built in 1889 for P. L. Therien

**Owners: Dean & Laura Cummings** 

**Architects: Diedrik Omeyer & Martin Thori** 



1926 Marshall Avenue, built in 1901 for George Phipps

**Owners:** Tarrence Robertson-Bayless & Julia Bayless

**Architect:** Louis F. Lockwood



1969 Marshall Avenue, built in 1889 by current owner's family


Owner: Mary Anderson Architect: J. Walter Stevens



1980 Marshall Avenue, built in 1904 for George H. Lawes

**Owners:** John & Ellen Anderson-Manz

**Architect:** Louis F. Lockwood



## 1990 Marshall Avenue

2.5-story historic apartment building, built in 1924



1995 Marshall Avenue, built in 1910 for F. L. Hall Owners: Richard & Melissa Smyth



2000 Marshall Avenue, built in 1910 for Den E. & Cornelius A. Lane

Owner: Dean M. Nelson Architect: Mark Fitzpatrick



2006 Marshall Avenue, built in 1913 for George W. Oakes


**Owners: Stefan Plambeck & Sharon Arad** 

**Architect: Thomas G. Holyoke** (partner of Cass Gilbert, designed MN Capitol)



2005 Marshall Avenue, built in 1905 for J. P. Adamson

Owners: Dan & Anne Weston Architect: Louis F. Lockwood



2013 Marshall Avenue, built in 1902 for O. P. Shephardson Owner: Jay F. Riggs



1977 Marshall Avenue, built in 1906 for Albert A. Fry

# (Demolished in July 2018 for Marshall & Moore Apartments)

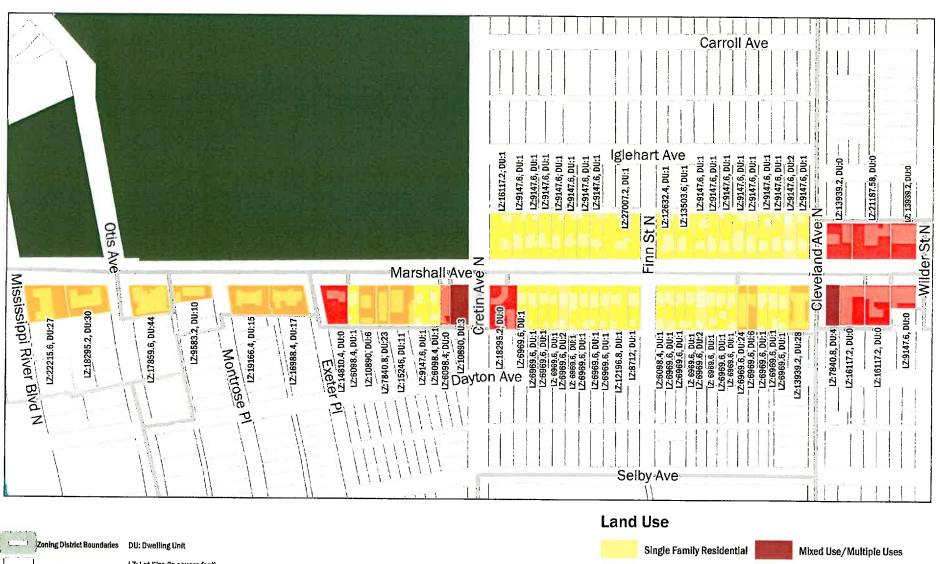
Architect: Charles W. Buechner (worked for Clarence H. Johnston; notable 1908 commissions include three used today on University Avenue: Specialty Building at Raymond, Carleton Place Lofts, and fire station at St. Albans Street)



1973 Marshall Avenue, built in 1906 for Harry Metcalfe

(Demolished in July 2018 for Marshall & Moore Apartments)









Marshall Avenue: River to Wilder - Existing Land Use Map 1

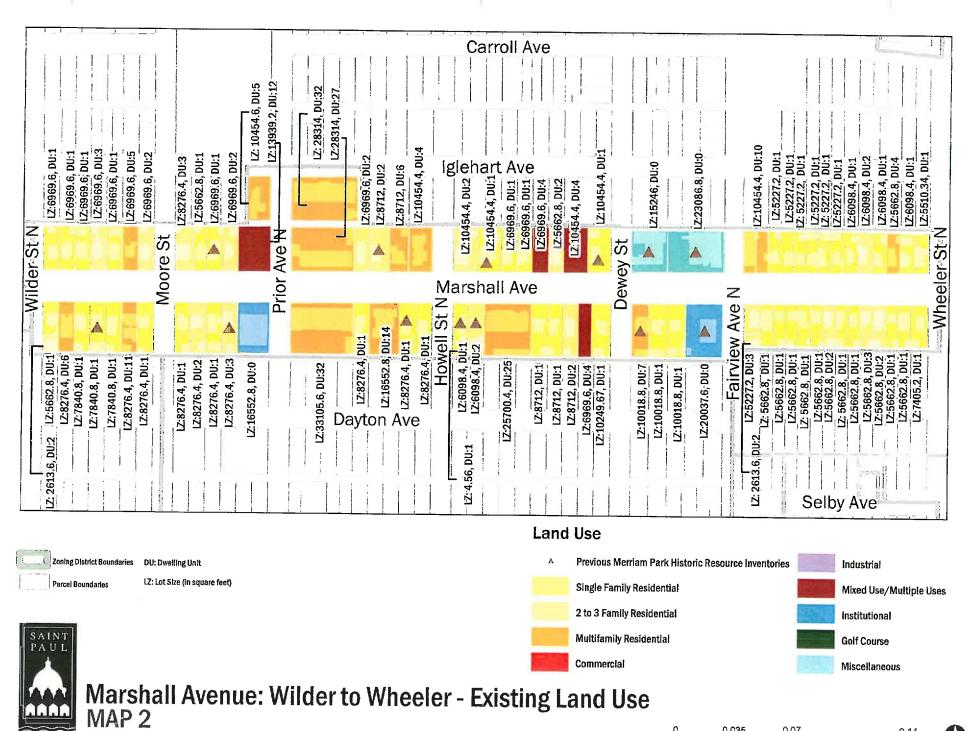


0.03

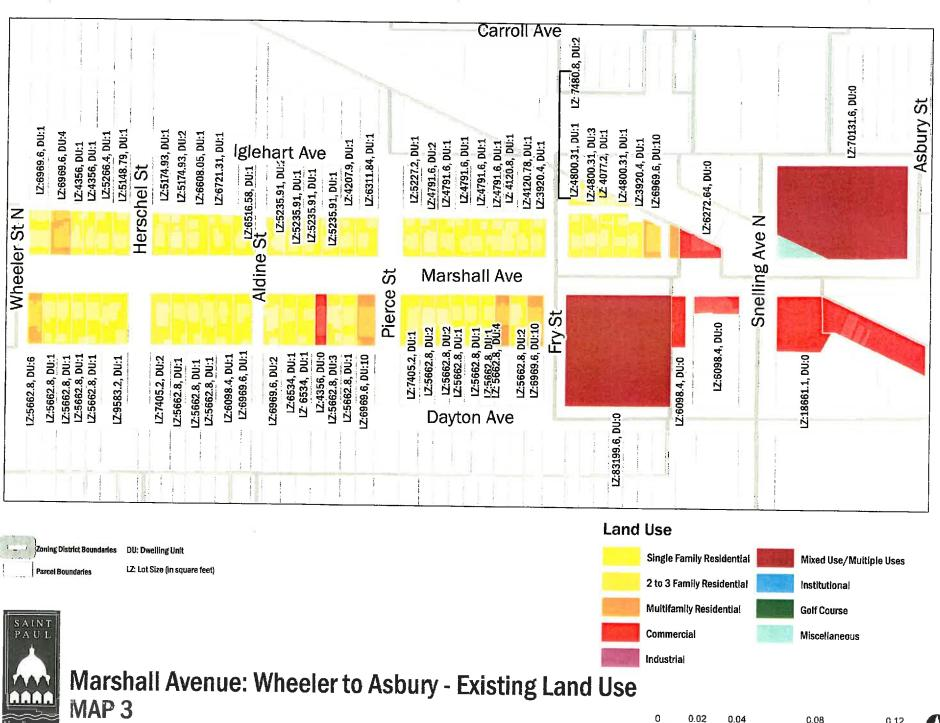
0.06

0.12





0



0.08

