PREPARED BY METRO DISTRICT MAINTENANCE

STATE OF MINNESOTA DEPARTMENT OF TRANSPORTATION ROUTINE MAINTENANCE AGREEMENT

Mn/DOT AGREEMENT NO. 1028227

AGREEMENT BETWEEN

THE STATE OFMINNESOTA, DEPARTMENT OF TRANSPORTATION

AND

THE CITY OF ST. PAUL

FOR

Routine maintenance of certain portions of trunk highways and bridges within and adjoining the corporate limits of the City of St. Paul upon the terms and conditions set forth in this Agreement. The provisions set forth in this agreement do not supersede or negate any provisions/requirements described in any project specific agreement.

TOTAL AGREEMENT AMOUNT \$1,942,538.00

AMOUNT TO BE ENCUMBERED (Fiscal Year 2018) \$971,269.00

AMOUNT TO BE ENCUMBERED (Fiscal Year 2019) \$971,269.00

> AMOUNT RECEIVABLE None

THIS AGREEMENT is by and between the State of Minnesota through its Commissioner of Transportation, hereinafter referred to as "State", and the City of St. Paul, acting through its City Council, hereinafter referred to as "City".

WHEREAS, State and City are empowered to enter into agreements pursuant to Minnesota Statutes Section 471.59; and

WHEREAS, pursuant to Minnesota Statutes, Section 161.38, the parties desire to enter into an agreement relating to the maintenance of trunk highways and bridges within the corporate limits of City upon the terms and conditions set forth in this Agreement; and

WHERAS, it is in the interest of both parties to work cooperatively in delivering these services.

NOW, THEREFORE, THE PARTIES AGREE AS FOLLOW:

I. DUTIES OF THE CITY

- A. City will provide for routine maintenance as defined in Section I, Paragraph F, on those portions of the Trunk Highway (T.H.) roadways and bridges within the corporate limits of City as indicated on the map titled Exhibit A, which is attached and incorporated into this Agreement, particularly as described as follows for which calculations can be found in Exhibit B and C:
 - T.H. 5: The following 5.37 miles of trunk highway designated in the Minnesota Department of Transportation (Mn/DOT) records as Control Section No. 6201; beginning at Wheeler Avenue and Fort Road, thence northeast on Fort Road to Wabasha Street, thence east on Seventh Street to Robert Street (T.H. 952A); and the following 0.76 miles of trunk highway designated in Mn/DOT records as Control Section No. 6228; beginning at Robert Street and Seventh Street; thence easterly on Seventh Street to Sibley Street, thence easterly on Seventh Street to Mounds Boulevard (T.H. 61); also the following 3.02 miles of trunk highway designated in Mn/DOT records as Control Section No. 6229; beginning at Seventh Street and Arcade Street (T.H. 61), thence easterly on Seventh Street to Minnehaha Avenue, thence easterly on Minnehaha Avenue to the east City limits.
 - T.H. 13: The following 0.39 miles of trunk highway designated in Mn/DOT records as Control Section No. 1902; beginning at the junction with Trunk Highway No. 149; thence westerly 0.39 mile on the south line of Ramsey County. Includes all portions of this highway located in the corporate limits of West St. Paul and Mendota Heights.
 - T.H. 51: The following 6.09 miles of trunk highway designated in Mn/DOT records as Control Section No. 6215; beginning at the north City limits (Hoyt Avenue) and Snelling Avenue, thence south on Snelling Avenue to Montreal Avenue, thence east on Montreal Avenue to Fort Road (T.H. 5). Includes the portions of this highway located in the corporate limits of Falcon Heights.
 - T.H. 61: The following 3.41 miles of trunk highway designated in Mn/DOT records as Control Section No. 6221; beginning at the junction of TH 94 and Mounds Boulevard, thence northwest on Mounds Boulevard to East Seventh Street, thence northeast on East Seventh Street to Arcade Street, thence north on Arcade Street to the north City Limits.
 - T.H. 149: The following 1.46 miles of trunk highway designated in Mn/DOT records as Control Section No. 6223; beginning at the south City limits (junction T.H. 13) and Smith Avenue, thence north and northwesterly on Smith Avenue to Fort Road (T.H. 5).
 - T.H. 156: The following 0.80 miles of trunk highway designated in Mn/DOT records as Control Section No. 6219; beginning at the south City limits and Concord Street, thence northwest on Concord Street to the west ramps of T.H. 52.
 - T.H. 3: The following 2.50 miles of trunk highway designated in Mn/DOT records as Control Section No. 6217; beginning at the south City limits and Robert Street, thence north and northwest on Robert Street to T.H. 94.
- B. The above gross roadway descriptions have a total of 112.17 Equivalent Lane Miles, 24.02 centerline miles, and 789,685 square yards of pavement area.
- C. Bridges that are concurrent with the above roadway descriptions have a total of 6.53 Equivalent Lane Miles or 413,868 square feet as measured from curb to curb.

- D. The Agreement covers the deck area of bridges totaling 1,211,105 SF for Category A Bridge Maintenance and 442,814 SF for Category B Bridge Maintenance.
- E. Equivalent Lane Miles are equal to the roadway width between the curbs, measured in feet, multiplied by the length of the roadway, measure in miles, divided by a standard lane width of twelve (12) feet.
- F. City will provide routine maintenance on the above described roadways and bridges in accordance with the standards and guidelines City uses to routinely maintain its highway system, with a goal of achieving a Level of Service Long Term Target as defined in Exhibit D, which is based on Mn/DOT Products and Services definitions, as follows:
 - 1. <u>CLEAR ROADWAYS:</u> Keep the roadways including bicycle lanes/bikeways, bridges, and pedestrian walkways reasonably free and clear of ice and snow and undertake proper and timely cleaning of ice and snow when necessary, and perform debris clearance to keep the same free and clear from obstructions and impediments that may interfere with the passage of vehicle, bicycle, and pedestrian traffic. Bridge ice and snow removal will cover the entire bridge width without pushing ice or snow onto any roadway, railroad, trail, path, or walkway located below the bridge. Perform sweeping on an agreed upon schedule; and
 - 2. <u>SMOOTH PAVEMENT:</u> Maintain the roadways including bicycle lanes/bikeways to keep in good repair. Maintenance will include necessary routine maintenance to preserve the roadways, drainage structures, and sidewalks which includes, but is not limited to, patching of the road surface and sidewalks, minor slope repairs, minor curb and gutter repairs, and drainage structure cleaning and repair which does not require excavation; all maintenance performed on drainage structures shall be coordinated with the State's MS4 Engineer and documented as shown on the sample map and sample form found in Exhibit G; and
 - 3. SAFETY FEATURES: Maintain the highway safety devices such as: signing for both vehicular and bicycle modes, fencing, guardrail and attenuators. City shall also maintain fence that is within 30 feet of the end of the bridges as referenced in Exhibit B. The State will furnish, for City installation, suitable route markers for the guidance of traffic on such trunk highways and attenuator/end treatment parts or replacement attenuators, and guardrail parts for City maintenance and installation as necessary. State and City will use the established Master Contract process to reimburse the City for installation of the attenuator/end treatments and guardrails; and
 - 4. **AVAILABLE BRIDGES:** Perform vactor/flushing activities and report all activities performed to the State per Legislative Bridge Reporting Requirements on the sample form found in Exhibit F (further defined as Category A and Category B) to preserve the bridges, in their present existing condition, including the following (see Exhibit B for bridge identification):
 - a) <u>Category A Maintenance</u>: Category A bridges are generally those bridges that are City roadway bridges over State trunk highways, bridges that are concurrent with the trunk highways listed in Section 1A of this agreement, and pedestrian bridges. Vactor/flushing activities includes the annual vactor/flushing of bridge decks, drains, and sidewalks one time per year; and
 - b) <u>Category B Maintenance</u>: Category B bridges are generally those bridges that are State trunk highway bridges over City streets. Vactor/flushing activities includes the proper and timely vactor/flushing of the bearing assemblies and slopes one time per year, repair of sidewalks, stairs and roadway below the Mn/DOT highway elevation and within Mn/DOT right-of-way; and
 - 5. <u>PERMITS:</u> Administer, issue, regulate, and inspect transportation permits, and permits to maintain existing utilities on the Trunk Highways described in Section I, Paragraph A. Transportation permits include, but are not limited to obstruction permits for sidewalks, travel lanes, parking lanes; parade permits; race permits; block events, as defined by City of St. Paul ordinance; street furniture including transit shelters, transit benches, litter, news corrals; oversized-overweight vehicles, etc. in accordance to Mn/DOT policy and regulations.

- 6. **ATTRACTIVE ROADSIDES:** Perform graffiti removal on Mn/DOT signs within the Trunk Highway right-of-way.
- 7. City will respond to and perform all Gopher State One Call locates on all Trunk Highway electrical systems, except fiber optics not owned by City for the trunk highways described in Section I, Paragraph A; and
- 8. The Level of Service Long Term Targets for the above mentioned responsibilities are further defined in Exhibit D which was the result of a 2007 joint effort between the City of Minneapolis, City of St. Paul, and Mn/DOT to clearly define the responsibilities in this agreement.
- G. The City will include cleaning of the inside surface and support structure of the Plexiglas enclosures over the walkways on the Cedar Street bridge crossing over TH 94 as part of their routine maintenance responsibilities included in this Agreement. City is not responsible for cleaning the outside surfaces of these Plexiglas enclosures.
- H. City will furnish all labor, equipment, materials, supplies, tools, and other items necessary for the performance of the services to be provided for by City under this Agreement.
- I. City will collect and report available, complete, and verifiable cost data for labor, equipment, and materials to support the consideration and payment in Section V of this agreement.
- J. All materials used by City in the performance of the work under this Agreement must conform to the requirements of the current edition of the Minnesota Department of Transportation Standard Specifications for Construction and to any subsequent amendments thereto.
- K. If there is a change in the routing of a Trunk Highway, a substitution of a new route for a Trunk Highway, or a variation from the present Trunk Highway location by the State, City will maintain the new Trunk Highway in accordance with this Agreement during such period of substitution and will be paid the amount to which it is entitled under this Agreement. If State relocates any portion of the above described Trunk Highways and the present roadway reverts to City, the City will maintain the reverted portion at it sole cost and expense.

II. DUTIES OF THE STATE

- A. State is responsible for any extraordinary maintenance, betterment, construction, or reconstruction on the Trunk Highways and bridges described in Section I, Paragraph A. If State desires City to perform any such work, the parties must enter into a separate agreement or Master Contract Work Order therefore. Extraordinary maintenance, betterment, construction, or reconstruction includes, but is not limited to, seal coat, overlay of the roadway surface, mill and overlay of the roadway surface, replacement and repair of guardrail and attenuators, replacement and repair of drainage structures and culverts which require excavation, major washout repairs and lifecycle replacement of state owned signs for retro-reflectivity.
- B. State will retain its authority to administer, issue, and regulate access permits, sign advertising permits, drainage permits, and permits to install new utilities on the Trunk Highways described in Section I, Paragraph A.
- C. For the State owned bridges referenced in Exhibit B, the State shall be responsible for all bridge safety inspections and associated reporting into the Pontis Bridge Inspection System, thus the City will not be responsible for the structural integrity of these bridges, routine maintenance with the exception of yearly flushing and duties addressed as City responsibilities in other sections of this agreement (i.e. Snow and Ice and Sweeping).
- D. Maintain the pavement markings on trunk highways.

E. Attractive Roadsides: Perform routine maintenance of vegetation and landscaping, including necessary and regular mowing, tree trimming, diseased tree removal, and litter or debris collection and disposal within the Trunk Highway right-of-way per current state policy.

III. SEMI-ANNUAL INSPECTION

Authorized representatives of State and City will individually inspect roadways and bridges included in this agreement and meet on a semi-annual basis to review the adequacy of the maintenance work being performed, and to determine if any extraordinary maintenance, betterments, construction, or reconstruction is required.

IV. LANE CLOSURES AND TRAFFIC CONTROL

- A. The City may partially block the trunk highways and bridges for a period of time necessary for the performance of the services covered under this Agreement. In cases of emergency, such trunk highways and bridges may be wholly blocked and the passage of traffic thereon prevented by the City. At no time, however, will the City continue to obstruct the free passage of traffic on the trunk highways or bridges for a longer period of time than is required for performing the necessary work thereon. In the event of the total blocking or closing of any such trunk highway or bridge, City must provide a suitable detour during such time, with the assistance of State, as needed.
- B. City may close to travel the trunk highways and bridges at such time as it is necessary for the emergency repair of water or gas mains, electric or telephone cables, or sewers. However, City will not cause any portions of said trunk highways and bridges to be closed to traffic for any reasons other than those above set forth, and in no event for a time longer than reasonably necessary to complete authorized work.
- C. All partial and total closures of the trunk highways and bridges covered under this Agreement must be in conformance with the current Minnesota Manual on Uniform Traffic Control Devices, and City must provide at least a 24 hour notice of these closures to the Mn/DOT Dispatch Center at 651-234-7100.

V. CONSIDERATION AND TERMS OF PAYMENT

- A. State will pay to the City, after execution of the agreement and according to the following:
 - 1. State method of reimbursement to the City shall be based on the previous 3-year average costs as determined by the City's existing accounting methods for the work outlined in this agreement, not to exceed \$971,269.00 for each calendar year, unless this agreement is amended.
 - 2. The State's allocation of the City's cost for maintenance shall be based upon the State's percentages as shown in Exhibit H.
 - 3. The City and State have agreed to continue to engage in ongoing discussions regarding services, resources, and cost reporting format, within the structure of Exhibit D Products and Services Long Term Target, which is attached and incorporated into this agreement. It is understood that the amount of payment does not match the City Level of Service Long Term Target outlined in Exhibit D. State and City recognize this and will continue to work toward a system where the amount of the payment fully funds the jointly agreed upon Level of Service.
 - 4. In the event there is a change as described in Section I, Paragraph K, in the roadways or bridges to be maintained by City, or this Agreement is cancelled prior to June 30, 2019, the payment due to City will be prorated for the full months and fractional months, if any, that the terms of this agreement are in effect.

5. During the term of this agreement, four lump sum payments will be made for Fiscal Year 2018 and quarterly payments for Fiscal Year 2019 will be made to City in the amounts listed below.

Fiscal Year 2018		Fiscal Year 2019	
October 1, 2017	\$ 242,817.25	October 1, 2018	\$ 242,817.25
January 1, 2018	\$ 242,817.25	January 1, 2019	\$ 242,817.25
April 1, 2018	\$ 242,817.25	April 1, 2019	\$ 242,817.25
June 30, 2018	\$ 242,817.25	June 30, 2019	\$ 242,817.25

State's maximum obligation during the first year of the Agreement is \$971,269.00 and its maximum obligation during the second year of this Agreement is \$971,269.00. State's total obligation under this Agreement is \$1,942,538.00. Refer to Exhibit E as a reference to the work items and payments for the work items included herein.

6. If City fails to perform any of the work according to the terms of this Agreement, State may perform such work and may offset any payment due to the City under this agreement by the amount of the labor, overhead, and material costs incurred by the State in performing such work. Performance of such work by the State will not be construed as a waiver of the City's obligation to subsequently perform such work, and the City will be entitled to compensation, pursuant to this agreement, for subsequent work, which is satisfactorily performed by the City. This paragraph will not be construed to relinquish any rights of action, which may accrue on behalf of State as against City for any breach of contract.

VI. <u>TERM OF AGREEMENT</u>

- A. Effective Date: July 1, 2017
 - No reimbursements will be made until or upon the date that the final required signature is obtained by the State, pursuant to Minnesota Statutes Section 16C.05, subdivision 2.
- B. Expiration date: June 30, 2019, or until all obligations have been satisfactorily fulfilled, whichever occurs first.

VII. CANCELLATION

- A. This Agreement may be canceled by either party with sixty (60) days prior written notice to the other party. In the event of such a cancellation, City will be entitled to a prorated payment for the months and fractional months, if any, that this Agreement was in effect.
- B. The State may immediately terminate this contract if it does not obtain funding from the Minnesota Legislature, or other funding source; or if funding cannot be continued at a level sufficient to allow for the payment of the services covered here. Termination must be by written or fax notice to the City. The State is not obligated to pay for any services that are provided after notice and effective date of termination, however, the City will be entitled to payment, determined on a pro rata basis, for services satisfactorily performed to the extent that funds are available. The State must provide the City notice of the lack of funding within a reasonable time of the State's receiving that notice.

VIII. AUTHORIZED REPRESENTATIVE

- A. State's Authorized Representative for the purposes of the administration of this Agreement is Chris Kufner, Assistant District Engineer Maintenance, Minnesota Department of Transportation, Metro District, 1500 West County Road B2, Roseville, MN 55113, (651) 234-7901, or his designee or successor.
- B. City's Authorized Representative for the purposes of the administration of this Agreement is Kathy Lantry, Director of Public Works, City of St. Paul, 1500 City Hall Annex, 25 West Fourth Street, St. Paul,

Minnesota 55102-1660, (651) 266-6100, or her successor.

C. State's Authorized Representative will have final authority for acceptance of City's services. If such services are accepted as satisfactory, State's Authorized Representative will so certify on each invoice submitted pursuant to Section VI, Paragraph A, and will authorize payment.

X. ASSIGNMENT

- A. Neither party will assign or transfer any rights or obligations under this Agreement, in whole or in part, without prior written consent of the other.
- B. All contracts and agreements made by either party with third parties for the performance of any work to be done under this Agreement must be made in accordance with the terms of this Agreement and State of Minnesota law.
- C. This Agreement will not be construed as a relinquishment by State of any powers or control it may have over the trunk highways and bridges covered under this Agreement.

XI. MERGER/AMENDMENTS

This Agreement contains all negotiations and agreements between the State and City. No other understanding regarding this Agreement, whether written or oral, may be used to bind either party. Any amendments to this Agreement must be in writing, and must be executed by the same parties who executed the original Agreement, or their successors in office.

XII. LIABILITY

- A. The employees and agents of the City will not be deemed to be employees of the State for any reason.
- B. Each party will be solely responsible for its own acts and omissions, the acts and omissions of its employees, and results thereof to the extent authorized by law. The parties will not be responsible for the acts of any others and the results thereof. Liability of State will be governed by the provisions of the Minnesota Tort Claims Act, Minnesota Statutes Section 3.736, and the liability of City will be governed by Minnesota Statutes Chapter 466. This clause will not be construed to bar any legal remedies each party may have for the other party's failure to fulfill its obligations pursuant to this Agreement.
- C. Each party to this Agreement will defend at it sole cost and expense any action of proceeding commenced for the purpose of asserting any claim of whatsoever character arising in connection with or by virtue of performance of its own work as provided herein.

XIII. WORKERS' COMPENSATION

Each party will be solely responsible for its own employees for any workers compensation claims.

XIV. <u>CIVIL RIGHTS</u>

The City must comply with the provisions of Minnesota Statutes Section 181.59, and any applicable local ordinance relating to civil rights and discrimination.

XV. STATE AUDITS

The books, records, documents, and accounting procedures and practices of City, relevant to this Agreement, may be subject to examination by the Mn/DOT auditor, and the Legislative Auditor, or the State Auditor, as appropriate, for no less than six years following the expiration of this Agreement.

XVI. <u>DATA PRACTICES</u>

The State and the City must comply with the Minnesota Government Data Practices Act, Minnesota Statutes Chapter 13, as it applies to any information provided to or by a party to this agreement.

XVII. EXHIBITS INCORPORATED

All exhibits attached to this Agreement are deemed incorporated into this Agreement.

[The remainder of this page has been intentionally left blank]

STATE ENCUMBRANCE VERIFICATION
Individual certifies that funds have been encumbered as required by Minnesota Statutes 16A.15 and 16C.05.

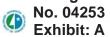
Ву	DEPARTMENT OF TRANSPORTATION
Date	Recommended for approval:
Swift Encumbrance No	By Metro District Assistant District Engineer – Maintenance
CITY OF ST. PAUL By Mayor	Approved: By Metro District Engineer
Mayor Date	
By Title: Public Works Director	Date
Date	COMMISSIONER OF ADMINISTRATION As delegated to Materials Management Division
By Title <u>Director of Financial Services</u> Date	Date
Approved as to form and execution:	
By Assistant City Attorney Date	

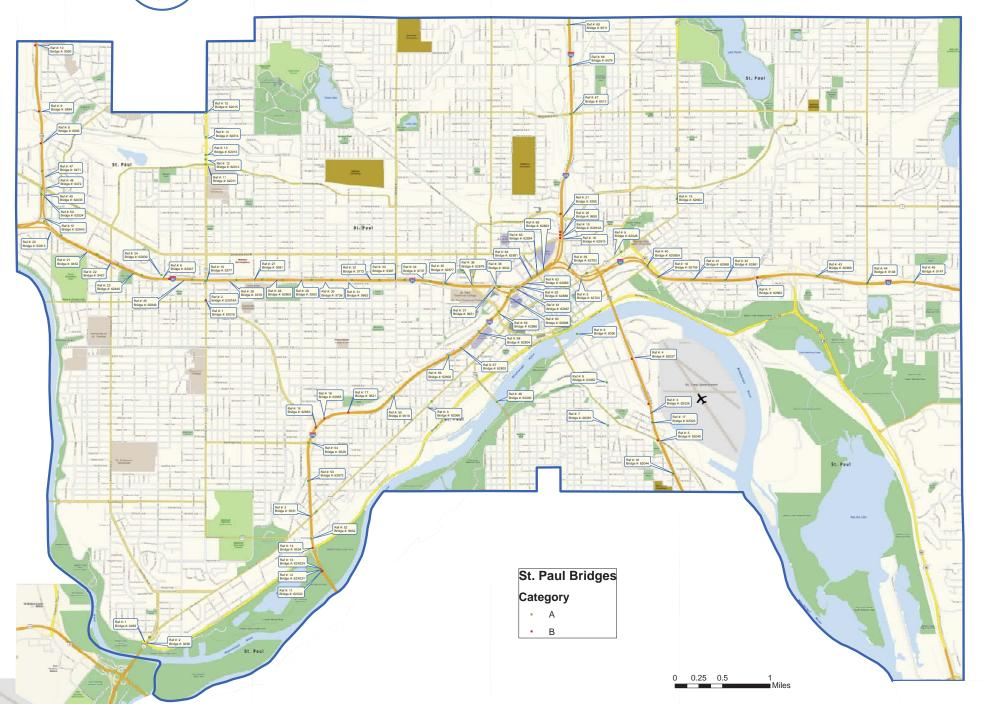
June 2017 9



Municipality of Saint Paul

Mn/DOT Agreement





AllBridgesMaintNov2009.xls

						Ordinary	Maint					LF Metal	
Route	Br No	Description	Route Type Owner	Deck Area	Road Area	Maint	Level	Inspect	Paint	Galv	Alum	Railing	LF Fence
5	9489	Mississippi River Blvd (SB) over Hwy 5	MUNICIPAL STATE-AID STATE HWY	6,296	4,101	StPaul PW	Over	State	352			P352	0
5	9490	Mississippi River Blvd (NB) over Hwy 5	MUNICIPAL STATE-AID STATE HWY	7,452	6,555	StPaul PW	Over	State	345			P345	0
5	9531	W 7th St over Interstate 35E	MINN TRUNK HWY STATE HWY	16,732	13,961	StPaul PW	Over	State				0	451
5	62028	E 7th over BNSF RR	MINN TRUNK HWY STATE HWY	29,619	24,273	StPaul PW	Over	State				0	867
5	62066	W 7th St (Hwy 5) over CP Railway	MINN TRUNK HWY STATE HWY	18,902	14,897	StPaul PW	Over	State		613		G613	0
5	62703	E 7th St over Interstate 94	MINN TRUNK HWY STATE HWY	24,010	20,290	StPaul PW	Over	State	762			P762	0
13	9036	Robert St over Mississippi River and 2nd St	USTRUNKHWY STATEHWY	114,884	80,019	StPaul PW	Over	State	278			P278*	0
13	62050	Robert St over Union Pacific RR	U S TRUNK HWY STATE HWY	19,597	16,813	StPaul PW	Over	State				0	923
13	90381	George St over Robert St	MUNICIPAL STATE-AID STATE HWY	2,610	1,916	StPaul PW	Over	State	82			P82**	82
51	9377	Snelling Ave over Interstate 94	MINN TRUNK HWY STATE HWY	28,220	22,615	StPaul PW	Over	State			426	A426	546
51	62011	Snelling Ave over Pierce Butler Rd	MINN TRUNK HWY STATE HWY	11,364	9,548	StPaul PW	Over	State		244		G244	0
51	62012	Snelling Ave over BNSF RR (GN)	MINN TRUNK HWY STATE HWY	21,412	17,997	StPaul PW	Over	State		460		G460	0
51	62013	Snelling Ave over Energy Park Dr	MINN TRUNK HWY STATE HWY	14,014	11,776	StPaul PW	Over	State		300		G300	0
51	62014	Snelling Ave over BNSF RR (NP) at Jessimine	MINN TRUNK HWY STATE HWY	18,865	15,855	StPaul PW	Over	State		406		G406	0
51	62015	Snelling Ave over Como Ave	MINN TRUNK HWY STATE HWY	11,433	10,441	StPaul PW	Over	State		332		G332	0
52	62023	Winifred St (Ped Br) over Lafayette Hwy 52	USTRUNKHWY STATEHWY	3,307	2,788	StPaul PW	Over	State				0	562
52	62044	Belvidere over Hwy 52 (Lafayette Rd)	MUNICIPAL STATE-AID STATE HWY	9,120	6,039	StPaul PW	Over	State				0	520
61	62062	Arcade St over Union Pacific RR and Phalen Blvd	USTRUNKHWY STATEHWY	37,762	28,912	StPaul PW	Over	State	1037			P1037	0
61	62706	Mounds Blvd over Interstate 94	USTRUNKHWY STATEHWY	17,289	15,565	StPaul PW	Over	State	506			P506	0
94	9147	Ruth St over Interstate 94	MUNICIPAL STATE-AID STATE HWY	10,412	8,116	StPaul PW	Over	State		312		G312	432
94	9148	White Bear Ave over Interstate 94	COUNTY STATE-AID STATE HWY	10,439	8,138	StPaul PW	Over	State		312		G312	432
94	9379	Pascal over Interstate 94 and Ramp	MUNICIPAL STATE-AID STATE HWY	14,779	11,550	StPaul PW	Over	State	542			P542	662
94	9381	Hamline Ave over Interstate 94	MUNICIPAL STATE-AID STATE HWY	13,741	11,108	StPaul PW	Over	State	426			P426	546
94	9382	Griggs St. (Ped Br) over Interstate 94	INTERSTATE HWY STATE HWY	2,810	,	StPaul PW		State				0	705
94	9383	Lexington Pkwy over Interstate 94	COUNTY STATE-AID STATE HWY	28,312	22,680	StPaul PW	Over	State				0	548
94	9387	Dale St over Interstate 94	COUNTY STATE-AID STATE HWY	13,754	11,119	StPaul PW	Over	State				0	546
94	9452	Cretin Ave over Interstate 94	MUNICIPAL STATE-AID STATE HWY	23,005	19,493	StPaul PW	Over	State		508		G508	628
94	9457	Cleveland Ave over Interstate 94	MUNICIPAL STATE-AID STATE HWY	14,497	,	StPaul PW		State	514			P514	634
94	9631	John Ireland Blvd SB over Interstate 94	MUNICIPAL STATE-AID STATE HWY	13,563	,	StPaul PW		State	301			P301**	30
94	9632	John Ireland Blvd NB over Interstate 94	MUNICIPAL STATE-AID STATE HWY	13,563	-	StPaul PW		State	301			P301**	30
94	9663	Victoria Ave over Interstate 94	MUNICIPAL STATE-AID STATE HWY	12,003	9,386	StPaul PW	Over	State	426			P426	546
94	9736	Chatsworth St (Ped Br) over Interstate 94	INTERSTATE HWY STATE HWY	2,496	,	StPaul PW		State				0	652
94	9737	Mackubin St (Ped Br) over Interstate 94	INTERSTATE HWY STATE HWY	3,217	,	StPaul PW		State				0	812
94	9773	Grotto St (Ped Br) over Interstate 94	INTERSTATE HWY STATE HWY	2,613	,	StPaul PW		State				0	750
94	62080A	Kellogg over Interstate 94, Comm St, Union Pacific RR, BNSF RR	MUNICIPAL STATE-AID CITY HWY	14,172	13,533	StPaul PW	Over	State		202		G202	60
94	62702	E. 9th St over Interstate 94	MUNICIPAL STATE-AID STATE HWY	17,271	,	StPaul PW		State	584			P584	120
94	62813	Pelham Blvd over Interstate 94 and CP Railway	MUNICIPAL STATE-AID STATE HWY	22,825	,	StPaul PW		State		864		G864	120
94	62839	St Anthony Ave over Fairview Ave	INTERSTATE HWY STATE HWY	8,047	,	StPaul PW	Over	State		414		G414	120
94	62845	Prior Ave over Interstate 94	MUNICIPAL STATE-AID STATE HWY	16,506	12,260	StPaul PW	Over	State		470		G470	590
94	62849	Aldine St (Ped Br) over Interstate 94	INTERSTATE HWY STATE HWY	2,041	` '	StPaul PW		State				0	670
94	62861	Earl St over Interstate 94	MUNICIPAL STATE-AID STATE HWY	18,144	,	StPaul PW		State				0	548
94	62868	Maple (Ped Br) over Interstate 94	INTERSTATE HWY STATE HWY	5,280		StPaul PW		State				0	1170
94	62869	Hazelwood (Ped Br) over Interstate 94	INTERSTATE HWY STATE HWY	2,463	,	StPaul PW	Over	State				0	758
94	62877	Western Ave over Interstate 94	MUNICIPAL STATE-AID STATE HWY	17,629	12,981	StPaul PW	Over	State	498			P498	120

AllBridgesMaintNov2009.xls

						Ordinary	Maint					LF Metal	
Route	Br No	Description	Route Type Owner	Deck Area	Road Area	Maint	Level	Inspect	Paint	Galv	Alum		LF Fence
94	62878	Marion St over Interstate 94	COUNTY STATE-AID STATE HWY	33,115	28,395	StPaul PW	Over	State	692			P692	90
149	62090	Smith Ave (High Br) over Mississippi River	MINN TRUNK HWY STATE HWY	150,395	110,793	StPaul PW	Over	State	5515			P5515	0
280	9471	Territorial Rd over Hwy 280	MUNICIPAL STATE-AID STATE HWY	15,849	12,206	StPaul PW	Over	State		565		G565	120
280	9472	University Ave over Hwy 280	COUNTY STATE-AID STATE HWY	22,908	18,428	StPaul PW	Over	State			364	A364	120
280	62033	Franklin Ave over Hwy 280 SB	MUNICIPAL STATE-AID STATE HWY	4,654	3,649	StPaul PW	Over	State		237		G237	60
280	62034	Franklin Ave over Hwy 280 NB	MUNICIPAL STATE-AID STATE HWY	4,628	3,627	StPaul PW	Over	State		237		G237	60
280	62843	Wabash Ave over Hwy 280	MUNICIPAL STATE-AID STATE HWY	14,228	11,001	StPaul PW	Over	State		764		G764	60
35E	6511	Wheelock over Interstate 35E	CITY STREET STATE HWY	7,842	5,565	StPaul PW	Over	State			370	A370	90
35E	6513	Maryland Ave over Interstate 35E	COUNTY STATE-AID STATE HWY	19,930	16,297	StPaul PW	Over	State		392		G392	487
35E	6579	Arlington Ave over Interstate 35E	MUNICIPAL STATE-AID STATE HWY	7,842	5,565	StPaul PW	Over	State			370	A370	490
35E	9519	St Clair Ave over Interstate 35E	MUNICIPAL STATE-AID STATE HWY	15,888	13,240	StPaul PW	Over	State		600		G600	90
35E	9528	Randolph Ave over Interstate 35E	COUNTY STATE-AID STATE HWY	16,285	12,239	StPaul PW	Over	State		470		G470	120
35E	9832	Montreal Ave over Interstate 35E	CITY STREET STATE HWY	5,876	4,801	StPaul PW	Over	State		342		G342	462
35E	62802	Grand over Interstate 35E	CITY STREET STATE HWY	10,870	9,461	StPaul PW	Over	State				0	30
35E	62803	Ramsey over Interstate 35E	MUNICIPAL STATE-AID STATE HWY	22,137	13,659	StPaul PW	Over	State	524			P524	0
35E	62804	Walnut Ped Br. over Interstate 35E	INTERSTATE HWY STATE HWY	3,397	2,982	StPaul PW	Over	State	298			P298	0
35E	62872	Bayard (Ped Br) over Interstate 35E	INTERSTATE HWY STATE HWY	3,562	3,003	StPaul PW	Over	State	752			P752	0
35E	62886	Kellogg over Interstate 35E	MUNICIPAL STATE-AID STATE HWY	19,341	12,314	StPaul PW	Over	State	362			P362	0
35E	62888	Wabasha St over Intestate 94 and Interstate 35E	MUNICIPAL STATE-AID STATE HWY	14,102	6,889	StPaul PW	Over	State	530			P530	0
35E	62889	Cedar St over Intestate 94 and Interstate 35E	MUNICIPAL STATE-AID STATE HWY	26,312	12,594	StPaul PW	Over	State			426	A426***	0
35E	62891	Minnesota St over Interstate 94 and Interstate 35E	CITY STREET STATE HWY	11,678	6,523	StPaul PW	Over	State	406			P406	0
35E	62893	Jackson St over Intestate 94 and Interstate 35E	MUNICIPAL STATE-AID STATE HWY	24,916	18,815	StPaul PW	Over	State	482			P482	0
35E	62894	Robert St over Intestate 94 and Interstate 35E	U S TRUNK HWY STATE HWY	14,411	9,720	StPaul PW	Over	State	520			P520	0
35E	62897	St Peter St over Intestate 94 and Interstate 35E	MUNICIPAL STATE-AID STATE HWY	23,706	14,994	StPaul PW	Over	State	977			P977	0
35E	62898	W 10th St over Interstate 35E	CITY STREET STATE HWY	14,935	9,322	StPaul PW	Over	State	1404			P1404	0
									Paint	Galv	Alum	Metal Rail	Fencing
		STATE BRIDGES - OVERPASS MAINTENANCE "A" Category		1,225,277			6	8	19416	9044	1956	30416	18459
51	62016	CP Railway over Snelling Ave and Marshall Ave	MINN TRUNK HWY STATE HWY	9,099	(11)	StPaul PW	Under	State				0	0
51		NRG Steam Line over Snelling Ave and Marshall Ave		4,718	` '	StPaul PW	PART	State				0	0
52	62026	Hwy 52 (Lafayette Rd) over Eaton St	U S TRUNK HWY STATE HWY	59,017	54.089	StPaul PW	PART	State				0	0
52	62027	Hwy 52 (Lafayette Rd) over Plato	U S TRUNK HWY STATE HWY	13,895	-	StPaul PW	PART	State				0	0
52	62045	Hwy 52 (Lafayette Rd) over Concord	U S TRUNK HWY STATE HWY	27,267	•	StPaul PW	PART	State				0	0
94	62847	Interstate 94 over Fairview Ave	INTERSTATE HWY STATE HWY	19,840	-	StPaul PW		State				0	0
94	62862	Interstate 94 over Johnson Pkwy	INTERSTATE HWY STATE HWY	14,833	•	StPaul PW	PART	State				0	0
280	6805	Hwy 280 over Robbins St	MINN TRUNK HWY STATE HWY	103,488	-	StPaul PW	PART	State				0	0
280	6894	Hwy 280 over BNSF RR & Energy Pk Dr	MINN TRUNK HWY STATE HWY	39,821	•	StPaul PW	PART	State				0	0
280	9050	Hwy 280 over Como Ave	MINN TRUNK HWY STATE HWY	12,803	-	StPaul PW		State				0	0
35E	9265	Interstate 35E over Arch-Penn	INTERSTATE HWY STATE HWY	19,166	-	StPaul PW		State				0	0
35E	9521	Interstate 35E over Victoria St	INTERSTATE HWY STATE HWY	14,612	-	StPaul PW	PART	State				0	0
35E	9534	Interstate 35E over Shepard Road	INTERSTATE HWY STATE HWY	8,006	•	StPaul PW	PART	State				0	0
35E	9655	Interstate 35E SB over University Ave	INTERSTATE HWY STATE HWY	17,916	-	StPaul PW	PART	State				0	0
35E	62810	Interstate 35E (ramp) NB over University Ave	INTERSTATE HWY STATE HWY	11,170	9,623	StPaul PW	PART	State				0	0
		· · · · · · · · · · · · · · · · · · ·											

EXHIBIT B - PAGE 3/3

AllBridgesMaintNov2009.xls

							Ordinary	Maint					LF Metal	
Route	Br No	Description	Route Type	Owner	Deck Area	Road Area	Maint	Level	Inspect	Paint	Galv	Alum	Railing	LF Fence
35E	62863	Interstate 35E SB (Ramp to Randolph Ave) over Ayd Mill Rd	INTERSTATE HWY	STATE HWY	8,254	7,100	StPaul PW	PART	State				0	0
35E	62865	Interstate 35E over Jefferson Ave	INTERSTATE HWY	STATE HWY	48,012	44,670	StPaul PW	PART	State				0	0
35E	62810A	Interstate 35E NB over University Ave	INTERSTATE HWY	STATE HWY	7,767	6,125	StPaul PW	PART	State				0	0
35E	62X02	Ped Trail under TH 35E 0.5 mi S TH5	INTERSTATE HWY	STATE HWY	1,800	(11)	StPaul Park	s PART	State				0	0
35E	62X02X	Ped Trail under TH 35E NB off Ramp 0.5 mi S of TH5	INTERSTATE HWY	STATE HWY	700	(11)	StPaul Park	s PART	State				0	0
35E	62X02Y	Ped Trail under TH 35E SB on Ramp 0.5 mi S TH5	INTERSTATE HWY	STATE HWY	630	(11)	StPaul Park	s PART	State				0	0
										Paint	Galv	Alum	Metal Rail	Fencing
		STATE BRIDGES - UNDERPASS MAINTENANCE "B" Category			442,814			2	1	0	0	0	0	0

EXHIBIT C: EQUIVALENT LANE MILE CALCULATIONS FOR CITY OF ST. PAUL

ROUTINE MAINTENANCE AGREEMENT

5/16/2008

								Net ELM	37.95		
									Equivalent		
13			Beg RP	End RP	Length	W	ELM Factor	dir	Lane Miles	Lanes	Lane Miles
	Cherokee Hts Blvd	Smith (TH 149)	111.268	111.664	0.396	40	12	1	1.32	2	0.792
					0.396			ELM	1.32		
			1		0.396			ELIVI	1.32		
	T		T	1			1	T	Equivalent		T
- 4							ELM		Lane		Lane
51			Beg RP	End RP	Length	W	Factor	dir	Miles	Lanes	Miles
	TH 5	Edgecumbe	0 274	0.371	0.371	50	12	1	1.55	4	1.484
	Edgecumbe Snelling/Montreal	Snelling/Montreal Hoyt Avenue	0.371 0.872	0.872 6.093	0.501 5.221	64 72	12 12	1	2.67 31.33	4	2.004 20.884
	Cricining Mornarda	rioyerwondo	0.0.2	0.000	6.093			Gross ELM	35.54		20.00
		-						Bridge ELM	_		
					ļ			Net ELM	34.15		
									Equivalent		l .
61			Beg RP	End RP	Length	W	ELM Factor	dir	Lane Miles	Lanes	Lane Miles
- 0 1	94/Mounds Blvd	TH 5/Mounds Blvd	136.508	137.247	0.739	68	12	1	4.19	4	2.956
	TH 5/Mounds Blvd	7th/Arcade St	137.247	137.837	0.59	58	12	1	2.85	4	2.36
	7th/Arcade	Sims Ave	137.837	138.354	0.517	54	12	1	2.33	4	2.068
	Sims Ave Wheelock Pkwy	Wheelock Pkwy Larpenteur Ave	138.354 139.414	139.414 139.914	1.06 0.5	42 68	12 12	1	3.71 2.83	4	4.24
	WHEELOCK I KWY	Larpenteur Ave	100.414	100.014	3.406	00		Gross ELM	15.91		
	•	•						Bridge ELM	0.70		
								Net ELM	15.21		
									Equivalent		
149			Pog DD	End RP	Longth	W	ELM Factor	dir	Lane Miles	Lanes	Lane Miles
170	TH 13	George St	Beg RP 8.459	9.095	Length 0.636	42	12	1	2.23	2	1.272
	George St	S end of High Bridge	9.098	9.189	0.091	50	12	1	0.38	2	0.182
	S end of High Bridge	N end of High Bridge	9.189	9.713	0.524	40	12	1	1.75	2	1.048
	N end of High Bridge	TH 5	9.713	9.924	0.211 1.462	44	12	1 ROSS ELM	0.77 5.13	2	0.422
	l .		1		1.402			RIDGE ELM	1.75		
								NET ELM			
	T		1		1			I	Equivalent		I
450							ELM		Lane		Lane
156	A P .	0	Beg RP	End RP	Length	W	Factor	dir	Miles	Lanes	Miles
	Annapolis Concord St	Concord St Kansas	3.403 3.783	3.783 3.987	0.38 0.204	40 58	12 12	1	1.27 0.99	2	0.76 0.408
	Kansas	TH 52	3.783	4.201	0.214	70	12	1	1.25	4	0.408
					0.798			ELM	3.50		
	1		ı		1			l	Equivalent		I
	1						ELM		Lane		Lane
0501		1	Beg RP	End RP	Length	W	Factor	dir	Miles	Lanes	Miles
952A	` '	TI L 055 /0.4	-			56	12	1 1	11.67	4	10
952A	(TH 3) Robert St Annapolis	TH 35E/94	0	2.5	2.5	00		Gross El M	_		10
952A	` '	TH 35E/94	0	2.5	2.5			Gross ELM Bridge ELM	11.67	<u> </u>	10

Gross Roadway Equivalent Lane Miles 112.17 Road ELM concurrent with Bridge ELM 6.53 Net Roadway Equivalent Lane Miles 105.64

Gross Roadway ELM Converted to SF (112.17ELM*63360SF/mi) 7,107,165 Convert Road ELM concurrent with Bridge ELM to SF (6.53ELM*63360SF/mi) 413,868 Convert Net Roadway Equivalent Lane Miles to SF(105.64ELM*63360SF/mi) 6,693,298

 Gross Roadway ELM Converted to SY (112.17ELM*63360SF/mi*1SY/9SF)
 789,685

 Convert Road ELM concurrent with Bridge ELM to SY (6.53ELM*63360SF/mi*1SY/9SF)
 45,985

 Convert Net Roadway Equivalent Lane Miles to SY(105.64ELM*63360SF/mi*1SY/9SF)
 743,700

5/20/2013	EXHIBIT D : PRODUCTS AND SERVICES & LEVEL OF SERVICE LONG TERM TARGETS																		
	CLE	EAR ROADWAYS	3		SMOOTH PAVEM	ENT		S	AFETY FEATUR	RES				ATTRA	CTIVE ROADSID	ES		AVAILABLE BRIDGES	HIGHWAY PERMITS
			Debris						Pavement						Landscape an		Noxious		
	Snow & Ice	Sweeping	Clearance	Patching	Mill and Pave	Drainage	Guardrail/Attenuators	Signing	Markings	Bridge Rail	Shouldering	Fence Repair	Litter	Mowing	Tree Maint	Graffiti	Weeds	Maintenance	
LOS Target o State system		Sweep to bare lane in spring	Clear natural and/or man- made debris as needed or the roadway.	Pavement: patching complaints responded to in priority order in most timely manner possible	Provide smooth and reliable pavement that construction funding isn't able to address.	Drainage: MS4 compliance, system repairs addressed as needed.	Guardrail, median barrier and attenuator installation and replacement in priority order as soon as feasible.	cycle.	Lane Markings: visibility criteria Tech Memo 07 06-T02		Shouldering: assess safety and functional needs, prioritize and address as feasible respond to known 2" drop offs as soon as possible	Fence: repair safety	Create and follow IRVM plan. Litter Removal: deploy ST/AAH systematically - respond to complaints as feasible.	Create and follow IRVM plan. Mowing: mow safety areas and sight lines twice p year minimum.	Tree/Veg Trimming/	Graffiti: assess and respond as soon as feasible.		Comply with Fed and State standards for inspection and reporting.	Encroachment Removal: take action within 48- d 72 hours Permit Issuance: timely, responsive, accurate.
Mn/DOT related work	Plowing, salting, sanding, anti-icing, op&maint anti-icing systems on bridges, post storm cleanup, trucking, blowing	Sweep curb to curb in spring.	Clear debris, section drivers.	Filling potholes, milling bumps, mill and patch operations (night maint), blowpatcher.	Rent mill and paver, use Mn/DOT trucks and other equipment to perform mill and overlay on worst segments of roads.	Includes maintaining and repairing/ replacing drainage system components (pipe sleeving, pipes/ cb's /mh's, c&g, pond/ ditch cleanout. MS4 compliance). Erosion repairs.	Guardrail, median barrier and attenuator installation and replacement.	signing installation and maintenance (incl knockdowns and graffiti),	pavement markings,	bridge rail repair,		fencing,	Litter removal, mowing, Adopt-a- highway, Sentence to Serve, and planned partnerships.	Mowing	trimming, diseased tree removal, planned partnerships	Remove or cover graffiti	Noxious weed control: mowing, herbicide spraying	Flush available bridges one time per year. Noise wall and retaining wall repair.	Manage/remove right-of-way encroachments, consistent permit requirements and timely permit issuance and management.
LOS Target within City of the First Clas		Sweeping occurs 12 times per year with two being comprehensive with parking restrictions	and/or man- made debris		Seal coat, Mill and Overlay are expected to be done by MnDOT; of following MnDOT's rideability criteria.		As needed, install attenuators (with materials provided by Mn/DOT). Response time based on public safety risk.	Signs: Maintain Signs to Mn/DOT visibility criteria Replace roadway signs on a 12 year cycle. Respond to knockdowns based on public safety risk.	Pavement Markings: Maintain Markings to Mn/DOT visibility criteria. Refresh markings: Latex every year, Epoxy every 3 years, Tape every 7 years.	Bridge rail repairs as needed with regards to safety. Painting on a 10 year cycle.	Not applicable - repair curb and gutter along with pedestrian facilities in the most timely manner possible and in response to complaints.	Fencing repairs as needed with regards to safety. Replace fabric and posts on a 15 years cycle or as needed		Mowing in accordance with City Ordinance (t) 8" max height).	Remove diseased/dead trees and trim of 10 year cycle a a response to public safety issues. Trim and remove vegetation to clear safety areas and sight	s GRAFFITI	No noxious weed control. See State Statute	Comply with Fer and State standards for inspection and reporting. Maintain and repair bridge components, noise walls, and retaining walls. Limit on Bridge Deck patching will be 2% of the deck area with a max of 500 sq ft	Encroachment done depending on extent of permit, Mn/DOT is informed. Utility cut permits are issued. Depending on by type/size of permit, Mn/DOT

| and blowing. | restrictions | the roadway. | complaints. | rideability criteria. | T&M agreement. | safety risk. | safety risk. |

Notes:

Other Mn/DOT Products and Services are: Construction Contract Assistance, Incident Response, and System Security (these account for approx 2% of Mn/DOT Budget)

LOS = Level of Service

T&M (Time and Materials) reimbursement needs further discussion. Option to place provision in agreement for work above and beyond the agreement.

IENSA = Illuminating Engineering Society of North America

IRVM = Interstate Roadside Vegetation Maintenance

	Agreement Cost Calcu					
2017-2018						
	Unit of	St. Paul	St. Paul		City <~> MnDOT	Notes/Comments
em	Measurement	Quantity	Cost (1)	Unit Cost	Duty	
oadways			A			
now and Ice Control	SQ. YD.	789,685	\$505,475.21		City	
weeping	SQ. YD.	789,685	\$52,335.14	\$ 0.07	City	Includes Litter on Roadway
ebris Clearance					City	Included with Sweeping Costs Above
mooth Pavement						
Patching	SQ. YD.	789,685	\$245,438.03	\$ 0.31	City	
lill and Pave	N/A	703,003	Ψ243,430.03	ψ 0.51	MnDOT	MnDOT provides this service
rainage	Centerline Miles	24.02	\$91,748.97	\$ 3,819.69	City	Maintenance Only - No Dig -Dig reimbursed on time and materials basis
amage	Ochterinie Wiles	24.02	ψ51,1 40.51	ψ 3,013.03	Oity	Maintenance only 140 big big formburded on time and materials basis
afety Features						
Guardrail/Attenuators					City	Propose to be reimbursed by MnDOT on time and materials basis
igning	Centerline Miles	24.02	\$7,614.77	\$ 317.02	City	
avement Markings					MnDOT	MnDOT provides this service
						\$40/Lin. Ft to paint/10 year cycle (needs discussion with MnDOT) Extraordinary
ridge Rail					City	Maintenance - propose to be reimbursed on time and materials basis
houldering	N/A				City	Included in Patching Costs Above
						Propose to be reimbursed by MnDOT on time and materials basis for major
ence Repair	Lin. Ft. of Fence				City T&M	repairs/replacement - City to cover minor repairs
rails	Lin Ft. of Trail					Continued Discussion planned
ttractive Roadsides						
itter & Mowing					MnDOT	Includes Litter outside of Roadway
andscape and Tree Maintenance	0 1 1 14	04.00	#0.400.00	A 00.47	MnDOT	\$2,500 per mile tree trimming only
Graffiti	Centerline Mile	24.02	\$2,166.00	\$ 90.17	City	Signs, Street Lighting, Traffic Signals Only
oxious Weeds	N/A					
vailable Bridges						
Bridge Flushing	SQ. FT.	1,211,105	\$40,313.61	\$ 0.03	City	Includes Bridge Graffiti Costs & Fences within 30' of bridge
nago i laoriing	<u> </u>	1,211,100	ψ 10,010.01	ψ 0.00	Oity	Indiaded Bridge Crama Code a Forlood Wallin Go of Bridge
ighway Permits						Costs covered by permit fees
ocates	Lump Sum		\$26,177.99		City	Locates for Signals and Interconnects along STH routes
	·				•	
OTALS (per year)			\$971,269.72			
Quantity Numbers						Free Mapornia al con
ross Equivalent Lane Miles		112.17				From MnDOT Numbers
Road ELM concurrent with Bridge ELM		6.53				
et Roadway ELM		105.64				
ough Calculated Numbers						
oadway Square Yards		789,676.80				Net Roadway ELM *5280*12/9
ridge Square Feet		413,740.80				Bridge ELM * 5280*12
otal Centerline Miles		23.60				From MnDot Info
Jai Ochtennie Wiles	+	23.00				

EXHIBIT F: ST. PAUL CATEGORY A and B STATE BRIDGE DOCUMENTATION

Bridge #	Bridge Location	Date	Activity #	Work Description	Quantity	Comments	
	3			·	,		
			ACTIVITY N	JMBERS FOR WORK ON CATEGOR	Y A AND B BRI	DGFS	
2833	GRAFFITI AND PAINTING	<u> </u>				EXP JOINT REPAIR	
	CLEANING AND FLUSHIN		G BEARINGS			MINOR SLOPE PAVING MAINTENANCE	
	CLEANING AND FLUSHIN					CRACK SEALING	
2820	MINOR DECK SPALL PAT	CHING			2840	REPLACE LIGHT BULBS, LAMP AND ELETRICAL CONNECTIONS	
2819	MINOR RAIL REPAIR			2841		TRANSIENT, DEBRIS REMOVAL	
2819	MINOR REPAIR OF SIDEV	VALKS & STA	IRS		2842	LANDSCAPING MAINTENANCE	

EXHIBIT G: MINNEAPOLIS DRAINAGE AND CURB AND GUTTER CLEANING/REPAIR DOCUMENTATION

Contact Mn/DOT MS4 Engineer at 651-234-7539 2 weeks prior to work being performed to obtain a storm sewer map for the project area(s). After work is completed, indicate on the aforementioned map which components of the storm sewer were repaired or cleaned. The map and supplemental information, as described below, shall be returned to Mn/DOT (Attention: MS4 Engineer. Mn/DOT Waters Edge, 1500 W County Road B2, Roseville, MN 55113) within two weeks from the date of project completion.

	ion: MS4 Engineer, Mn/D	OT Waters Edge	, 1500 W Cou	nty Road B2, Roseville, MN 551	13) within tw	o weeks from the date of project completion.
Structure #			Activity	Structure Type (MH,		
(from map		Date Work	(Repair/C	CB, Apron, Pipe, Curb		
provided)	Highway/Street	Performed	lean)	and Gutter)	Quantity	Detailed Description of Work Performed
		1			ı	

Exhibit G: Project Map Example

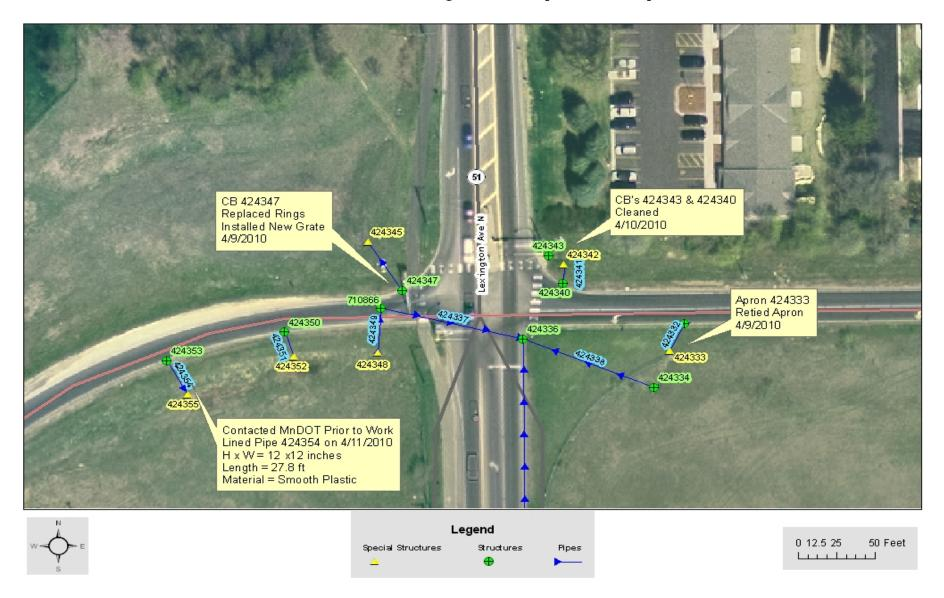


Exhibit H: MnDOT Maintenance Percentage Breakdown

Patching, Sweeping & Street Snow Operations

% of	S۱	/ste	m
------	----	------	---

	70 01 3 y 3 t C 111					
	Downtown	Arterial				
County State Aid	1.39%	32.57%				
Trunk Highway	13.31%	12.87%				
Municipal State Aid	71.39%	53.81%				
City	13.92%	0.75%				

^{*}Percentages based on lane miles over the maintenance areas

Bridges - Flushing & Snow Removal

	Category A	Category B
Flushing	37.8%	13.8%
Snow Removal	36.6%	11.3%

^{*}Percentages based on percentage of bridges in the entire City system

Traffic Maintenance

	% of System
Sign Maintenance	6.4%
Graffiti Removal	6.4%
Locates	6.4%

^{*}Percentages based on lane miles over the entire City system

Sewer Maintenance

	% of System
Structure Maintenance	Actual
Locates	3.17%

^{*}Percentages based on centerlin miles over the entire City system