Commission	oner District 3					
Notice No.	employed and the control of the cont	Property Address	Property Type	Property Description	Lot Size	te fill began to the first of the second state of the first of the second state of the
16-027	19-29-22-21-0048	Jackson Street (South of 1609 Jackson Street)	Residential	Vacant land	50' x 130'	Gurney Highland Park, Lots 7 & 8, Block 9
16-028	19-29-22-21-0049	Jackson Street (South of 1609 Jackson Street)	Residential	Vacant land	50' x 130'	Gurney Highland Park, Lots 9 & 10, Block 9
16-029	19-29-22-21-0105	Wheelock Drive (South of 1609 Jackson Street)	Residential	Vacant land	100' x 160'	Gurney Highland Park, vacated street accruing & Lots 15 thru Lot 18, Block 9
16-030	19-29-22-33-0045	1247 Sylvan Street (South of 40 Orange Avenue W)	Residential	Vacant land	61' x 123'	Wifelburg Hills, the South 61 feet of Lots 1, 2, 3 & 4, Block 5, Wifelburg Hills, except the West 26 feet thereof of Lot 4
16-105	30-29-22-32-0073	925 Sylvan Street	Residential	Vacant house	54' x 140'	Bergholtz Sub. of Lots 2, 3, 4, 5, 6, 10, 11, 14 & 15, Bazille's Acre Lots to St. Paul, Lot 15, Block 1, Bergholtz Rearrangement A and in said Bergholtz Sub. of Lots 2, 3, 4, 5, 6, 10, 11, 14 & 15, Bazille's Acre Lots to St. Paul; Lot 1, Block 3
16-141	35-29-23-11-0200	677 Thomas Avenue & 610 St. Albans Street N	Residential	Two houses on one parcelone house is vacant (610); the other is occupied (677)	34' x 124'	Chute Brothers Division No. 4 Addition to the City of St. Paul, Minn., Lot 16
16-142	35-29-23-13-0031	806 Thomas Avenue (Between 802-810 Thomas Avenue)	Residential	Vacant land	40' x 124'	Chute Brothers Division No. 14 Addition to the City of St. Paul, Minn., Lot 2
16-155	36-29-23-13-0029	332 Thomas Avenue (Between 330-336 Thomas Avenue)	Residential	Vacant land	25' x 132'	Warren & Rice's Addition to Saint Paul, Lot 10, Block 7
16-157	36-29-23-22-0017	549 Van Buren Avenue	Residential	Vacant house	40' x 125'	Corrected Map of Smith's Subdivision of Block 3 of Stinson's Division of NW 1/4, Sec. 36, T. 29, R. 23 West, Lot 33
16-159	36-29-23-23-0026	521 Edmund Avenue (Between 519-527 Edmund Avenue)	Residential	Vacant land	40' x 124'	H. M. Ranney's Subdivision Block 11, Stinson's Division to St. Paul, Minn., Lot 25, Block 1

Commissio City of St. P	ner District 6 Paul					
Notice No.	PIN	Property Address	<b>Property Type</b>	Property Description	Lot Size	Legal Description
16-036	20-29-22-43-0122	653 Hyacinth Avenue E	Residential	Vacant land	30' x 123'	Stone & Morton's Addition to the City of St. Paul, Lot 23, Block 1
16-037	20-29-22-44-0072	718 Orange Avenue E	Residential	Vacant house	40' x 121'	Oak Ville Park, Lot 5, Block 9
16-038	21-28-23-14-0004	Davern Street & 7th Street W	Commercial	Vacant land	8,778 Sq. Ft.	Snelling Out Lots, subject to easements & except the West 185.03 feet, Lot 6
16-039	22-29-22-23-0058	1545 Etna Street	Residential	Vacant house	55' x 125'	Lakeview Addition No. 1, except the South 15 feet; Lot 42 & all of Lot 43 & the South 20 feet of Lot 44, Block 3
16-041	22-29-22-31-0042	1404 Barclay Street	Residential	Vacant land	52' x 151'	Rogers and Hendricks Acre Lots No. 2, except the East 150 feet, the South 52 feet of Lot 8, Block 1
16-043	23-29-22-34-0157	1901 Maryland Avenue E	Residential	Vacant land	5,237 sq. ft.	Hazel Park Division 8, St. Paul, Minn., vacated street accruing & Lot 14, Block 3
16-059	26-29-22-31-0045	1954 Case Avenue	Residential	Vacant house	4,892 sq. ft.	Beaver Lake Heights, that part of Lot 3, lying East of a line running from a point on the North line of & 35 feet East from Northwest corner to the Southeast corner of said Lot 3 & all of Lot 2, Block 9
16-062	26-29-22-32-0074	1799 York Avenue	Residential	Vacant house	40' x 100'	Hazel Park Division 4, Lot 21, Block 3
16-065	26-29-22-42-0160	2070 Manitou Avenue	Residential	Vacant house	5,000 sq. ft.	Beaver Lake Heights, Lot 10, Block 4
16-071	27-29-22-42-0130	1549 7th Street E	Residential	Occupied house	80' x 148'	Lots 17 and 18, Block 3 of Denslow's Rearrangement of Lots 5, 6, 7, 8, 9, 10, 11, 12, Block 2, Lots 9, 10, 11, 12, 13, 14, 15, 16, 17, 18, 19, Block 3, and Lot 11, Block 4 Cruickshank's Garden Lots
16-073	27-29-22-44-0137	1695 Bush Avenue	Residential	Vacant land	40' x 127'	J. N. Roger's 4th Addition to St. Paul, Lot 25, Block 2

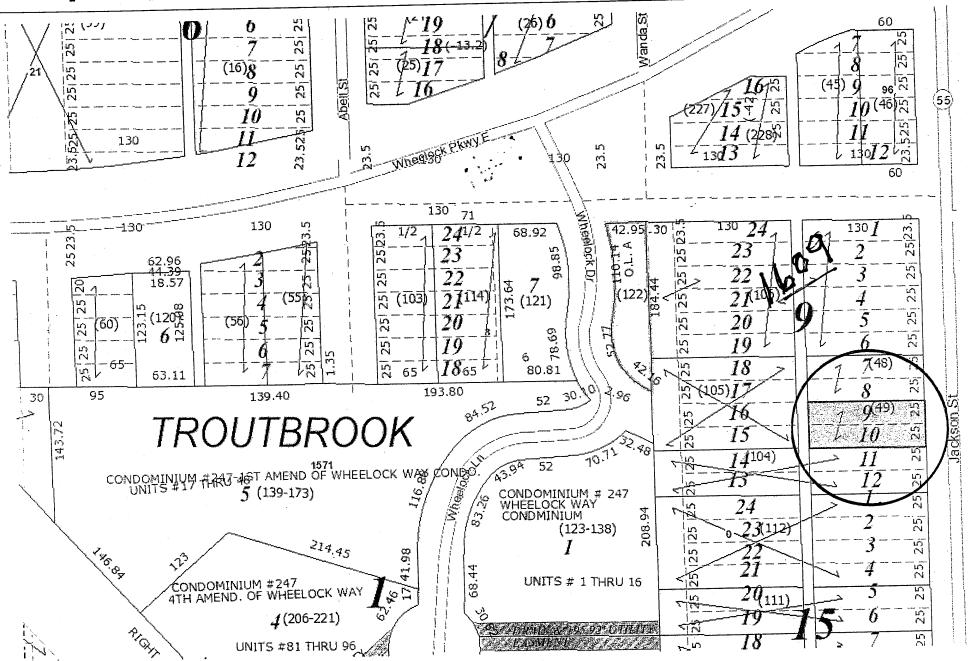
16-075	28-29-22-12-0186	1079 Jessamine Avenue E	Residential	Occupied house	40' x 122'	Cloverdale, St. Paul, Minn., Lot 20, Block 6
16-076	28-29-22-13-0004	1100 Magnolia Avenue E (Between 1096 - 1104 Magnolia Avenue E)	Residential	Vacant land	41' x 125'	Governor Johnson Addition, Lot 5, Block 1
16-078	28-29-22-21-0134	995 Rose Avenue E	Residential	Occupied house	39' x 122'	Eastville Heights, Lot 30, Block 3
16-083	28-29-22-34-0044	1004 Bush Avenue	Residential	Vacant land	75' x 127'	Terry's Addition to the City of St. Paul, County of Ramsey, State of Minnesota, the West 1/2 of Lot 11 & all of Lot 12, Block 12
16-086	28-29-22-43-0026	1176 Ross Avenue & 797 Duluth St.	Residential	Two houses on one parcel- both houses are vacant	49' x 127'	Terry's Addition to the City of St. Paul, County of Ramsey, State of Minnesota, Lot 1, Block 3
16-088	29-29-22-11-0022	758 Maryland Avenue E (Between 752-760 Maryland Avenue E)	Residential	Vacant land	40' x 121'	Oak Ville Park, Lot 6, Block 14
16-089	29-29-22-11-0040	722 Maryland Avenue E (Between 718-728 Maryland Avenue E)	Residential	Vacant land	40' x 121'	Oak Ville Park, Lot 4, Block 15
16-091	29-29-22-14-0007	785 Cook Avenue E	Residential	Occupied house	40' x 125'	E. M. Mackubin's Subdivision of Block 1, Arlington Hills Addition, Lot 11, Block 1
16-092	29-29-22-14-0029	759 Cook Avenue E	Residential	Vacant house - Building is scheduled to be removed	40' x 125'	Arlington Hills Addition to St. Paul, Lot 16, Block 2
16-136	34-29-22-22-0126	1333 Margaret Street (Between 1327-1337 Margaret Street)	Residential	prior to Ian 1 2017 Vacant land	40' x 130'	Knauft's Addition to the City of St. Paul, the South 1/2 of vacated alley adjacent & Lot 21, Block 2

Commissio	ner District 5 Paul					
Notice No.	PIN	Property Address	Property Type	<b>Property Description</b>	Lot Size	Legal Description
16-011	07-28-22-14-0066	82 George Street W (Between 78-84 George Street W)	Residential	Vacant land	37' x 100' and 12' x 25'	West St. Paul, subject to & with drive easement the following; The West 12 feet of the North 1/2 of Lot 8 & the West 12 feet of Lots 9 & 10, also the East 25 feet of Lots 1 & 2, Block 100
16-012	07-28-22-32-0059	667 Smith Avenue S (Between 663-671 Smith Avenue S)	Residential	Vacant land	48' x 175' and 10' x 52'	Auditor's Subdivision No. 54 St. Paul, Minn., the West 10 feet of Lot 7 & all of Lot 6
16-018	08-28-22-41-0090	775 Andrew Street	Residential	Vacant land	40' x 123'	Smedley's Addition to Saint Paul, Lot 24, Block 1
16-020	09-28-22-33-0042	503 Winona Street E	Residential	Vacant house - Building is scheduled to be removed	80' x 123'	The West St. Paul Real Estate and Improvement Syndicate Addition No. 2, Lots 17 & 18, Block 34
16-022	11-28-23-42-0028	486 Victoria Street S	Residential	prior to Jan. 1, 2017 Vacant house	35' x 150'	Clarke's Addition to the City of St. Paul, Lot 20, Block 2
16-113	32-29-22-11-0017	735 Margaret Street	Residential	Vacant house	60' x 125'	Schurmeier and Evan's Addition to St. Paul, the West 1/2 of Lot 24 & all of Lot 23, Block 2
16-117	32-29-22-22-0023	445 Mount Ida Street	Residential	Vacant house	40' x 102'	Warren & Winslow's Addition to the Town of St. Paul, except the East 10 feet of Lot 16, Block 8

Commissio City of St. F	ner District 4 Paul					
Notice No.	PIN	Property Address	Property Type	Property Description	Lot Size	Legal Description
16-150	35-29-23-34-0129	940 iglehart Avenue	Residential	Vacant land	40' x 115'	Marshall Boulevard Addition to the City of St. Paul, Lot 5, Block A
		(Between 936-944 Iglehart Avenue)				

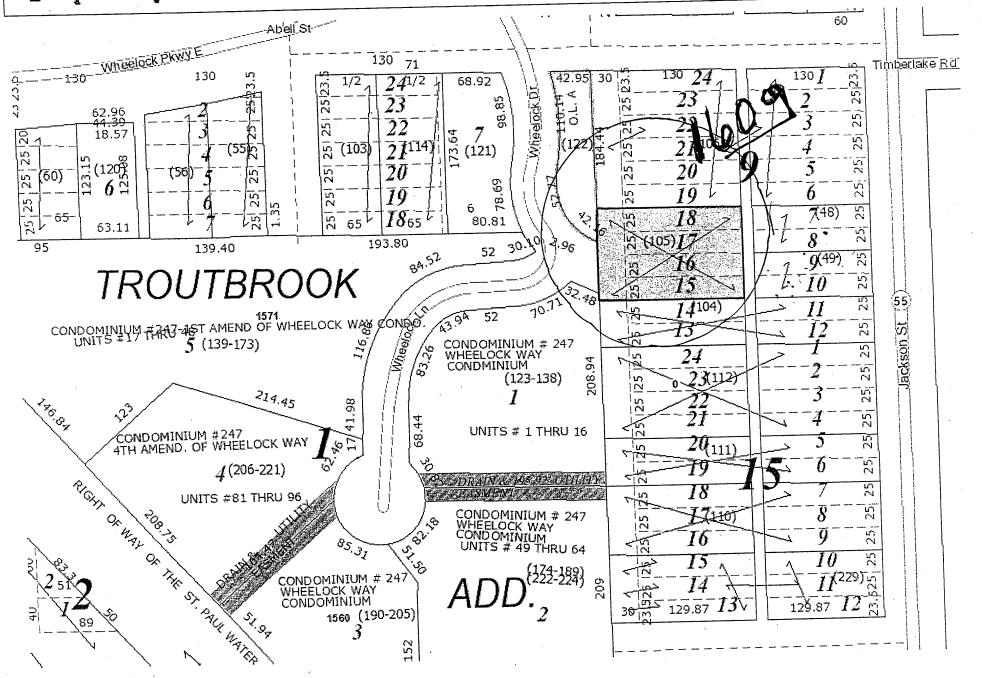
A Soldier 17.43 A.C. South of 1609 Jackson Street (Jackson Street) Timberlake Rd 52 52 52 152 224.52 120 87 19-29-22-21-0048 5,62 500 **46,802** CONDOMINIUM # 247 WHEELOCK WAY CONDOMINIUM UNITS # 49 THRU 64 UNITS # 1 THRU 16 (535-393) CONDOMINIUM # 247
WHEELOCK WAY
CONDMINIUM 23.5 80.87 18.69 **ς**8′86 ന 68,92 ₽9.E7<u>1</u> 52 CD 45. 48 65,50 F WHEELOCK WAS CONDED (1905-7051) ■ MapRamsey 193.80 CONDOMINIUM # 247 WHEELOCK WAY CONDOMINIUM 55 7 86'T+/LT 25 25 25 25 25 25 25 5.55 K WAY 36 U; 4.45 <u>12 llədA</u>  $\widehat{\mathfrak{I}}$ 1,35

CD 3 19-29-22-21-0049 South of 1609 Jackson Street (Jackson Street)

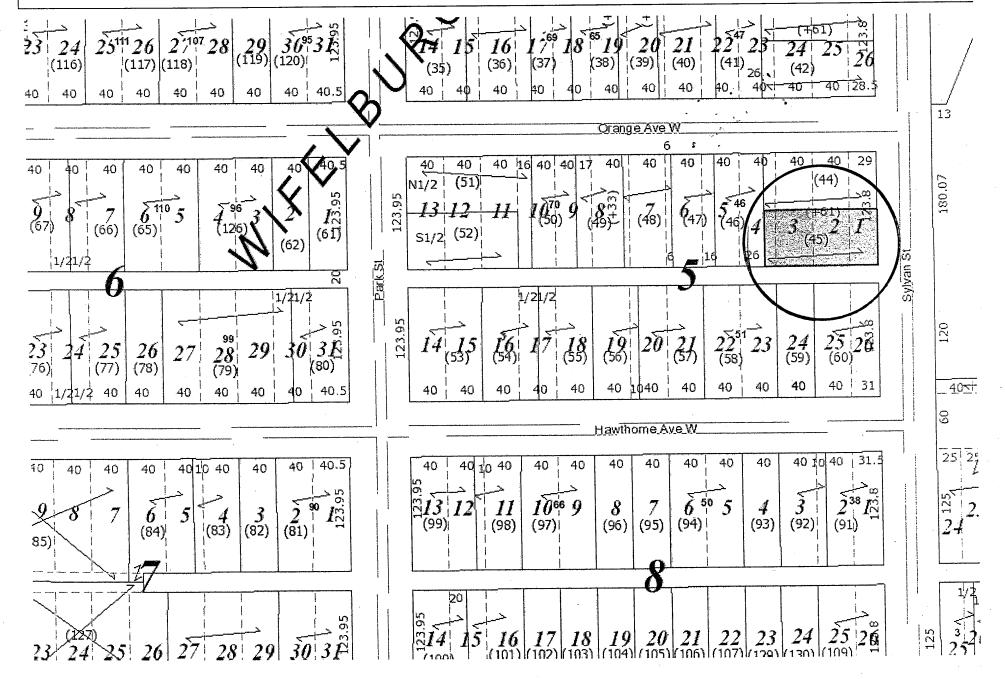




### CD 3 19-29-22-21-0105 South of 1609 Jackson Street (Wheelock Drive)



# CD 3 19-29-22-33-0045 South of 40 Orange Avenue W (1247 Sylvan Street)



$ \begin{array}{c ccccccccccccccccccccccccccccccccccc$	(29) Q (28) Q (20) (23) T (-105) (24) (24) (24) (24) (24)
$\begin{array}{c ccccccccccccccccccccccccccccccccccc$	Z 50 4 59 50 50 45
	d St
$\begin{array}{c ccccccccccccccccccccccccccccccccccc$	$\begin{array}{c ccccccccccccccccccccccccccccccccccc$
$\begin{array}{c ccccccccccccccccccccccccccccccccccc$	40 40 40 40 40 42.27 7 6 5 4 3 (77) 1 8 8 8 8 8 8 8 8 8 8 8 8 8 8 8 8 8 8
$\begin{array}{c ccccccccccccccccccccccccccccccccccc$	$\begin{array}{c ccccccccccccccccccccccccccccccccccc$
20122 40 40 40 40 40 40 40 M 40 40 M 40 40 40 40 40 40 40 40 40 Manitot	
20 22 40 40 40 40 40 40 40 40 40 40 40 40 40	40 40 40 40 40 30



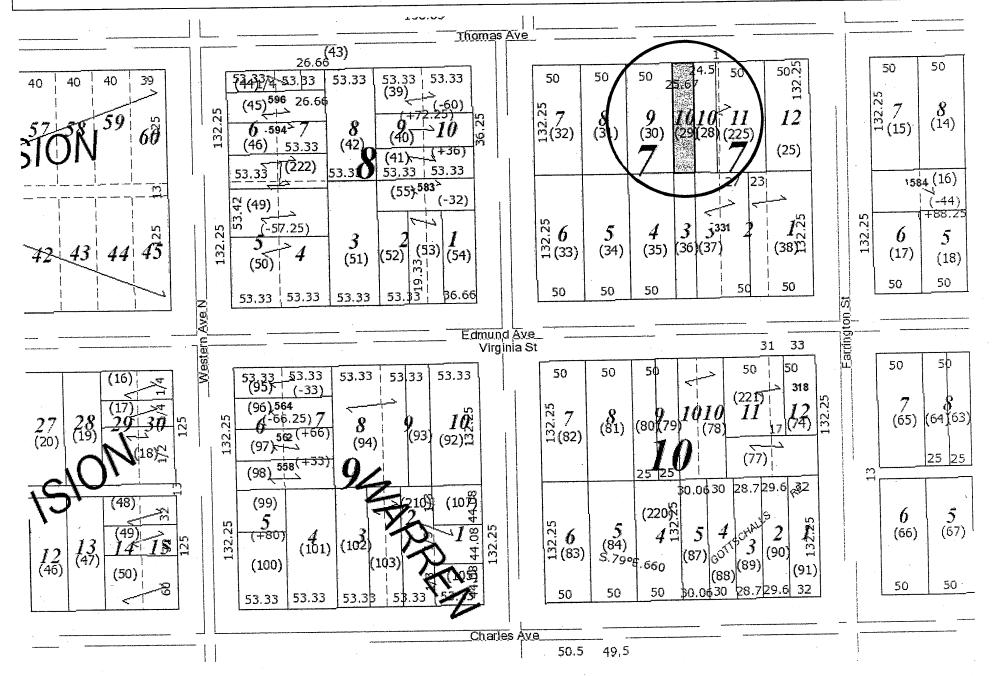
### CD 3 35-29-23-11-0200 677 Thomas Avenue and 610 St. Albans Street N



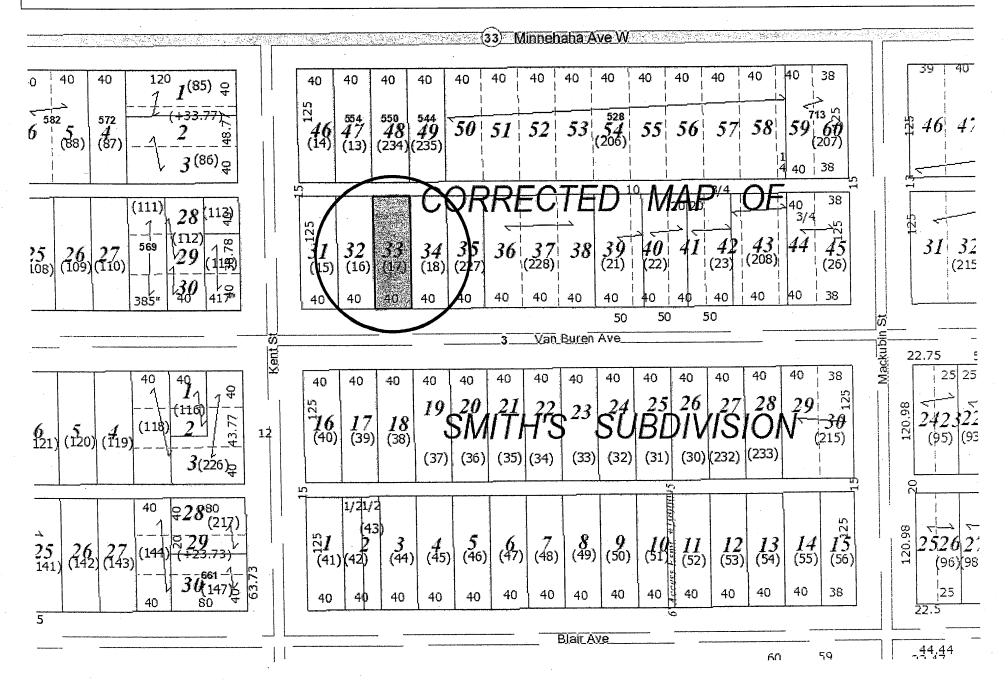
# CD 3 35-29-23-13-0031 Between 802-810 Thomas Avenue (806 Thomas Avenue)

**************************************	Thomas Ave	
30.9	34.0 \$ 40	34.05 40 40 40 40 40 40
125,385	$\begin{array}{ c c c c c c c c c c c c c c c c c c c$	15 14 13 12 11 10 9 (15) (14) (13) (12) (11) (10) (9)
	9 14	
1025.38521	16 17 18 19 20 21 22 23 24 25 26 27 28 29 30 (57) 30	16 17 18 19 20 21 22 (21)
,	34.21     40	Z 34.21 40 40 40 40 40 40
<del>1</del>	Z 34.21 40 40 40 40 40 40 40 40 40 40 40 40 40	7 74.21 1 40 10 10 10 10 10 10 10 10 10 10 10 10 10
	Edmund Ave	25.74
30.9	32.74 4010 40 40 40 40 40 40 40 40 40 40 40 40 40	$\begin{array}{c ccccccccccccccccccccccccccccccccccc$
(30)	$\begin{array}{c ccccccccccccccccccccccccccccccccccc$	796 794 (103) (101) (99) 13 12 (105) 25.5 (102) (100) 4.7 (108) 15 15 15 15 15 15 15 15 15 15 15 15 15
	(97)	4.16 4
10	$ \begin{array}{ c c c c c c c c c c c c c c c c c c c$	10
130.9	32.83 40 40 40 40 40 40 40 40 40 40 40 40 40	76
	Charles Ave	

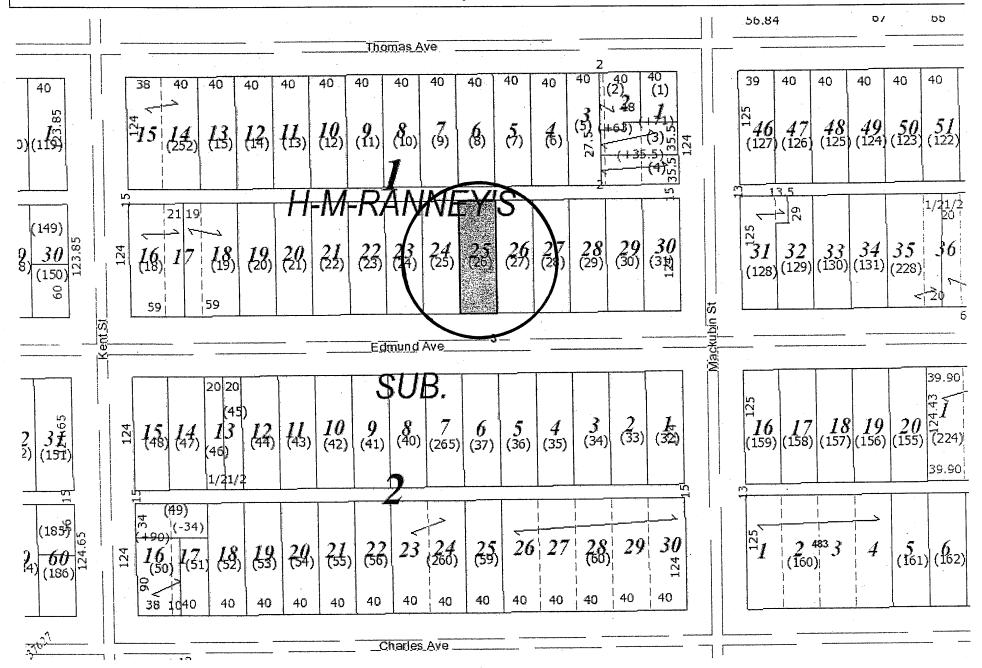
# CD 3 36-29-23-13-0029 Between 330-336 Thomas Avenue (332 Thomas Avenue)



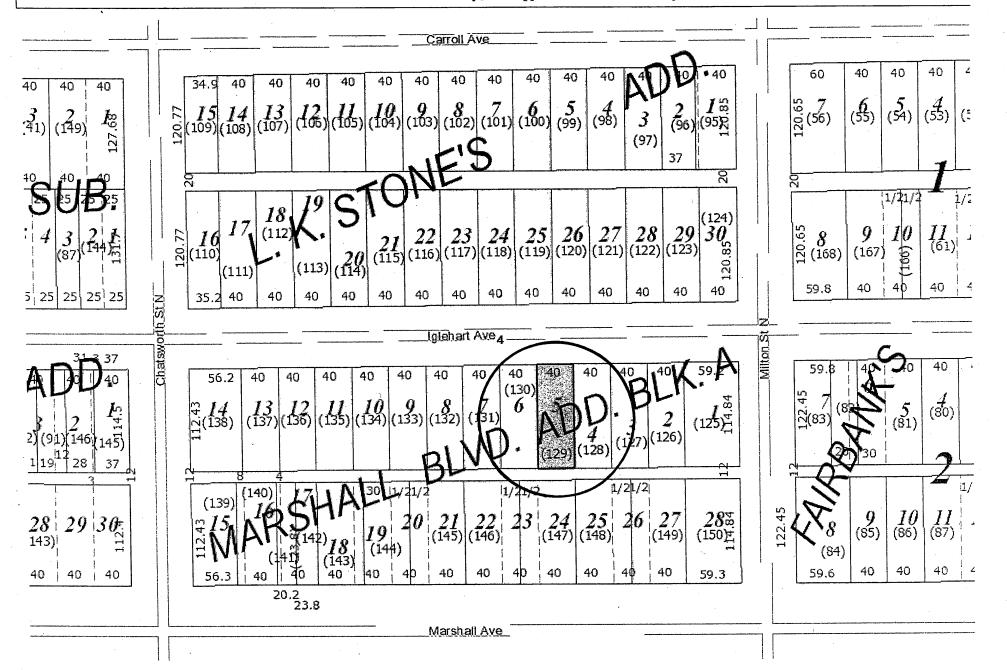
#### CD 3 36-29-23-22-0017 549 Van Buren Avenue



CD 3 36-29-23-23-0026 Between 519-527 Edmund Avenue (521 Edmund Avenue)



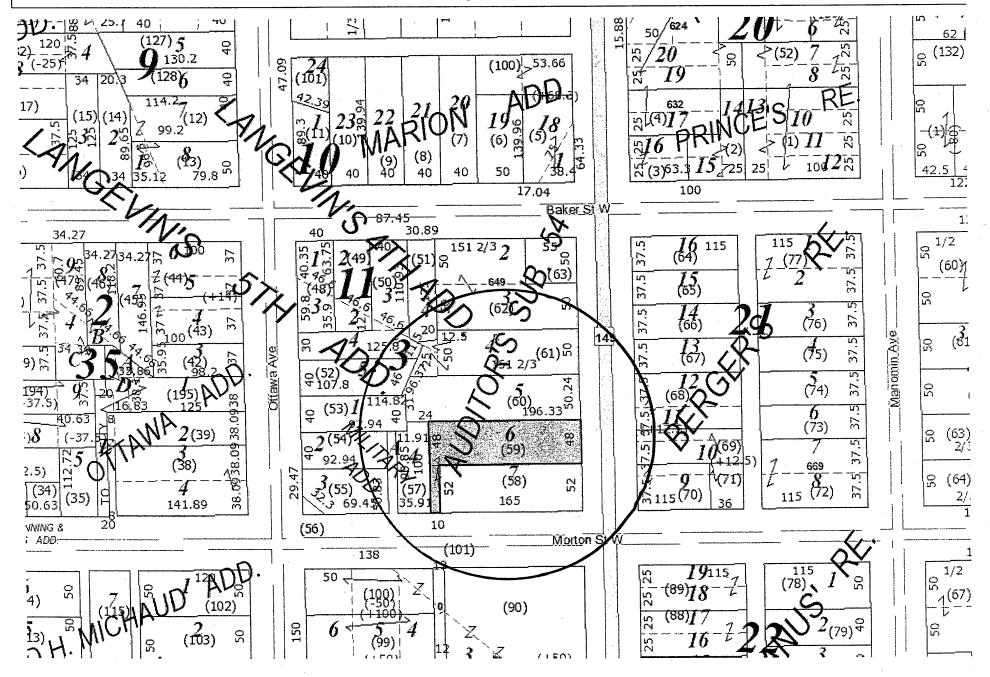
## CD 4 35-29-23-34-0129 Between 936-944 Iglehart Avenue (940 Iglehart Avenue)



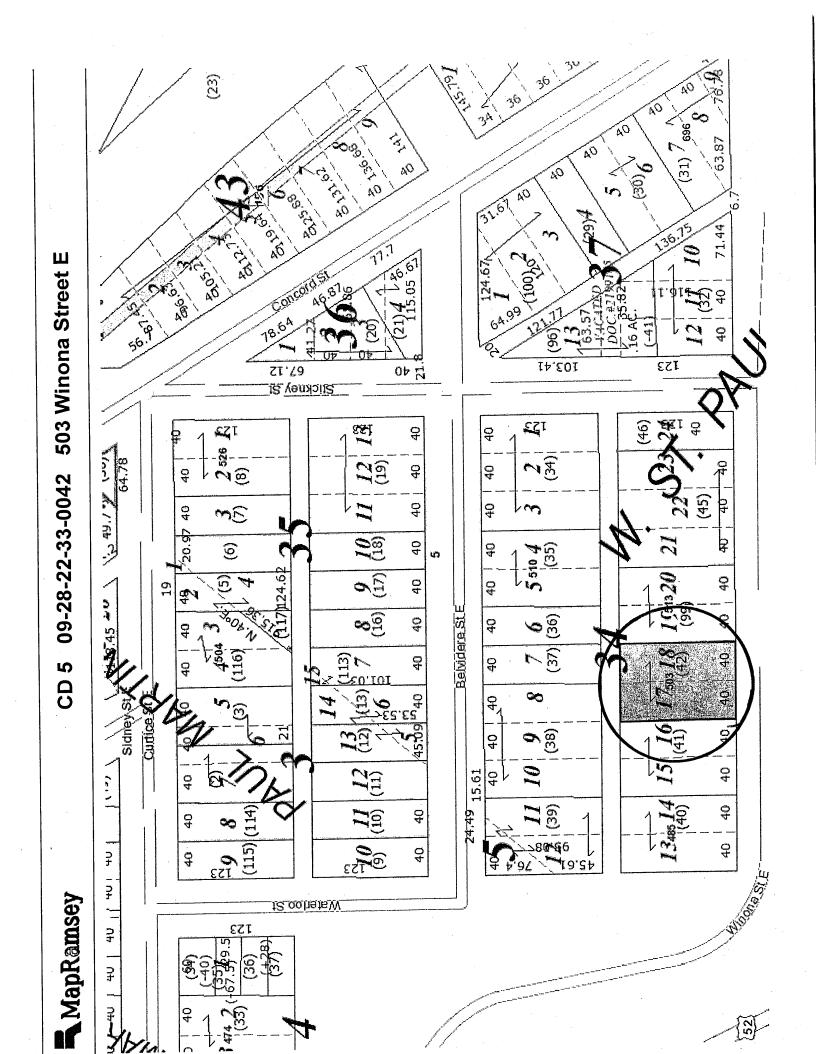
CD 5 07-28-22-14-0066 Between 78-84 George Street W (82 George Street W)



# CD 5 07-28-22-32-0059 Between 663-671 Smith Avenue S (667 Smith Avenue S)



8 (00T) (0E) **∞** (16) East of 383 Curtice Street E **9**(92) 贸 *IS* (98) ည္က 38 (97) 88 8 EST (9) (96) 8 2014 153 (755 Andrew Street) 33.99 2 384 I IZ B3.9b # SIESTE KZE 23 \$ <del>4</del> . ((109) 33 40 9 40 08-28-22-41-0090 78)  $\left|\frac{\mathbf{5}}{(111)}\right|_{(110)}$ 38.98 **₹** 38.98 75 788 9 w 20 82 40 40 39 30 -(08) **9**69 **6**(98) **6** 112) 40 Sidney St.E. Page St E Š 40 (M)  $|V_{15}|_{(107)}^{16}|_{(85)}^{17}|_{(85)}^{18}|_{(85)}^{1}|_{(85)}^{18}|_{(85)}^{18}|_{(85)}^{18}|_{(85)}^{18}|_{(85)}^{18}|_{(85)}^{18}|_{(85)}^{18}|_{(85)}^{18}|_{(85)}^{18}|_{(85)}^{18}|_{(85)}^{18}|_{(85)}^{18}|_{(85)}^{18}|_{(85)}^{18}|_{(85)}^{18}|_{(85)}^{18}|_{(85)}^{18}|_{(85)}^{18}|_{(85)}^{18}|_{(85)}^{18}|_{(85)}^{18}|_{(85)}^{18}|_{(85)}^{18}|_{(85)}^{18}|_{(85)}^{18}|_{(85)}^{18}|_{(85)}^{18}|_{(85)}^{18}|_{(85)}^{18}|_{(85)}^{18}|_{(85)}^{18}|_{(85)}^{18}|_{(85)}^{18}|_{(85)}^{18}|_{(85)}^{18}|_{(85)}^{18}|_{(85)}^{18}|_{(85)}^{18}|_{(85)}^{18}|_{(85)}^{18}|_{(85)}^{18}|_{(85)}^{18}|_{(85)}^{18}|_{(85)}^{18}|_{(85)}^{18}|_{(85)}^{18}|_{(85)}^{18}|_{(85)}^{18}|_{(85)}^{18}|_{(85)}^{18}|_{(85)}^{18}|_{(85)}^{18}|_{(85)}^{18}|_{(85)}^{18}|_{(85)}^{18}|_{(85)}^{18}|_{(85)}^{18}|_{(85)}^{18}|_{(85)}^{18}|_{(85)}^{18}|_{(85)}^{18}|_{(85)}^{18}|_{(85)}^{18}|_{(85)}^{18}|_{(85)}^{18}|_{(85)}^{18}|_{(85)}^{18}|_{(85)}^{18}|_{(85)}^{18}|_{(85)}^{18}|_{(85)}^{18}|_{(85)}^{18}|_{(85)}^{18}|_{(85)}^{18}|_{(85)}^{18}|_{(85)}^{18}|_{(85)}^{18}|_{(85)}^{18}|_{(85)}^{18}|_{(85)}^{18}|_{(85)}^{18}|_{(85)}^{18}|_{(85)}^{18}|_{(85)}^{18}|_{(85)}^{18}|_{(85)}^{18}|_{(85)}^{18}|_{(85)}^{18}|_{(85)}^{18}|_{(85)}^{18}|_{(85)}^{18}|_{(85)}^{18}|_{(85)}^{18}|_{(85)}^{18}|_{(85)}^{18}|_{(85)}^{18}|_{(85)}^{18}|_{(85)}^{18}|_{(85)}^{18}|_{(85)}^{18}|_{(85)}^{18}|_{(85)}^{18}|_{(85)}^{18}|_{(85)}^{18}|_{(85)}^{18}|_{(85)}^{18}|_{(85)}^{18}|_{(85)}^{18}|_{(85)}^{18}|_{(85)}^{18}|_{(85)}^{18}|_{(85)}^{18}|_{(85)}^{18}|_{(85)}^{18}|_{(85)}^{18}|_{(85)}^{18}|_{(85)}^{18}|_{(85)}^{18}|_{(85)}^{18}|_{(85)}^{18}|_{(85)}^{18}|_{(85)}^{18}|_{(85)}^{18}|_{(85)}^{18}|_{(85)}^{18}|_{(85)}^{18}|_{(85)}^{18}|_{(85)}^{18}|_{(85)}^{18}|_{(85)}^{18}|_{(85)}^{18}|_{(85)}^{18}|_{(85)}^{18}|_{(85)}^{18}|_{(85)}^{18}|_{(85)}^{18}|_{(85)}^{18}|_{(85)}^{18}|_{(85)}^{18}|_{(85)}^{18}|_{(85)}^{18}|_{(85)}^{18}|_{(85)}^{18}|_{(85)}^{18}|_{(85)}^{18}|_{(85)}^{18}|_{(85)}^{18}|_{(85)}^{18}|_{(85)}^{18}|_{(85)}^{18}|_{(85)}^{18}|_{(85)}^{18}|_{(85)}^$ **%** (89) 40 (81)30 40 93 **8**360 (64) (67) 40 ğ CD 5 30 0 **9**99 40 ğ 9  $\langle 125 | 15 \rangle$ 40 \$ <del>4</del> 40 Š 6 40 N 13 (187) 40 <del>4</del> <del>4</del> ■ MapRamsey Brown Ave. 35.68 44.24I 39.5 153:30 bb 44 bb 1.54 tb 181) 39.539.5 4 149 (192)735 CA



(40.61+) 9 12/21 (%) Iso in m 35  $I \setminus 3$ 50 150 ts weily 39 40 INO OST \$€ \$€ ध्यः ही **0**Z 38 36 ρz 600 ~B ⊗ 40 **3** (2) (2) Œ 5 9 **%**£ (<u>5</u> 9 % € € **\$** <del>수</del> % (8) √3 48 5 (£) 40 <del>4</del> **5** 806 (211) 36 **(**33) 4 **E** 4 <del>4</del> 40 35 5 T. O **%**(E) £ 🗨 5 6 40 **%**8 **3.4** (52) √(55) 8 **₹** 40 \$ 5 Clifton St. Randolph Ave Fulton St 33 **£** € **∞**(9) **∞**9 40 40 \$ 32 **⊘**[§ 名色 40 **∞**E **4** <del>\$</del> 40 Armstrong Ave 3  $\frac{1}{0}$ 6 **3** (39) **9**(18) **4**0 Juno Ave <del>4</del> 40 86 38 76 \$ 40 **[**(6]) \$ <del>4</del> (75) (60) 33 **\$** 78 \$ 40 40 **%**(F) (6<u>1</u>) 40 **%** (%) 13 (21) 9 <del>Q</del> 40 (33) **7**(29) 40 27 (35) 40 **4**(2) 40 40 **3**8 **1**60 4 **38 S**(8) **\$** 4 0 <u>25</u> **6**(40) 40 33.33 <del>2</del>8 40 40 **\$** (65) 7 40 (2) (2) 40 **37** 4 0 <del>0</del> 2,2849,23 (209) **20**(99) 46 **%**(§(§) 4 9 40 (679) (679) 記憶 4 **19** <del>4</del> \$ 4 MapRamsey w rd **2**(89) 35,35 35,35 N 21 (29) S S 150 150 Victoria St S 10 J 85 ES 40 듹 120**-**<del>?</del> 4 9

S

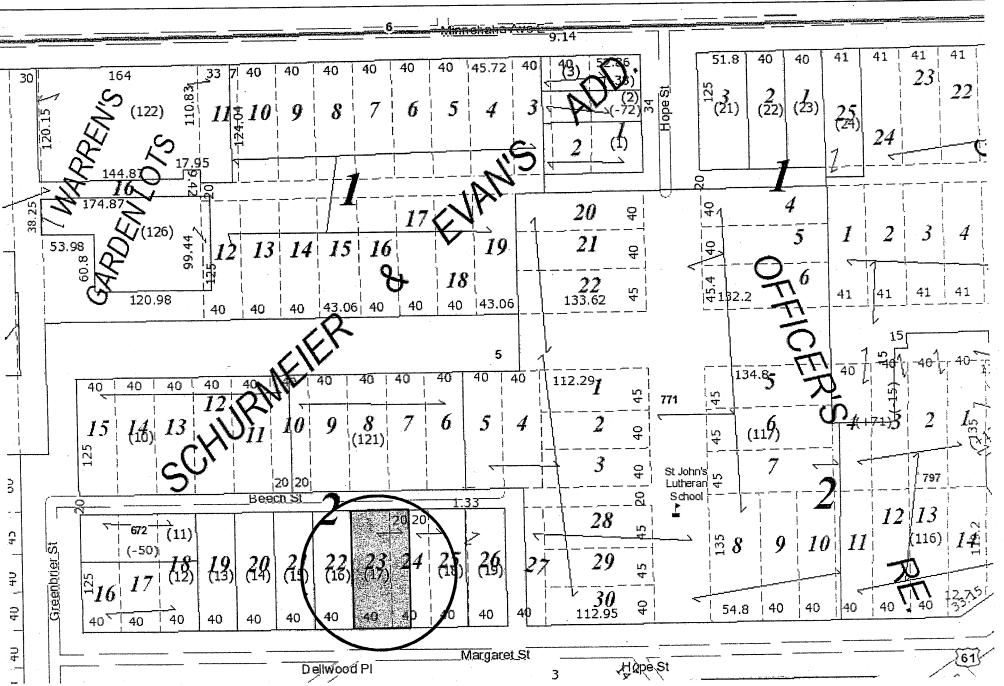
486 Victoria Street

11-28-23-42-0028

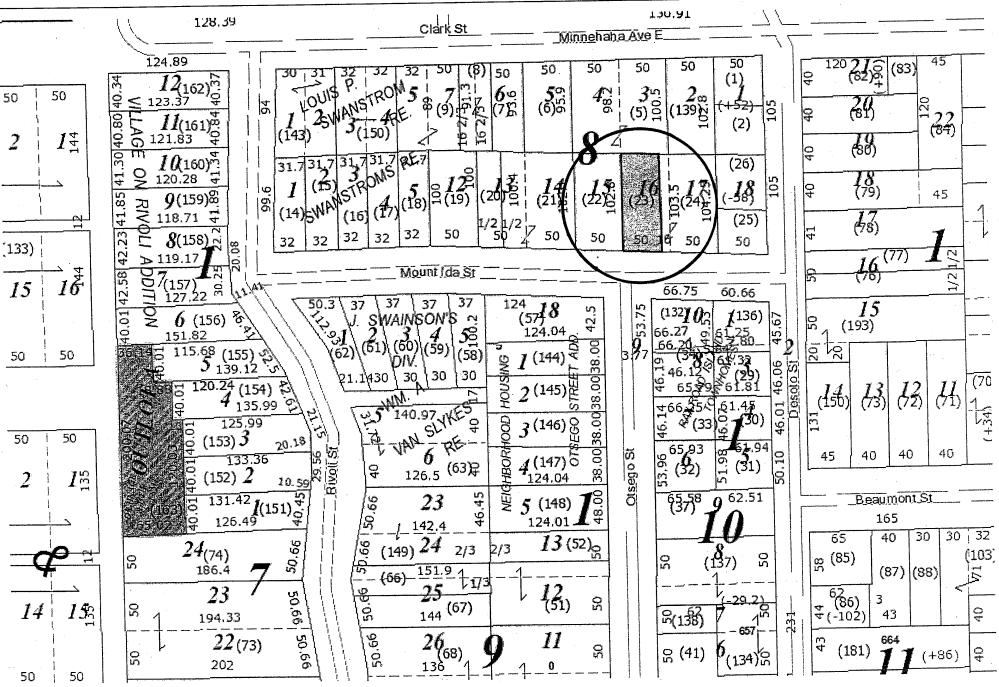
S

CD

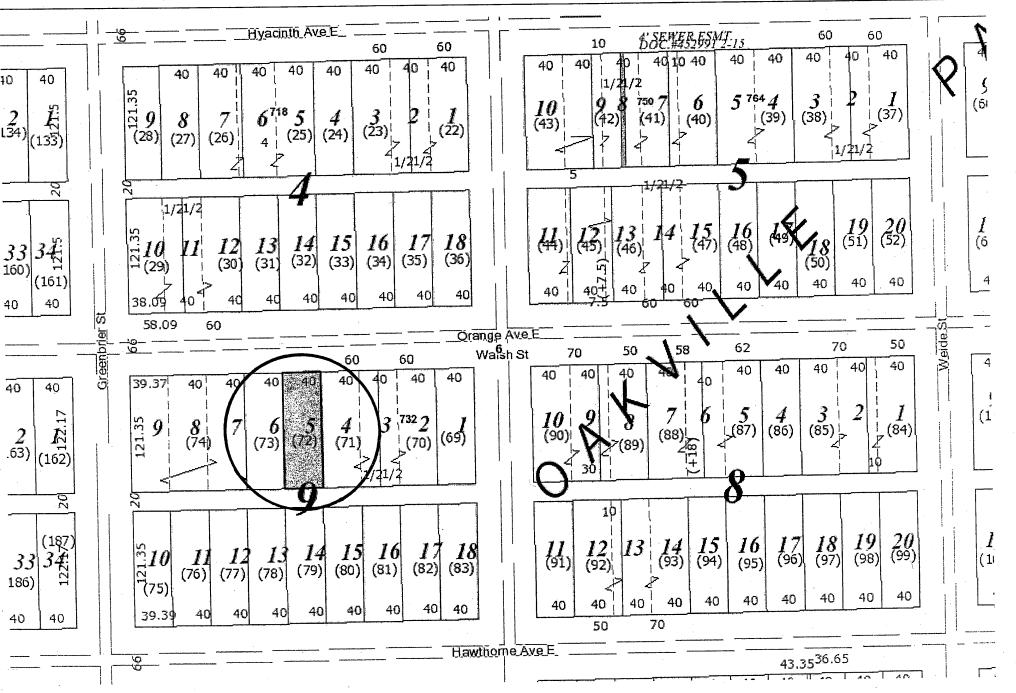
CD 5 32-29-22-11-0017 735 Margaret Street



### CD 5 32-29-22-22-0023 445 Mount Ida Street

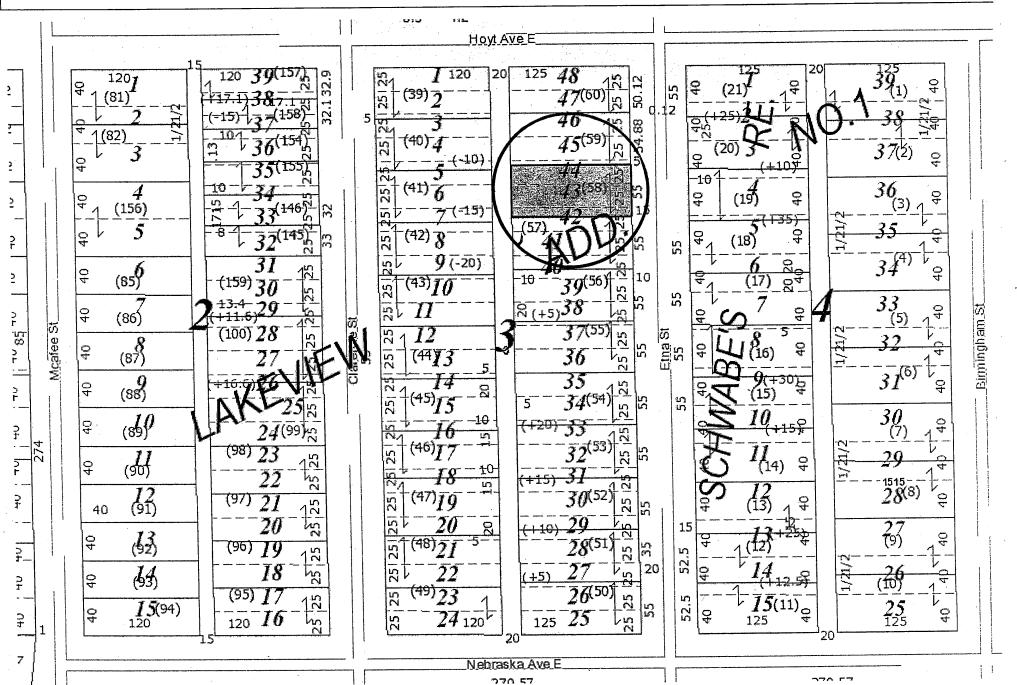


**14** <u>~</u>(S2) <del>4</del> i₽  $\mathbb{Z}_{\mathbb{S}}$ (20) 9 14 West of 657 Hyacinth Avenue E 5 9 8 58.09 38.5 10 22.151 ğ Ŕ 121.35 33 151'32 | 33 |33|34 |(160) (161)STA IN 23.122.65 33.122.65 07 40 E S. SSI **\$** 50 4 9 (653 Hyacinth Avenue E) 40 40 (105)130) 4 \$ (129)<del>6</del> 40 \$ 29 30 (127) (128) (108) (107) **4** 40 <del>2</del>  $\left| \sum_{28} \frac{29}{(156)} \right|_{\Omega}$ 20-29-22-43-0122 **4** 4 <del>Q</del> 40 \_\_Hyacinth Ave.E\_\_6\_ 50 60 30 9 8 7 (111) (110) (109) 155) 0 6 INVAVE.E. -(681) 40 Ó 1(140) 6 \$ 40 40 4 6 CD 6 143)(142) 40 <del>4</del>0 40 40 30 20 30 30 18147) 20148) (3145) (314) **4146**) (3 (218) #118) (3117) 113,25 117.9 18 SZ | SZ | SZ\$Z'E8 ZE'TE 31.37 ava anve ave SS 52,52 37.7 25 52 ŞZ SZ SZ ₹9'Tb SZ SZ 52 52 710 18) 6 19) 🕉 (40) 15)216) 39)

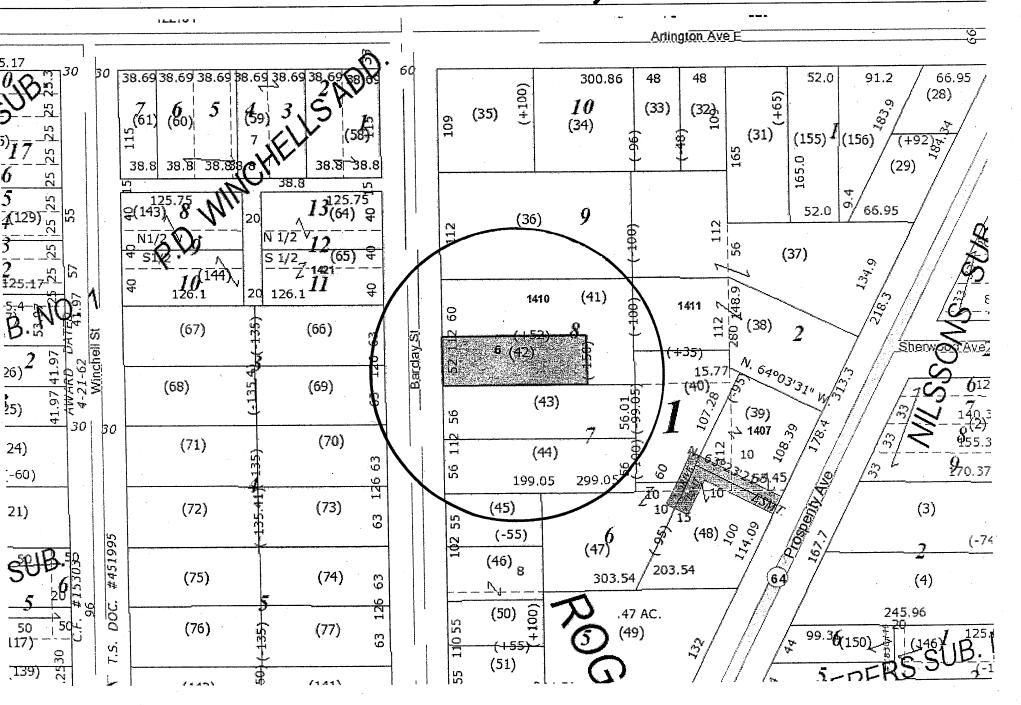


CD 5 21-28-23-14-0004 Behind 2516-2526 7th Street W MapRamsey (7th Street W & Davern Street) (24) (11)<sub>1</sub>85 1.15 AC. 36.988.23 68.64 1.: 120.2 30 1307 1.51 AC. 2516 .78 AC. (7) **8** (3) 7 (2) 100 Wordsworth Ave 790 12.67 (12)Davern St 185.30 90.92 56.59 1.50 AC<sub>(8)</sub> 320 60 376.02 231.6 50 170.28 1.52 AC. 3 120 (9) Munster Ave 9.04 487.59

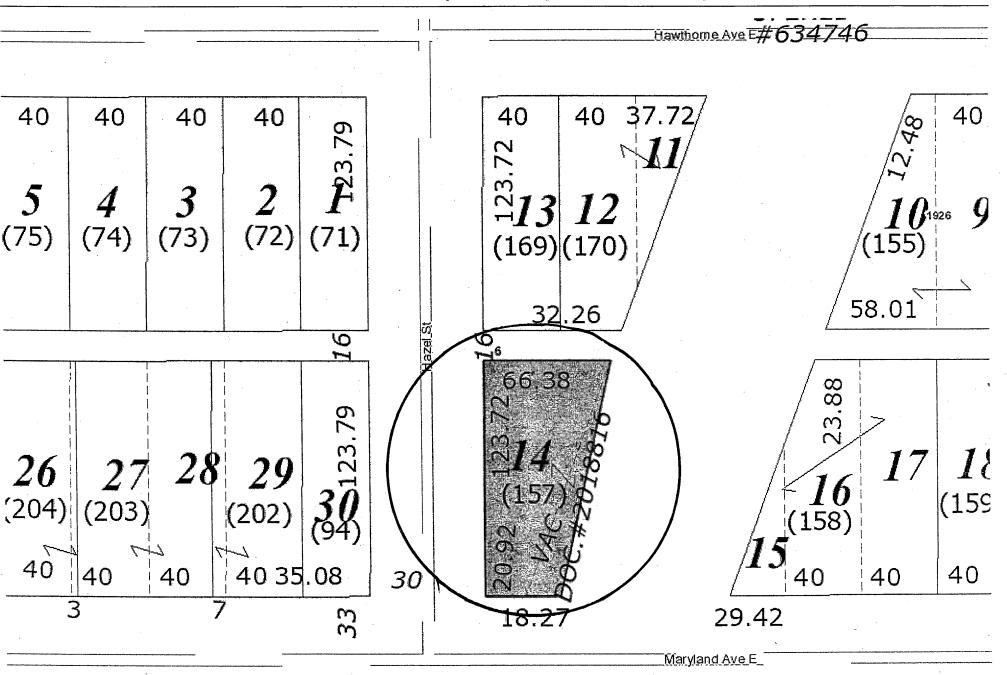
CD 6 22-29-22-23-0058 1545 Etna Street



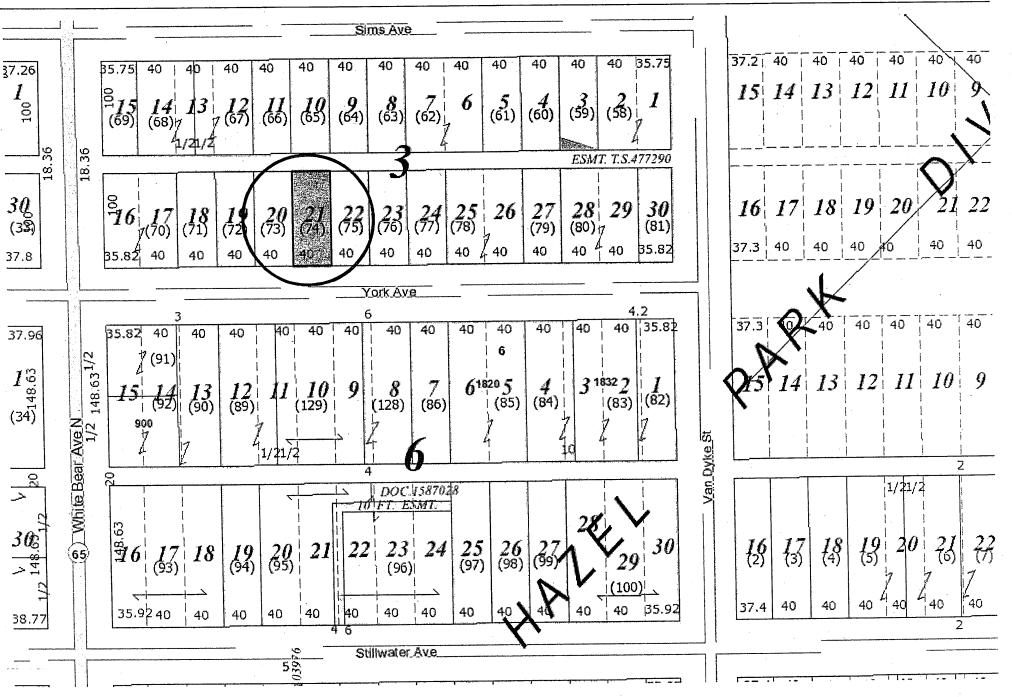
CD 6 22-29-22-31-0042 Between 1398-1410 Barclay Street (1404 Barclay Street)



CD 6 23-29-22-34-0157 South of 1222 Hazel Street N (1901 Maryland Avenue E)



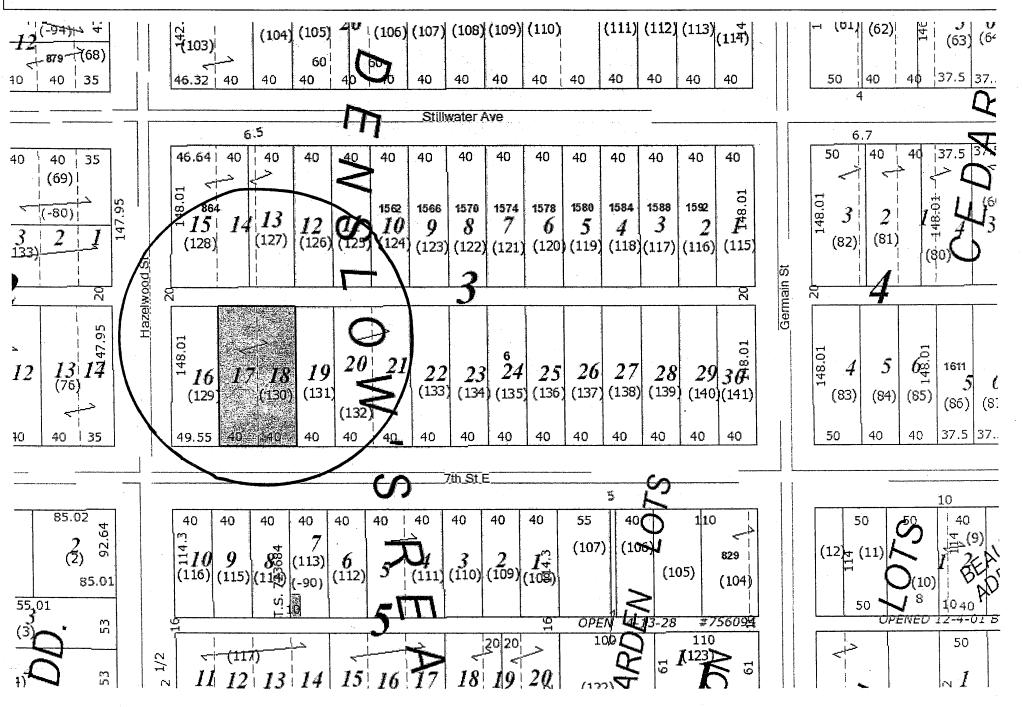
	· · · · · · · · · · · · · · · · · · ·	Case Ave
	102 7.12	65
	233.85	42.5 50 50 50 50 50 50
	$ \begin{array}{c ccccccccccccccccccccccccccccccccccc$	$ \begin{array}{c ccccccccccccccccccccccccccccccccccc$
_	(-100)	45 45 45 40 / /257.6 50 50 50 50
218,36	$ \begin{array}{c ccccccccccccccccccccccccccccccccccc$	$ \begin{array}{c ccccccccccccccccccccccccccccccccccc$
	176.35 1 5 (75) 1 5 S S	10 1 27 max / / (
	VACATED \ 7.5.#699957 11-17-80 \ \ \ \ \ \ \ \ \ \ \ \ \ \ \ \ \ \ \	110 (22) 8/55
		(+12) 8 26 (68) 8 / 117.8 Utica Ave 50 50
00	30 /(176) 10475 2 / 115.6	$\frac{\sqrt{3}}{\sqrt{5}} = \frac{112}{25} = \frac{1}{25} = $
100	1 0 0 0	$\begin{array}{c ccccccccccccccccccccccccccccccccccc$
· +-1	13/10/1/1/19/19/19/19/19/19/19/19/19/19/19/19	$\frac{1}{67}$ $\frac{11}{67}$ $\frac{121}{67}$ $\frac{121}$
	30 143.15 100 121.4	130 7// 6 137.4 -115 7 4 50
09	(183) = (183) = (78)	23 (66) 8// / 50 5 60 4 50 178 (438)
	85.2 (56) / 3	150 55 55 7 55 7 50 (41) (6.42) 50
64.52	5 % (182) \$\frac{4}{9}\$ (57) \$\frac{127.3}{6}\$ \$\frac{127.3}{9}\$	22(00) \$ (40) 50 50
1	1 - 1 - 1 - 1 - 1 - 1 - 1 - 1 - 1 - 1 -	120 (38) (60)
١	(58)	(64) 120 60 (35) (36) (37) 50 50 30 120 60 (35) (35) 45 50 50 50 50 50 50 50 50 50 50 50 50 50
	-86.8-7 2	
	0 (185) 5 7 88.5 60	60 10 3 20 50 50 50
i	98.3	(126) 2 (63) E (62) 55 55 50 50 4 (126) 3 2 2 3 2 3 2 3 3 2 3 3 2 3 3 3 3 3 3



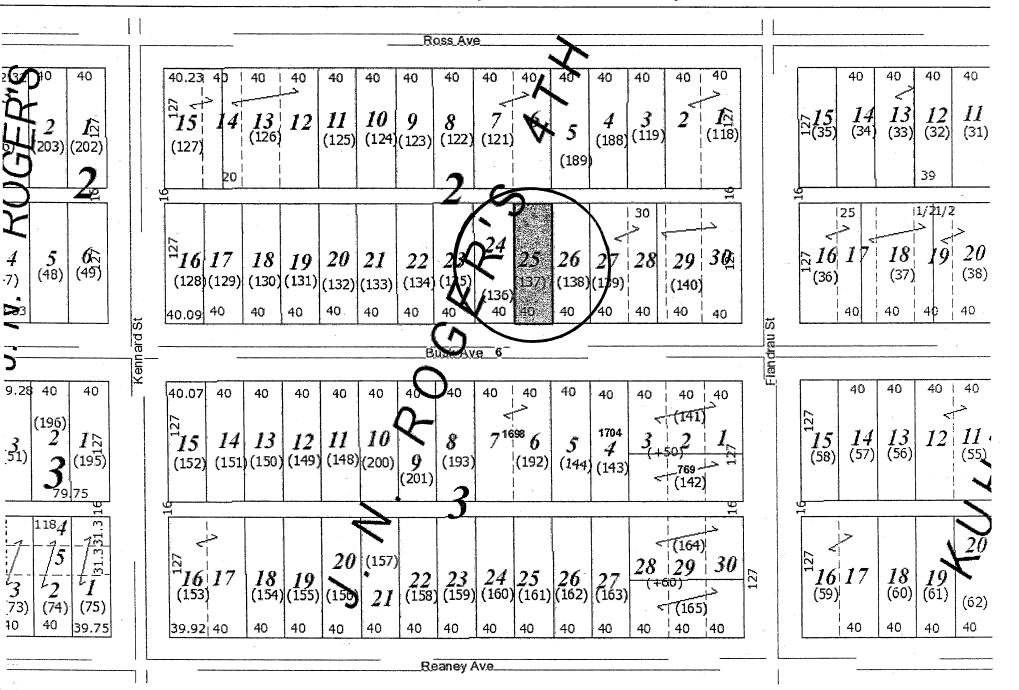
### CD 6 26-29-22-42-0160 2070 Manitou Avenue

42) (44) ksos (199) (40) (40) (47) (47) (47) (48) (49) (49) (49) (49) (49) (49) (49) (49	
$\begin{array}{c ccccccccccccccccccccccccccccccccccc$	11 12 13 14 15 16 17 (47) (48) (198) (199) (46) (47) (47) (48) (49) (49) (49) (49) (49) (49) (49) (49
$ \begin{array}{c ccccccccccccccccccccccccccccccccccc$	
$\begin{array}{cccccccccccccccccccccccccccccccccccc$	$\begin{array}{c ccccccccccccccccccccccccccccccccccc$
$\begin{array}{cccccccccccccccccccccccccccccccccccc$	123.04
$\begin{array}{c ccccccccccccccccccccccccccccccccccc$	$(187)_0$ $(5$
$\begin{array}{c ccccccccccccccccccccccccccccccccccc$	10 8 10 3 108 108 108 108 108 108 108 108 108 108
188 55 1023 1023 1023 1023 1023 1023 1023 1023	12 (189) (18
(170) to 1 (170) to 1 (163) (163) (128) to 22 (128) to 23 (128) to	1000 6 7 7 7 7 7 7 7 7 7 7 7 7 7 7 7 7 7
172) 09-31 5 5 (177) 17-1 (179) 18-31 5 (179) 18-31 5 (127) 20 5 6 (12	(170) to 1
	172) (3,1) (6,1) (127) (

#### CD 6 27-29-22-42-0130 1549 7th Street E



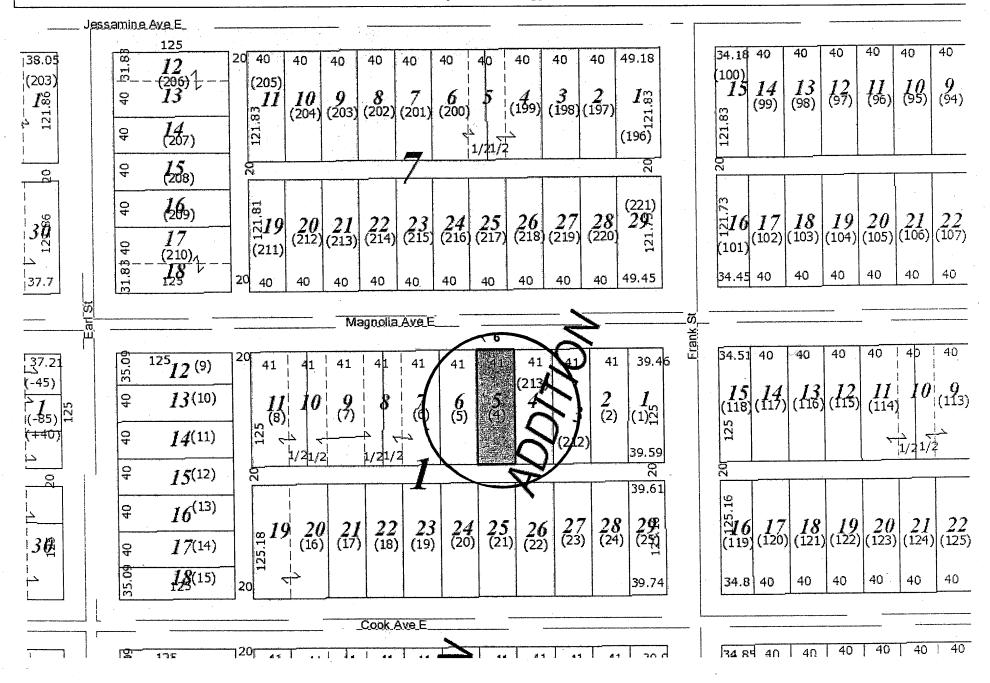
CD 6 27-29-22-44-0137 Between 1693-1701 Bush Avenue (1695 Bush Avenue)



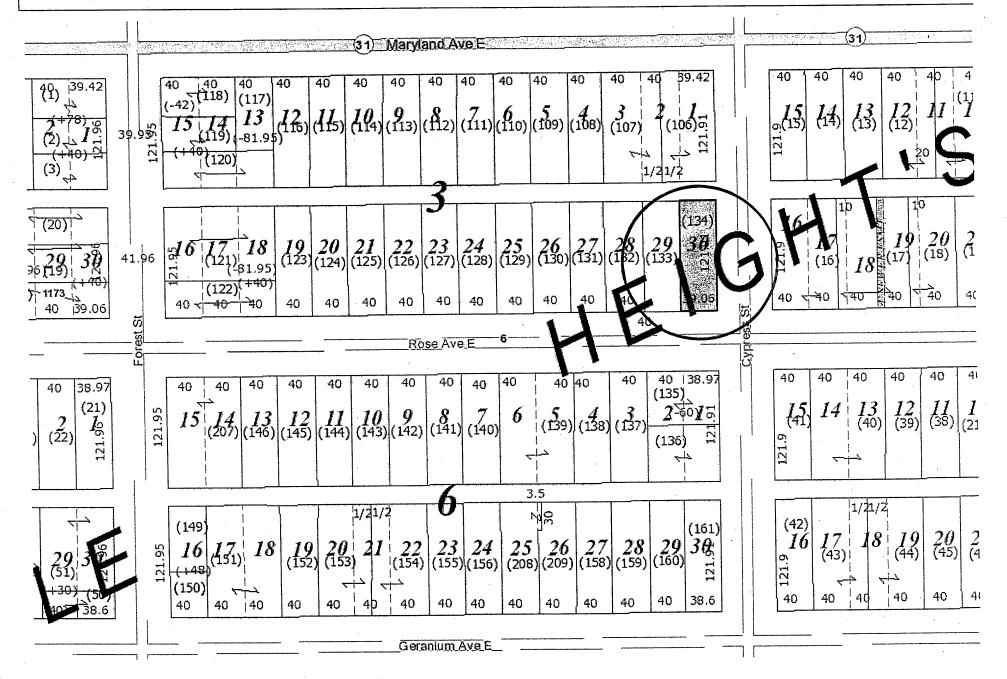
### CD 6 28-29-22-12-0186 1079 Jessamine Avenue E

	Rose Ave E	
	© 125 t 2(152) 20 40 40 40 40 40 40 40 40 40 40 48.52	33.52 40 40 40 40
10 40 38.97	0 125 to	
$\begin{array}{c c} 3 & 2 & I & 1 \\ 32) & (31) & 32 \end{array}$	$\begin{array}{ c c c c c c c c c c c c c c c c c c c$	$\begin{vmatrix} 15 & 14 & 13 & 12 & 11 \\ 2 & (42) & (41) & (40) & (39) \end{vmatrix}$
1 1	(151) (151) (150) (149) (148) (147) (140) (143) (143)	(42) (41) (40) (39)
(30)	\$\frac{14}{(155)}\$	
50	9 (156) 2 10 N	, , , , , , , , , , , , , , , , , , ,
(55)	0 16	12 14 19 29 c
28 29 (55) 53) (54) 30 53) (54)	1     170   20   21   22   23   24   25   26   27   28   29	10 10 19 29 (44) 18 19 (45)
53) (54) 87		(45)
10 40 38.6	20 40 40 40 40 40 40 40 40 40 48.79	
		40
	Geranium Ave E	
40 40 38.51		33.85 40 40 40 40 4
	$\begin{array}{ c c c c c c c c c c c c c c c c c c c$	272 71 73 69 68 (68)
38) (57) 18		
(56)	Q (181) (170) (170) (170)	121
	\$\\\\\\\\\\\\\\\\\\\\\\\\\\\\\\\\\\\\\	22
(80)		
(80) <(240)	9 $(183)$ $(183)$ $(195)$ $(195)$ $(195)$ $(195)$ $(195)$	m16 17 18 10 20
28   29   30	$\begin{array}{ c c c c c c c c c c c c c c c c c c c$	$\mathbb{E}^{16}$ $\mathbb{E}^{17}$ $\mathbb{E}^{18}$ $\mathbb{E}^{19}$ $\mathbb{E}^{19}$ $\mathbb{E}^{19}$ $\mathbb{E}^{19}$ $\mathbb{E}^{19}$
·   ! . = !		34.12 40 40 40 40 4
10 40 36.15	125 20 40 40 40 40 40 40 40 40 40 40 40 40 40	L
	Jessamine Ave E	
36	125	mand so lan lan lan la

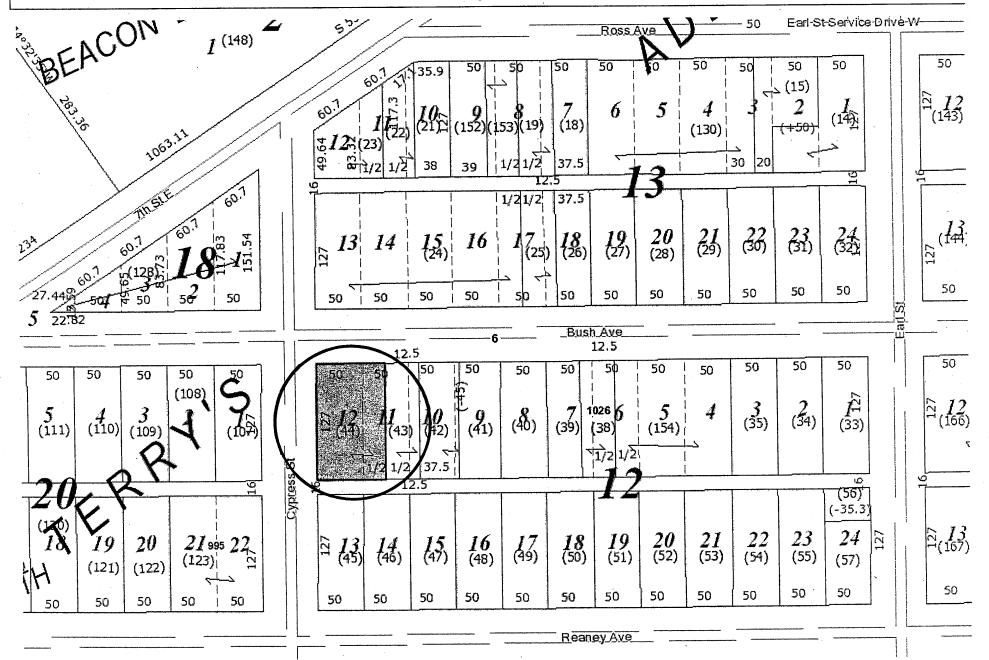
## CD 6 28-29-22-13-0004 Between 1096-1104 Magnolia Avenue E (1100 Magnolia Avenue E)



#### CD 6 28-29-22-21-0134 995 Rose Avenue E

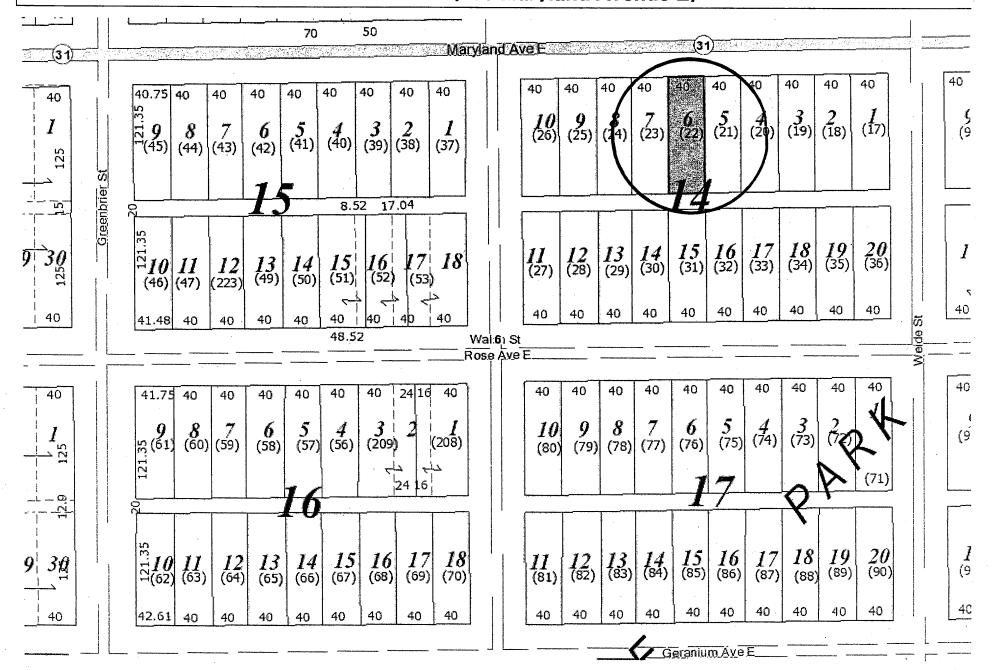


CD 6 28-29-22-34-0044 West of 1010 Bush Avenue (1004 Bush Avnue)

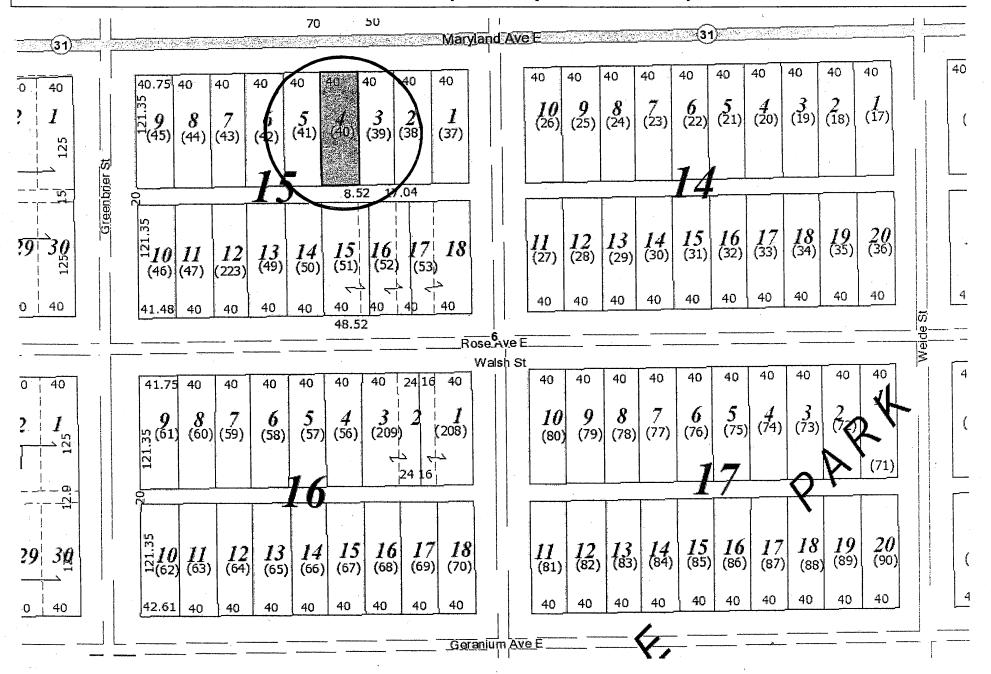


	Ross Ave
50   50   50   50   50	49.917 49.917 49.917 49.917 49.917 49.917 49.917 49.917 49.917 49.917 49.917 49.917 49.917
30 30 30 30 30 30	49.917 49.917 49.917 49.917 49.917 49.917 49.917
6 5 4 3 2 (131) (132) (131)	$\begin{array}{ c c c c c c c c c c c c c c c c c c c$
136) (135) (134) (133) (132) (134)	$\begin{bmatrix} 38 \\ 1 \end{bmatrix} \begin{bmatrix} 37 \\ 1 \end{bmatrix} \begin{bmatrix} 36 \\ 35 \end{bmatrix} \begin{bmatrix} 34 \\ 1 \end{bmatrix} \begin{bmatrix} 33 \\ 1 \end{bmatrix} \begin{bmatrix} 32 \\ 1 \end{bmatrix} \begin{bmatrix} 31 \\ 1 \end{bmatrix} \begin{bmatrix} 30 \\ 1 \end{bmatrix} \begin{bmatrix} 29 \\ 1 \end{bmatrix} \begin{bmatrix} 28 \\ 1 \end{bmatrix} \begin{bmatrix} 27 \\ 1 \end{bmatrix} \begin{bmatrix} 129 \\ 1 \end{bmatrix} \begin{bmatrix} 129 \\ 1 \end{bmatrix}$
	25 25 25 2
9	(210) 749.817 33 33.31 (139)
(155) 3	7793
fsh 25h 25h 22h 1	\$\frac{7}{1466}\frac{7}{143}\frac{7}{144}\frac{7}{145}\frac{7}{146}\frac{7}{148}\fr
(154) (154) (154)	
50 50 50 50 50 50	49.917 49.917 49.917 49.917 49.917 49.917 49.917 49.917 49.917 49.917 49.917 49.917 49.02
	Bush Ave 0
	고.54 50 49 를
50 50 50 50 50	
6 5 4 2 2 773 1	
$\begin{array}{c ccccccccccccccccccccccccccccccccccc$	$\begin{array}{c ccccccccccccccccccccccccccccccccccc$
4>	
	25.43 1.25
40	
$\begin{array}{c ccccccccccccccccccccccccccccccccccc$	
$\frac{19}{173}$ $(\frac{219}{173})$ $(\frac{217}{175})$ $(\frac{227}{176})$ $(\frac{237}{176})$ $(\frac{247}{176})$	$ \begin{array}{ c c c c c c c c c c c c c c c c c c c$
50 50 50 50 50	49 50 50 50 50 50 50 50 50 50 50 49 40
	Reaney Ave
	2

## CD 6 29-29-22-11-0022 Between 752-760 Maryland Avenue E (758 Maryland Avenue E)



## CD 6 29-29-22-11-0040 Between 718-728 Maryland Avenue E (722 Maryland Avenue E)



### CD 6 29-29-22-14-0007 785 Cook Avenue E

الــــــا	
40	40 40 40 40 40 40 40 40 40 40 40 40 40 4
(155)	$\begin{array}{ c c c c c c c c c c c c c c c c c c c$
	30 (207) <(-34)
18	11 12 13 14 15 16 17 18 19 20 10 11 12 13 14 15 16 17 18 19 (185) (186) (187) (188) (189) 10 11 (200) (201) (202) (203) (204) (203) (204) (205) (206) 20 10 (206)
40	$\frac{1}{100}$
-	A0   40   40   40   40   40   40   40
1	
40	40 40 40 40 40 40 40 40 40 40 40 40 40 4
<i>I</i> 22 (34)	$ \begin{array}{ c c c c c c c c c c c c c c c c c c c$
	100 1/21/2 th
18 (50)	$\begin{array}{ c c c c c c c c c c c c c c c c c c c$
40	26) (29) (29) (29) (40) 40 40 40 40 40 40 40 40 40 40 40 40 40
	Cook Ave E

