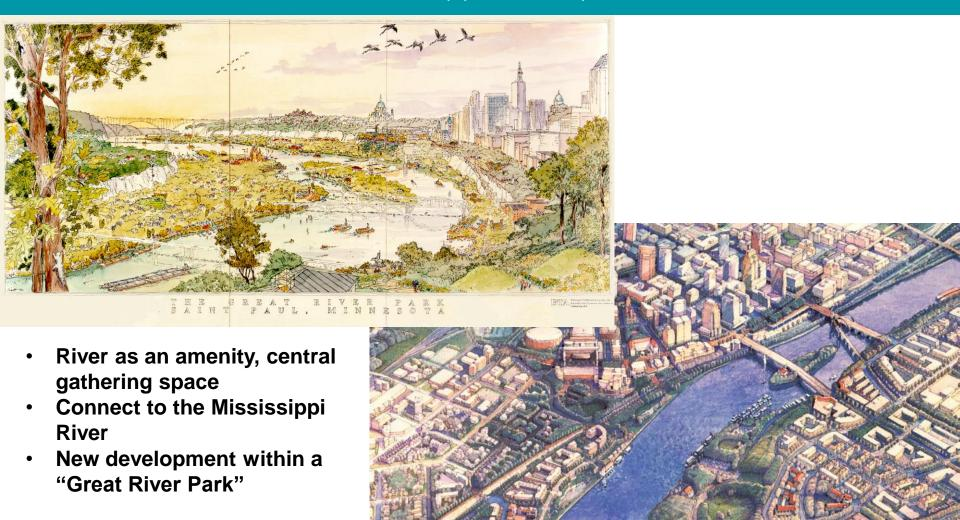
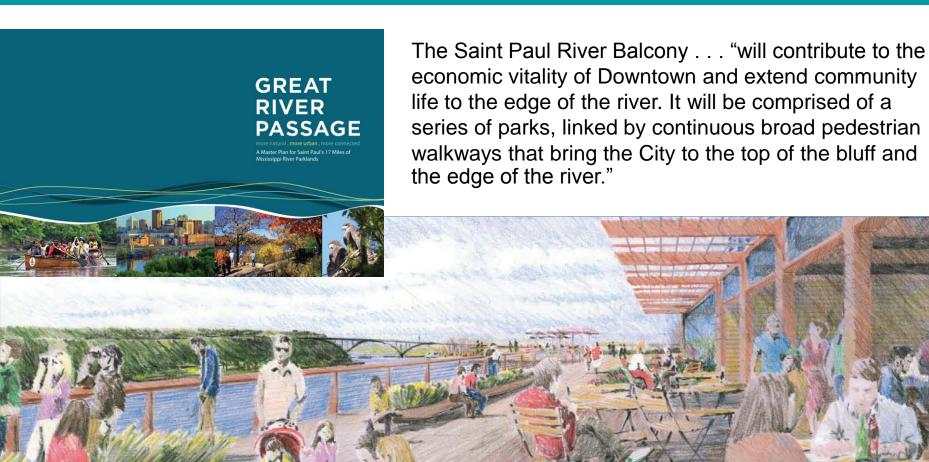
### Saint Paul River Balcony



#### Vision: Saint Paul on the Mississippi Development Framework



## Vision: Great River Passage Master Plan



## Saint Paul River Balcony: Master Plan Process

#### **Project Review Team**

The Project Review Team included representatives from:

- + City of Saint Paul Staff (PED, Parks, Public Works, HPC)
- + Ramsey County Staff (RCRRA, Property Management)
- + Saint Paul Design Center
- + CapitolRiver Council
- + Science Museum of Minnesota
- + Public Art Saint Paul
- + Exeter Group
- + District Energy

#### Meetings

Project Review Team Meetings
Design Team Workshops
Focus Topic Roundtables, and . . .

a well-attended Public Open House held at Saint Paul Union Depot - September 2015

#### History + Cultural Resources

- \* Downtown river bluff rises app. 100' above river at Wabasha
- \* Bluff face exposed between Wabasha and Robert; otherwise obscured by buildings and infrastructure
- \* 5 sub-contexts or themes
  - 1. The River Gateway to Saint Paul: Geology, Prehistory and the Landscape Architect and Artist
  - 2. The Bluff and Saint Paul's Pioneer Period: 1837-1862
  - 3. The Railroad Hub: 1862-1972
  - 4. Third Street Becomes Kellogg Boulevard: 1900-1940
  - 5. Tearing Down Downtown: Urban Renewal: 1955-1978
- \* Guidelines:
  - 1. Interpret bluff geology and history in future programming, public art .
  - 2. Avoid blocking views of exposed bluff; conserve existing sections
  - 3. Separate Balcony from historic buildings.

#### Precedent Research: Access + Connections

#### OLYMPIC PARK SEATTLE, WA

Designer: Weiss/Manfredi

Envisioned as a new urban model for sculpture parks, this project is to reconnect the urban core to the revitalized waterfront. located on Seattle's last undeveloped waterfront property - an industrial brownfield site sliced by train tracks and an arterial road. The design connects three separate sites with an uninterrupted Z-shaped "green" platform, descending forty feet from the city to the water, capitalizing on

The park consists of a 9-acre outdoor sculpture museum and beach. views of the skyline and Elliott Bay, and rising over existing infrastructure

- 1 Moseley Path Entrance
- The Valley
- Gates Amphitheater
- Mimi Gardner Gates Bridge









## Precedent Research : Parks + Trails + Open Space

THE CITYDECK GREEN BAY, WI Designer: STOSS

- Shopko Landing Extending toward Walnut Street
- 2 CityDeck Riverfront Boardwalk
- 3 Open Programming Runs Consistently Throughout the Site







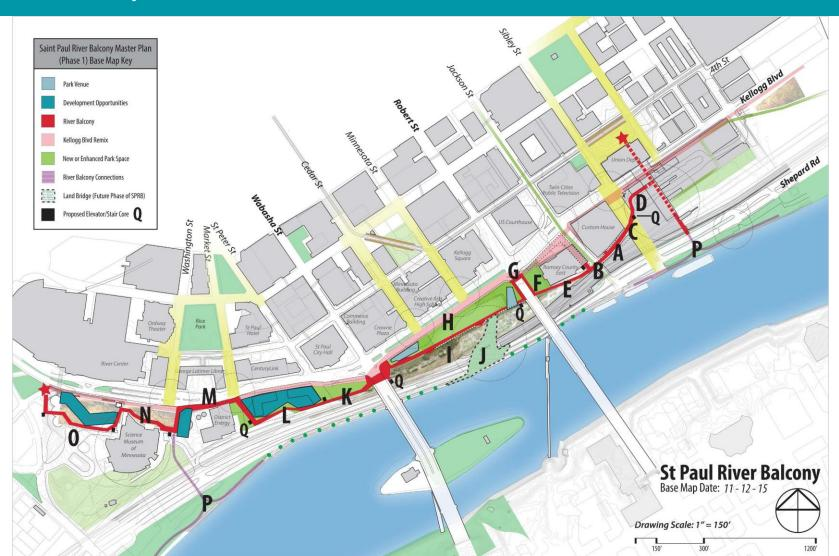
#### Study Area: Assets + Destinations



#### River Balcony Master Plan: General Design Principles



# River Balcony Master Plan



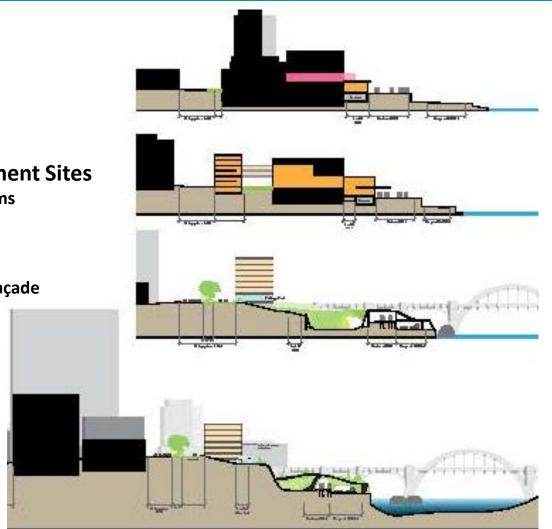
## Design Guidelines

#### **Public Realm**

- \* Identity
- \* Materials
- \* Pedestrian Amenities
- \* Landscaping

#### **Adjacent Private Development Sites**

- \* Sustainability and District Systems
- \* Site Development
- \* Landscaping
- \* Lighting
- \* Building Form, Placement and Façade
- \* Historic Preservation
- \* Furnishings
- \* Views



## Saint Paul River Balcony: Next Steps



## Saint Paul River Balcony: Contact Information

