#### **Cleveland Avenue Summary of Engineering Recommendations:**

#### **APPENDIX**

a. Project Map – Existing and Proposed Parking Conditions



#### Cleveland Avenue Bicycle Lanes: Existing & Planned Parking Conditions Page 1 of 6

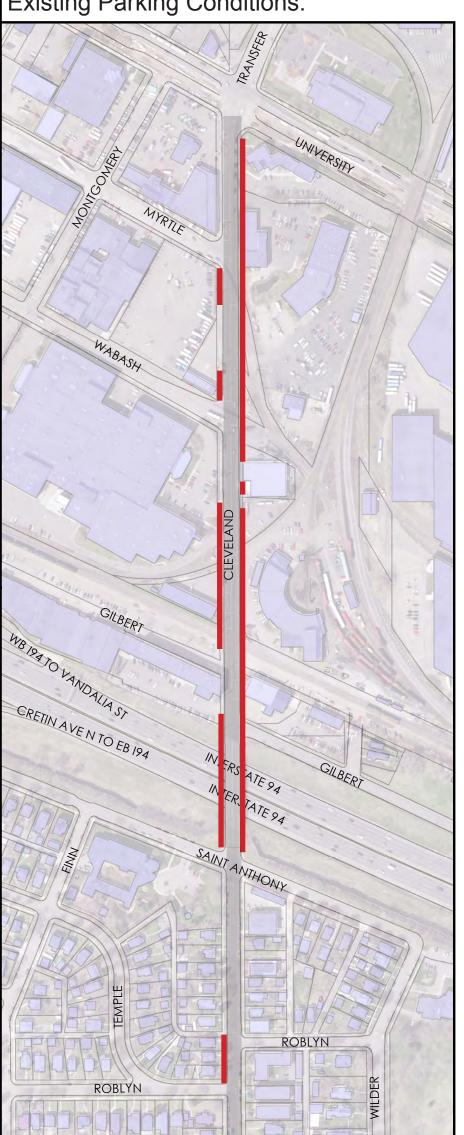
Legend .....

No Parking Time-Limited Parking Permit Parking

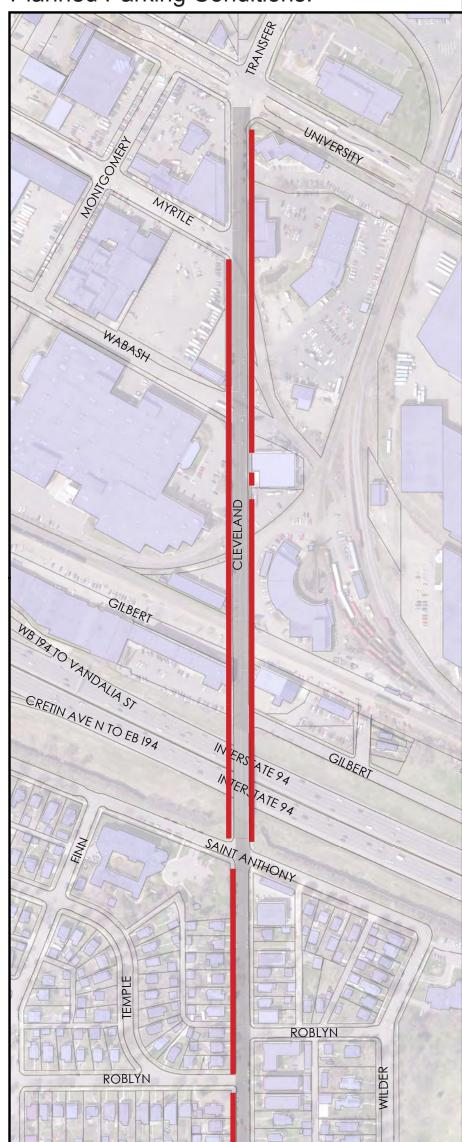


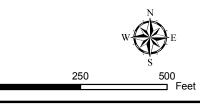
**Parking Mitigation** Strategy

#### **Existing Parking Conditions:**



#### Planned Parking Conditions:







# Cleveland Avenue Bicycle Lanes: Existing & Planned Parking Conditions

Page 2 of 6





Time-Limited Parking
Permit Parking



.....

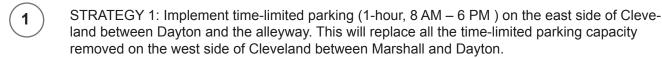
Parking Mitigation Strategy

No Parking

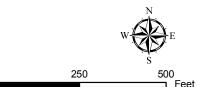
## **Existing Parking Conditions:** ROBLYN ROBLYN MERRIAM CARROLL CARROLL **IGLEHART** MARSHALL Permit Parking **Permit Parking** Area 17 Area 16 **Permit Parking** Area 18

#### Planned Parking Conditions:





STRATEGY 2: Allow time-limited parking (2-hour, 8 AM - 8 PM, Monday - Friday), in addition to existing permit parking, on the north and south sides of Laurel Avenue extending 85' east from Cleveland Avenue





#### Cleveland Avenue Bicycle Lanes: **Existing & Planned Parking Conditions** Page 3 of 6

Legend

No Parking Time-Limited Parking

#

......

Permit Parking **Parking Mitigation** Strategy

#### **Existing Parking Conditions:**

### LAUREL LAUREL Permit Parking Area 18 ASHLAND

Permit Parking Area 20

PORTLAND 

SUMMIT

SUMMIT

Area 22 **Permit Parking** Area 21 GOODRICH mannamanan manamanan manamanan manaman manaman manaman manaman manaman manaman manaman manaman manaman manaman

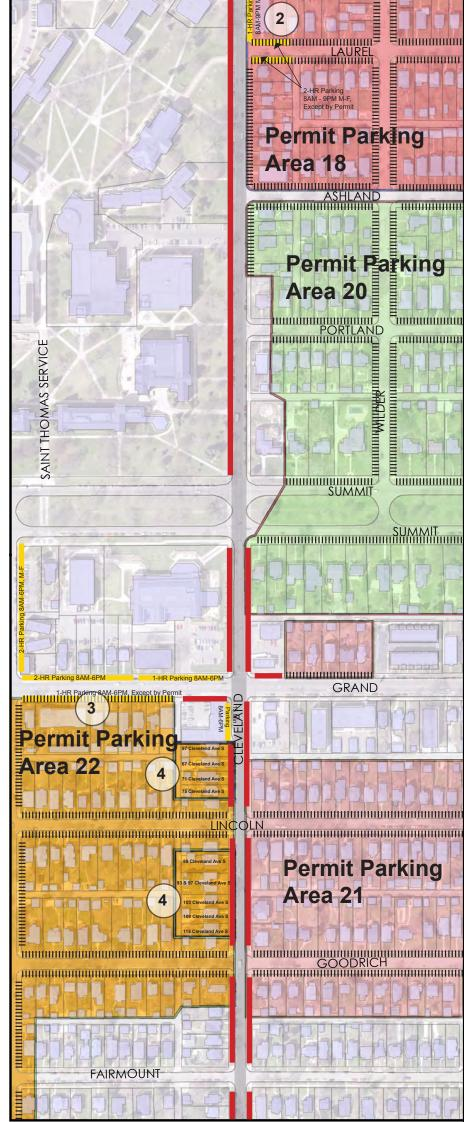
Permit Parking

FAIRMOUNT

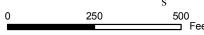
STRATEGY 3: Allow time-limited parking (1-hour, 8 AM – 6 PM), in addition to existing permit 3 parking, along the south side of Grand Avenue between Finn Street and Cleveland Avenue.

STRATEGY 4: Amend Permit Parking Area 22 to include the following Cleveland Avenue addresses: 57, 67, 71, 75, 89, 93, 97, 103, 109, & 115 Cleveland Avenue S











# Cleveland Avenue Bicycle Lanes: Existing & Planned Parking Conditions

Page 4 of 6





No Parking
Time-Limited Parking
Permit Parking

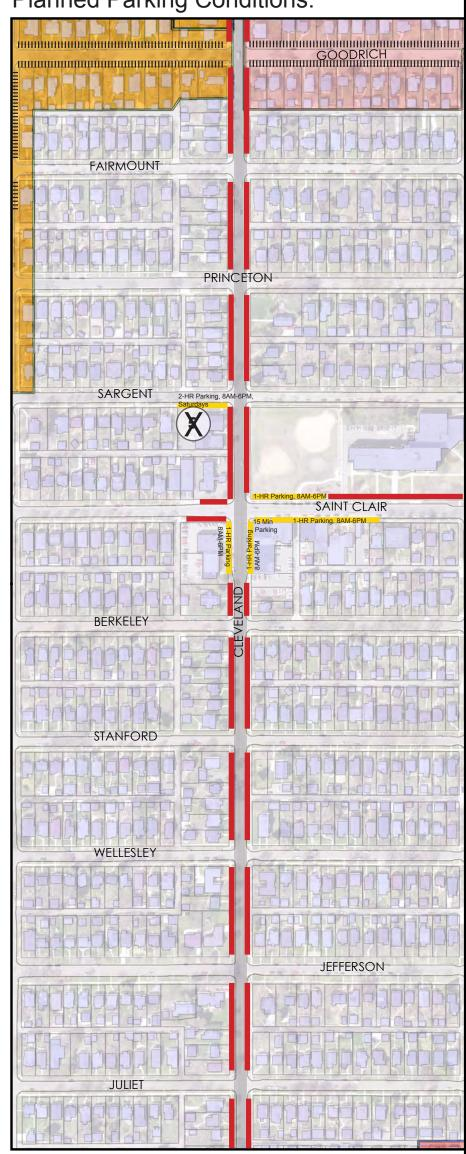


.....

Parking Mitigation Strategy



#### Planned Parking Conditions:





STRATEGY 5: Allow time-limited parking signs (2 Hour Parking, 8AM - 6PM, Saturdays) along the south side of Sargent Avenue from Cleveland west to the Synagogue property line during Saturdays.

Strategy 5 to allow time limited parking on the south side of Sargent Avenue is no longer being pursued.



250 500 Fee



#### Cleveland Avenue Bicycle Lanes: Existing & Planned Parking Conditions Page 5 of 6

Legend .....

No Parking Time-Limited Parking



**Parking Mitigation** Strategy

Permit Parking

# **Existing Parking Conditions: JEFFERSON** PALACE ONUL WATSON HARTFORD BAYARD BAYARD

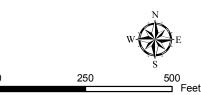
#### Planned Parking Conditions:



STRATEGY 6: Construct a half-block parking bay with time-limited parking (1 Hour Parking, 8AM -6PM) on the west side of Cleveland Ave, extending from Palace Ave south to the alleyway.

STRATEGY 7: Construct a half-block parking bay with time-limited parking (1 Hour Parking, 8AM -6PM) on the east side of Cleveland Ave, extending from Randolph Ave north to the alleyway.

STRATEGY 8: Create new time-limited parking capacity (1-hour 8 AM – 6 PM) on the south side of Randolph Avenue for 85' east of Cleveland Avenue.





#### Cleveland Avenue Bicycle Lanes: Existing & Planned Parking Conditions Page 6 of 6

Legend

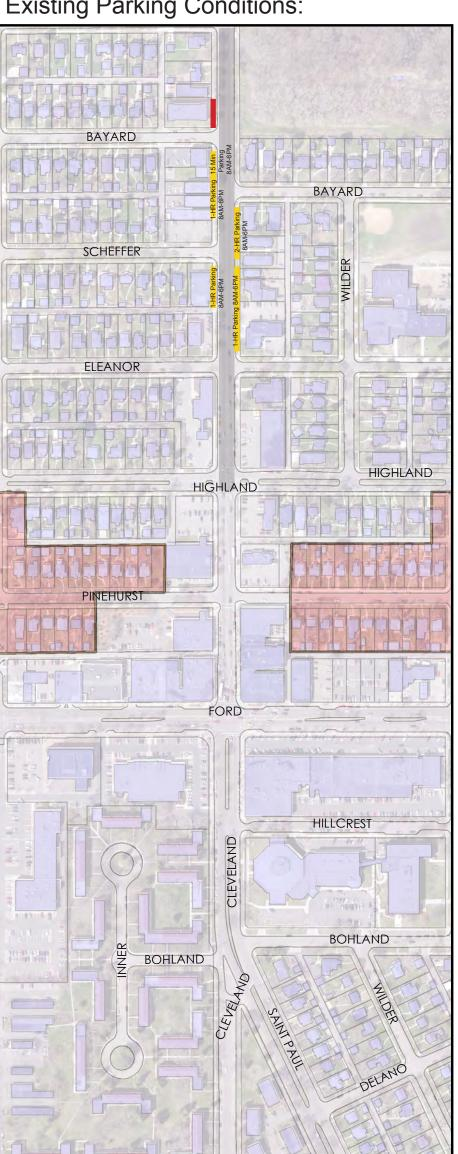
No Parking Time-Limited Parking Permit Parking



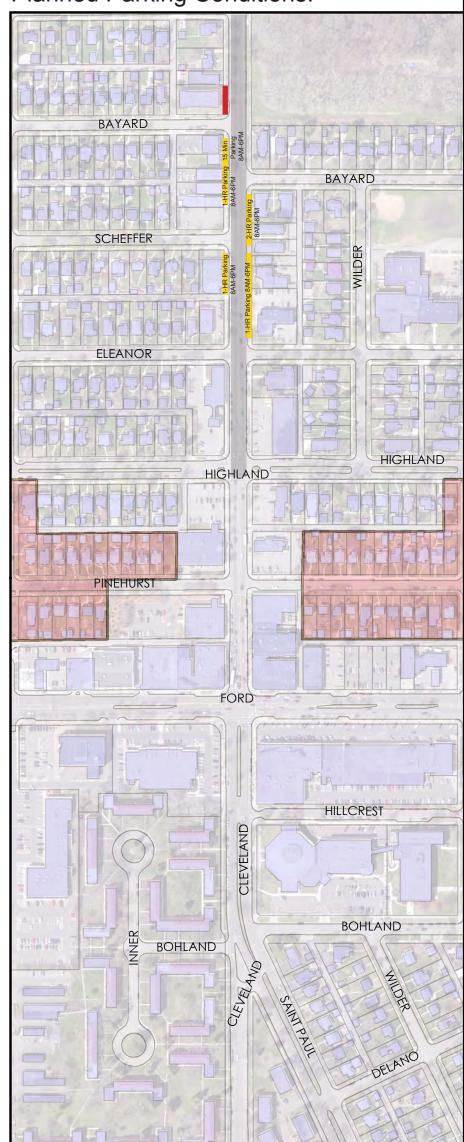
.....

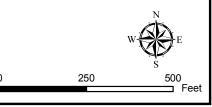
**Parking Mitigation** Strategy

#### **Existing Parking Conditions:**



#### Planned Parking Conditions:



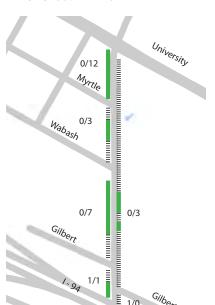


#### **APPENDIX**

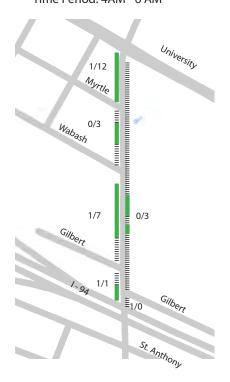
b. Parking Survey Data (University Avenue to Randolph Avenue)

#### Cleveland Ave Parking Counts (University to St. Anthony) Weekday Early Morning (4 AM - 6 AM)

Date: Tuesday, September 29 Time Period: 4AM - 6 AM

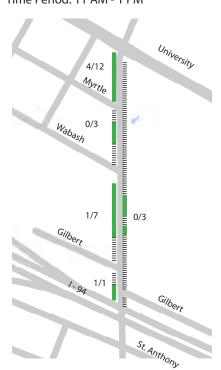


Date: Tuesday, October 13 Time Period: 4AM - 6 AM



#### Cleveland Ave Parking Counts (University to St. Anthony) Weekday Midday (11 AM - 1 PM)

Date: Tuesday, September 29 Time Period: 11 AM - 1 PM



Date: Tuesday, October 13 Time Period: 11 AM - 1 PM



#### Legend

**Observed Parking Utilization** 

Signed "No Parking"

0 - 49%

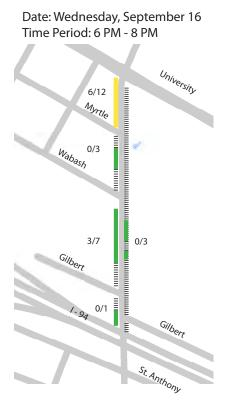
50 - 74%

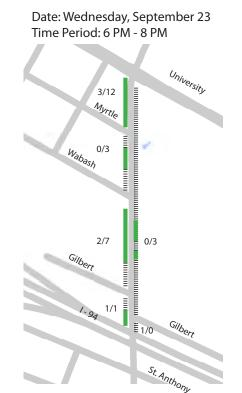
75 - 100+%

Example: 8/11 =

Observed Parked Cars / Estimated Legal Parking Capacity

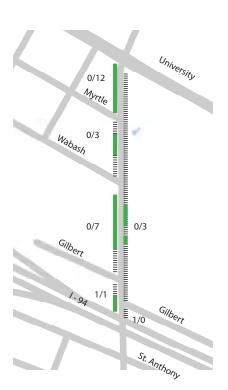
#### Cleveland Ave Parking Counts (University to St. Anthony) Weekday Evening (6 PM - 8 PM)



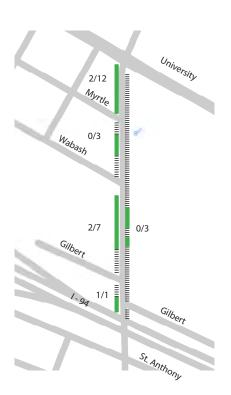


#### Cleveland Ave Parking Counts (St. Anthony to Summit) Saturday Midday (11 AM - 1 PM)

Date: Saturday, September 26 Time Period: 11 AM - 1 PM



Date:Saturday, October 10 Time Period: 11 AM - 1 PM



#### Legend

Observed Parking Utilization

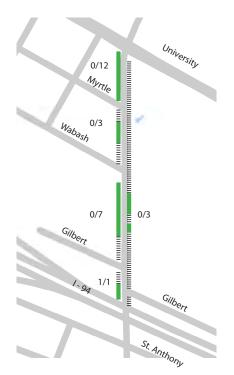


Example: 8/11 =

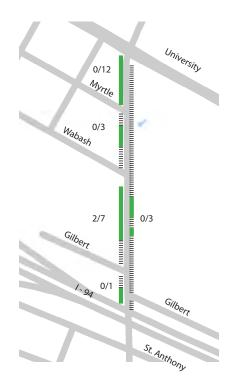
Observed Parked Cars / Estimated Legal Parking Capacity

#### Cleveland Ave Parking Counts (St. Anthony to Summit) Saturday Evening (6 PM - 8 PM)

Date: Saturday, September 26 Time Period: 6 PM - 8 PM



Date:Saturday, October 10 Time Period: 6 PM - 8 PM



#### Legend

Observed Parking Utilization

Signed "No Parking"

0 - 49%

50 - 74%

75 - 100+%

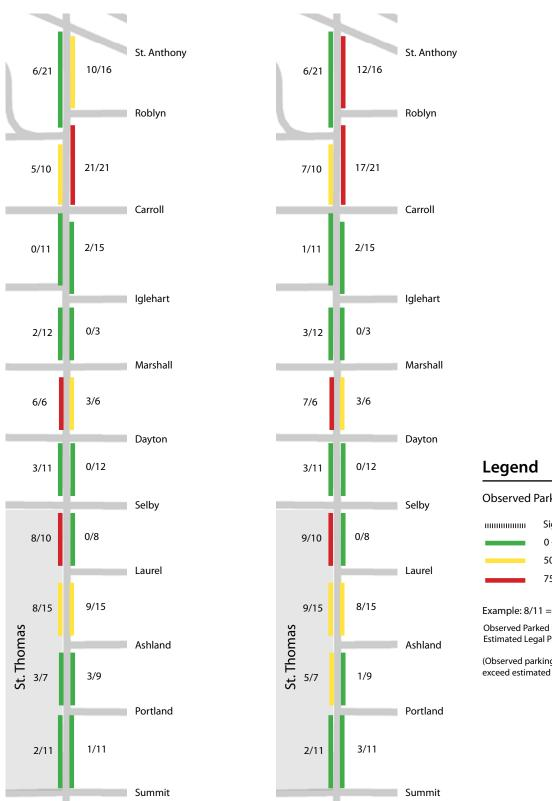
Example: 8/11 =

Observed Parked Cars / Estimated Legal Parking Capacity

#### **Cleveland Ave Parking Counts (St. Anthony to Summit)** Weekday Early Morning (4 AM - 6 AM)

Date: Tuesday, September 29 Time Period: 4AM - 6 AM

Date: Tuesday, October 13 Time Period: 4AM - 6 AM



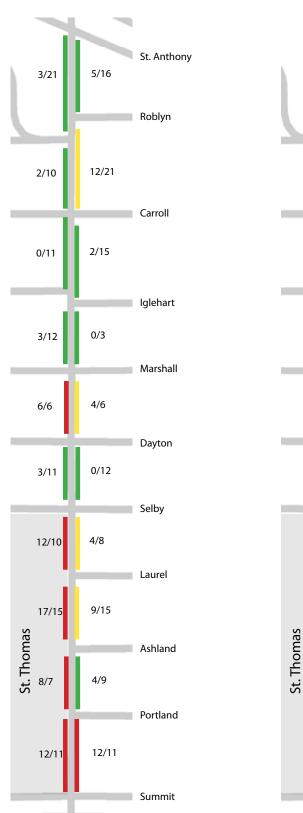
**Observed Parking Utilization** 

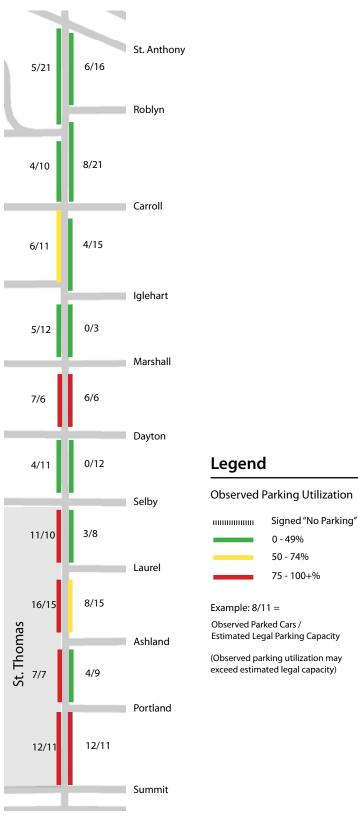
Signed "No Parking" ..... 0 - 49% 50 - 74% 75 - 100+%

Observed Parked Cars / **Estimated Legal Parking Capacity** 

#### Cleveland Ave Parking Counts (St. Anthony to Summit) Weekday Midday (11 AM - 1 PM)

Date: Tuesday, September 29 Time Period: 11 AM - 1 PM Date: Tuesday, October 13 Time Period: 11 AM - 1 PM





#### Cleveland Ave Parking Counts (St. Anthony to Summit) Weekday Evening (6 PM - 8 PM)

Date: Wednesday, September 16 Time Period: 6 PM - 8 PM Date: Wednesday, September 23 Time Period: 6 PM - 8 PM



#### Legend

**Observed Parking Utilization** 

Signed "No Parking"

0 - 49%

50 - 74%

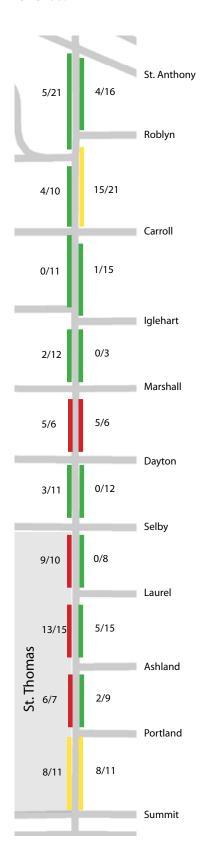
75 - 100+%

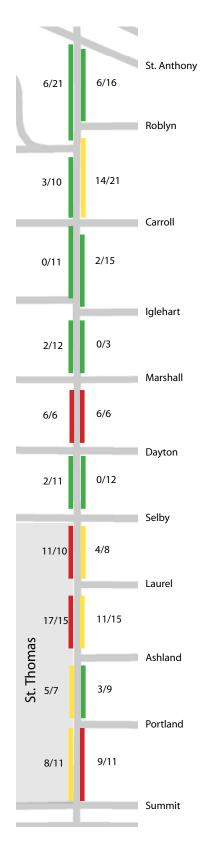
Example: 8/11 =

Observed Parked Cars / Estimated Legal Parking Capacity

#### Cleveland Ave Parking Counts (St. Anthony to Summit) Saturday Midday (11 AM - 1 PM)

Date: Saturday, September 26 Time Period: 11 AM - 1 PM Date:Saturday, October 10 Time Period: 11 AM - 1 PM





# Observed Parking Utilization Signed "No Parking"

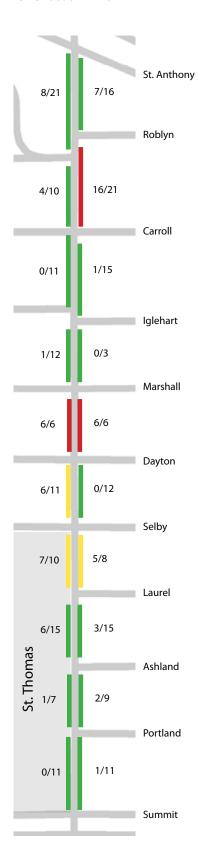
0 - 49% 50 - 74% 75 - 100+%

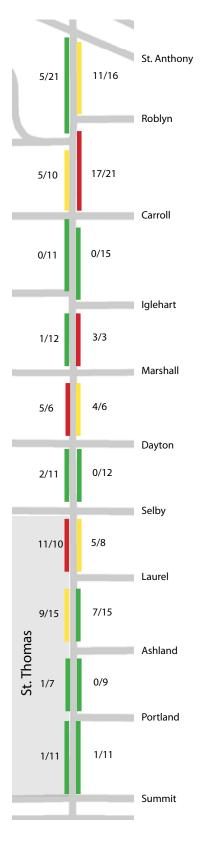
Example: 8/11 =

Observed Parked Cars /
Estimated Legal Parking Capacity

#### Cleveland Ave Parking Counts (St. Anthony to Summit) Saturday Evening (6 PM - 8 PM)


Date: Saturday, September 26 Time Period: 6 PM - 8 PM Date:Saturday, October 10 Time Period: 6 PM - 8 PM



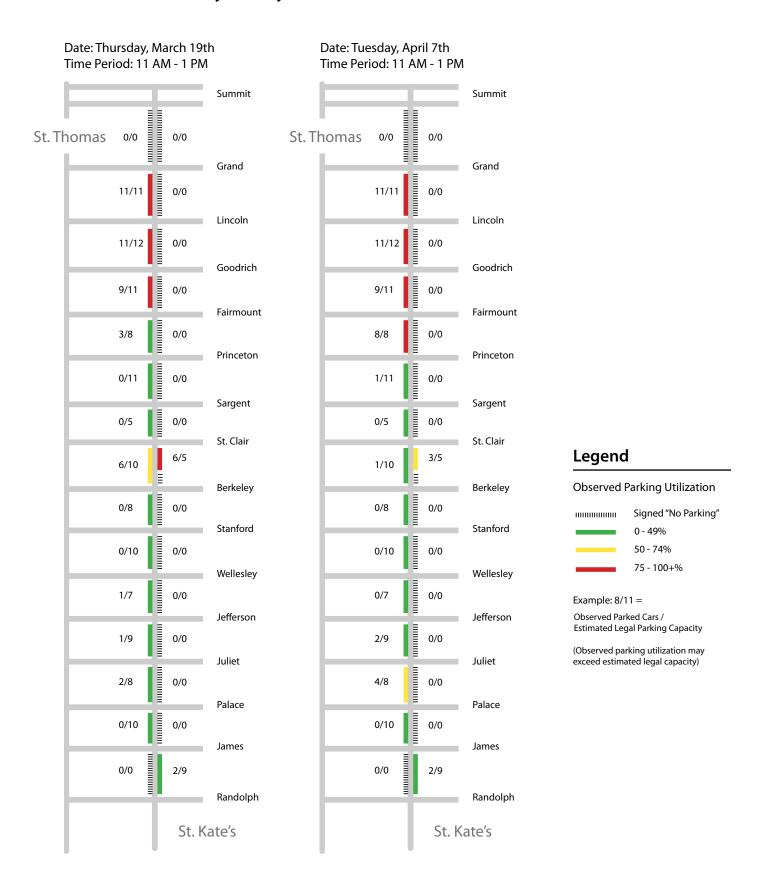


# Legend Observed Parking Utilization Signed "No Parking" 0 - 49% 50 - 74% 75 - 100+% Example: 8/11 = Observed Parked Cars / Estimated Legal Parking Capacity (Observed parking utilization may exceed estimated legal capacity)


#### Cleveland Ave Parking Counts Weekday early morning (4 AM - 6 AM)




#### Cleveland Ave Parking Counts Weekday Midday (11 AM - 1 PM)



#### Cleveland Ave Parking Counts Weekday Evening (6 PM - 8 PM)



#### Cleveland Ave Parking Counts Saturday Midday (11 AM - 1 PM) & Evening (6 PM - 8 PM)



#### **APPENDIX**

c. Cleveland at Myrtle Railroad Crossing Concept

