PARKING // POSSIBILITIES

Residential & Business Survey Results December 2014



Contents

Executive Summary	2
Introduction	
Outreach Process	
Summary of Results	9
Appendix A: Business and Residential Survey Tools	21
Appendix B: Business Survey Data Tables	32
Appendix C: Residential Survey Data Tables	47
Appendix D: Zip Code Area Maps	85

Executive Summary

This report summarizes the results of two surveys of businesses and residents near University Avenue conducted by Parking Possibilities in the fall of 2014. A separate technical study was conducted to assess the feasibility of adding parking back to University Avenue. The findings of the technical study are not discussed in this report.

Background

Parking Possibilities is a community conversation that broadens the discussion from traffic congestion to a discussion about balancing the quality of living, working and traveling on University Avenue (along the METRO Green Line) to ensure a successful commercial corridor surrounded by strong neighborhoods.

University Avenue currently has two driving lanes in each direction, for a total of four driving lanes. Parking Possibilities asked residents and businesses in each segment of the corridor whether one lane in each direction should be used for parking instead. The geographic area of focus for Parking Possibilities is University Avenue, between Arthur Avenue in Minneapolis and Marion Street in St. Paul.

Parking Possibilities is funded by BCBS Foundation, the Central Corridor Funders Collaborative, and the City of St. Paul.

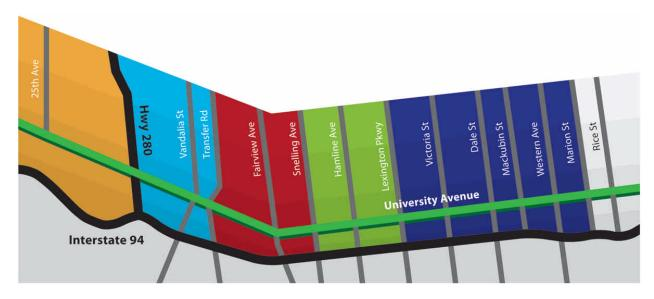


Figure 1 Parking Possibilities Study Corridor

Outreach Process

The outreach goals for Parking Possibilities were to increase awareness and to gather input from University Avenue businesses and residents about the proposal to add on-street parking to University Avenue. Outreach partners included district councils, neighborhood associations, community development organizations, and business groups in the University Avenue area. These partners promoted the two surveys to over 31,000 people that live, work, and frequent the area.

Results

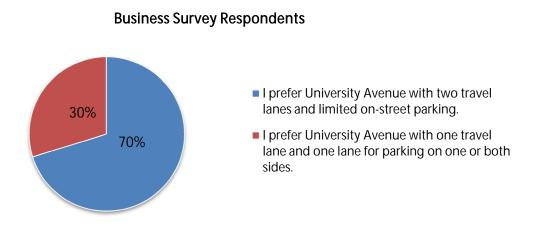
A total of 64 business surveys and 1,196 residential surveys were completed. Both surveys were administered between October 14 and November 24, 2014.

Business Survey

Outreach efforts were successful in reaching businesses located on University Avenue. Seventy-two percent (72%) of business respondents are located on University Avenue, while another twenty percent (20%) of business respondents are located near University Avenue. For the most part, the businesses participating in this survey represent the interests and concerns of small businesses, though medium and large businesses were also significant contributors. Participating businesses represent a range of business types: office (31%), retail/services (28%), warehouse/industrial (9%), restaurant (8%), and other (15%).

On the primary question of whether business survey respondents would support adding more onstreet parking to University Avenue, 70 percent of businesses answered that they would prefer "University Avenue with two travel lanes and limited on-street parking." Thirty percent (29%) of respondents agreed that the loss of on-street parking negatively impacts their business. A majority (54%) agreed that increasing the amount of time it takes to drive on University Avenue would harm their business. Business respondents were unsure whether they would relocate due to driving time or parking issues. These results were consistent across business type, size and location.

Figure 2



Residential Survey

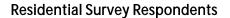
Seventy-eight percent (78%) of residential respondents are located within the study corridor, with approximately 80 percent of these responses coming from the city of St. Paul. Almost fifty percent of all responses (48%) came from one zip code alone, 55104 in St. Paul. These results are consistent with the identified study corridor and sub-areas targeted for residential outreach. The remaining twenty-two percent (22%) on residential respondents from outside the study corridor represent frequent

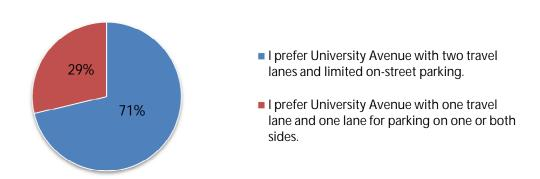
visitors to University Avenue and are likely employees of University Avenue businesses or live in a nearby neighborhood.

Nearly all residential respondents own a vehicle (93%), and most own their home (69%). Fifteen percent of participating residents rely on street parking (15%), while another forty-seven percent (47%) rely on a combination of street and private parking. Outreach efforts were successful in reaching residents who appear to rely on street parking frequently, but outreach efforts were less successful in reaching residents who rely on modes of travel besides driving.

On the primary question of whether residential survey respondents would support adding more onstreet parking to University Avenue, seventy-one percent (71%) of residents answered that they would prefer "University Avenue with two travel lanes and limited on-street parking." When asked how they would prioritize improvements to University Avenue, a majority assigned the highest priority ranking to "safe walking conditions." In a follow-up question asking respondents to identify their single top priority for University Avenue, a majority answered, "Fastest possible travel time for cars, buses and delivery vehicles."

Figure 3





Next Steps

A final report will be shared with the City of St. Paul, the City of Minneapolis, Ramsey County, Hennepin County, Metro Transit and the MN Department of Transportation. The final report will also be made available to the public via ParkingPossibilitiesMSP.com.

Introduction

This report summarizes the results of two surveys of businesses and residents near University Avenue conducted by Parking Possibilities in the fall of 2014. A separate technical study was conducted to assess the feasibility of adding parking back to University Avenue. The findings of the technical study are not discussed in this report.

What is Parking Possibilities?

Parking Possibilities is a community conversation that broadens the discussion from traffic congestion to a discussion about balancing the quality of living, working and traveling on University Avenue (along the METRO Green Line) to ensure a successful commercial corridor surrounded by strong neighborhoods.

University Avenue currently has two driving lanes in each direction, for a total of four driving lanes. Parking Possibilities asked residents and businesses in each segment of the corridor whether one lane in each direction should be used for parking instead. The area of focus for Parking Possibilities is University Avenue between Arthur Avenue in Minneapolis to Marion Street in St. Paul.

Parking Possibilities is funded by BCBS Foundation, the Central Corridor Funders Collaborative, and the City of St. Paul.

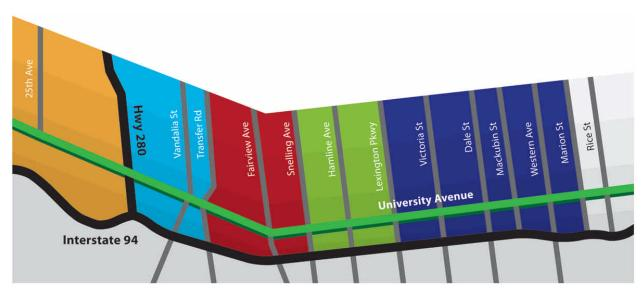


Figure 4 Parking Possibilities Study Corridor

Why Now?

Several factors influenced the decision to engage businesses and residents near University Avenue. Light rail construction removed 85% of parking on University Avenue. Automobile traffic on University Avenue has not returned to pre-construction levels. Businesses along University Avenue continue to ask whether they can survive. The Green Line light rail opened for service on June 14, 2014, changing the dynamic of how people travel to destinations on University Avenue.

What Questions Were Asked?

What is the best parking solution for residents, visitors, and businesses of all types to strike the right balance along University Avenue?

How do we prioritize, given the pros and cons of adding parking back to segments of University Avenue?

What Changes Were Considered?

Parking Possibilities identified three potential changes to University Avenue that would be considered through community engagement and technical analysis:

- Add parking spaces using paint, signs and meters.
- Add all day parking, or parking only during certain time periods, such as in the evenings or during non-rush hour periods.
- Do nothing at all. The community could decide that the existing road design works best.

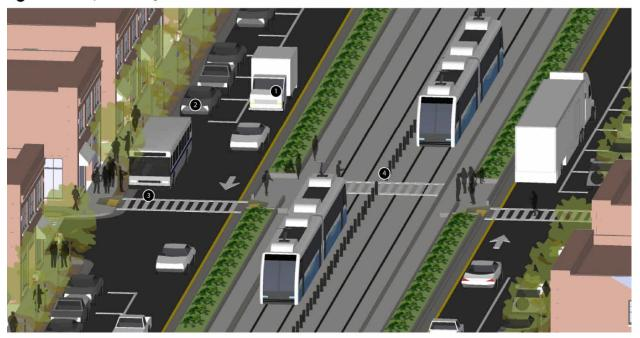
Figure 5



Figure 6

University Avenue Minor Intersection | Proposed Conditions

- Proposed single travel lane in each direction
- 2 Proposed on-street parking
- 3 Bus pull out, no parking
- 4 Maintain mid-block pedestrian crossing access



What Changes Were Not Considered?

Parking Possibilities further set parameters on the discussion by identifying changes that would not be analyzed:

- "One size fits all" options
- Sidewalk reconstruction
- Moving bus shelters
- Road construction

How Will Findings Be Shared?

A final report of all that is learned will be presented to the Parking Possibilities Advisory Committee and be made available to the public via ParkingPossibilitiesMSP.com.

The final report will be shared with the City of St. Paul, the City of Minneapolis, Ramsey County, Hennepin County, Metro Transit and the MN Department of Transportation.

Outreach Process

The outreach goals for Parking Possibilities were to increase awareness and to gather input from University Avenue businesses and residents on the proposal to add on-street parking to University Avenue. Outreach efforts were targeted to an area stretching one-mile north and south of University Avenue.

The Parking Possibilities Technical and Advisory Committees provided guidance on outreach plans and survey design. Parking Possibilities also partnered with District Councils, neighborhood associations, community development organizations, and business associations in the University Avenue area to promote the business and residential surveys. Outreach tactics included distribution of an educational piece about Parking Possibilities, as well as financial and technical support for project partners in helping them promote and distribute the business and residential surveys.

Business Community Outreach

Bywater Business Solutions worked with the Midway Chamber of Commerce, Asian Economic Development Association (AEDA), and other business community partners to promote the survey to businesses located along University Avenue.

Residential Community Outreach

Richardson, Richter & Associates, Inc. (RRA) contracted with Hamline Midway Coalition, St. Anthony Park Community Council, and Union Park District Council from August to November 2014 to provide community outreach work for Parking Possibilities. Residents living in these neighborhoods were included in outreach activities conducted by these three District Councils. District Council staff and committee members also provided input on residential survey questions and promotional materials.

In-person outreach tactics included distribution of educational materials at meetings and events to raise awareness about Parking Possibilities. Promotional door-hangers were also distributed to households and businesses located within three blocks of University Avenue (within District Council boundaries).

In addition to these in-person outreach tactics, each District Council publicized the surveys and linked to the project website via e-newsletters, social media pages, and their website. Promotional postcards were mailed to households and businesses throughout the entire study corridor.

Residential Outreach Outcomes

The combined outreach efforts of the District Councils resulted in publicity of Parking Possibilities and the two surveys to over 31,000 people. In addition, promotional postcards were mailed to 9,696 households and businesses.

Summary of Results

A total of 64 business surveys and 1,196 residential surveys were completed. Both surveys were administered between October 14 and November 24, 2014. Detailed data tables for both surveys are found in Appendix B and Appendix C.

For both surveys, the results are not statistically valid and should not be understood as representative of the views of the entire corridor. These survey results represent the preferences of the individual businesses and residents that chose to participate in this survey.

The intent of this report is to provide insight on how residents and businesses may react to a specific proposal to change the configuration of University Avenue travel lanes in order to add on-street parking in one or more locations.

Business Survey Results

Outreach efforts were successful in reaching businesses located on University Avenue. Seventy-two percent (72%) of business respondents are located on University Avenue, while another twenty percent (20%) of business respondents are located near University Avenue. For the most part, the businesses participating in this survey represent the interests and concerns of small businesses, though medium and large businesses were also significant contributors. Participating businesses represent a range of business types: office (31%), retail/services (28%), warehouse/industrial (9%), restaurant (8%), and other (15%). A close majority of business respondents lease their space (57%), and more than 40 percent have between one and five employees. The vast majority of these businesses are primarily active during the day (6:00 a.m. to 7:00 p.m.), with about twenty percent active after 7:00 p.m.

Characteristics of Business Survey Respondents

Table 1

Business Type (N=64)	Number	Percent
Office	20	31%
Other	15	23%
Restaurant	5	8%
Retail/Services	18	28%
Warehouse/Industrial	6	9%
Own/Lease (N=63)		
Lease	36	57%
Own	27	43%
Number of Employees (N=63)		
1-5	28	44%
6-20	17	27%
21-50	7	11%
50+	11	17%
Location (N=64)		
On University Avenue	46	72%
Near University Avenue	13	20%
Unidentified	5	8%

Business respondents reported that customers and employees use a variety of travel modes to get to their business, including car, bus, light rail, walking, and bicycling. Nearly eighty percent (79%) believe that the majority of their customers travel by car, with thirteen percent (13%) reporting that the majority of their customers use other modes of travel.

Q7. Do most of your customers travel by car to get to your business?

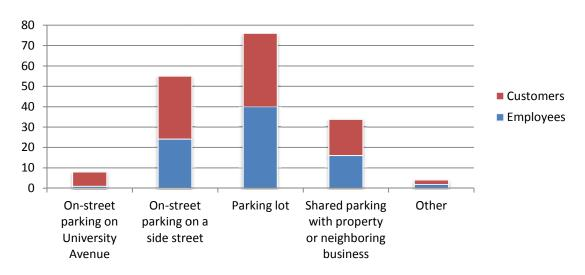
Table 2

	Number	Percent
Yes	48	79%
No	8	13%
Don't Know	5	8%

Across all respondents, businesses report providing a variety of parking options for employees and customers. A majority of businesses feel they provide an adequate amount of off-street parking for customers and employees (55%). Forty-five percent (45%) reported that their customers use on-street parking available on nearby streets. One business reported employees using University Avenue for parking, and seven businesses reported that customers use University Avenue for parking.

Figure 7

Q9. Where do your employees and customers park?

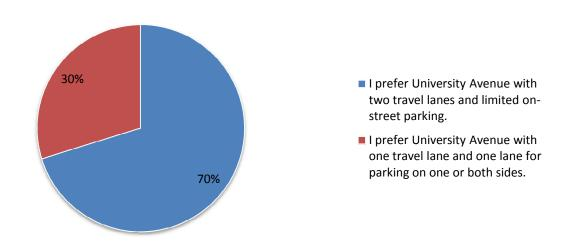


Ninety percent (90%) of business respondents receive deliveries at their location, with a third (33%) observing that delivery trucks park on University Avenue to access their business. The average business respondent receives between one and three (1-3) deliveries per day.

Business respondents expressed a variety of perspectives on the role of on-street parking on University Avenue. Thirty percent (29%) of respondents agreed that the loss of on-street parking negatively impacts their business. On the primary question of whether business survey respondents would support adding more on-street parking to University Avenue, however, 70 percent of businesses answered that they would prefer "University Avenue with two travel lanes and limited on-street parking." A majority (54%) agreed that increasing the amount of time it takes to drive on University Avenue would harm their business. Business respondents were unsure whether they would relocate due to driving time or parking issues.

Figure 8

Q14. Please select your preference for the combination of travel lanes and parking lanes on University Avenue, from near Arthur Avenue in Minneapolis to Marion Street in St. Paul



Business Survey Findings

These survey results represent the preferences of the 64 individual businesses that chose to participate in the survey. These survey results should not be interpreted as being representative of the views of all businesses within the study corridor.

The businesses that participated in this survey identified that travel times for vehicles on University Avenue and the availability of parking for customers are both important factors. In general, the business survey results reveal a general preference for two travel lanes in each direction on University Avenue.

Businesses along University Avenue may respond differently if asked to evaluate a specific proposal for narrowly defined, site-specific changes to University Avenue.

The business survey results were consistent across business type, size and location. Table 3 provides a cross tabulation comparison of travel lane preferences by categories of business characteristics. Note that the number of responses in each sub-category shown in Table 3 is relatively small as compared to the larger survey sample. A small difference within a small pool of responses can appear to be greater, and more significant, than a small difference among a large pool of responses.

Cross tabulation of travel lane preferences and business characteristics

Table 3

	Prefer one travel lane and parking	Prefer two travel lanes	Number
Business Type			
Office	29%	71%	17
Other	29%	71%	14
Restaurant	20%	80%	5
Retail/Services	41%	59%	17
Warehouse/Industrial	0%	100%	4
Own/Lease			
Lease	25%	75%	32
Own	33%	67%	24
Number of Employees			
1-5	35%	65%	26
6-20	27%	73%	15
21-50	0%	100%	6
50+	44%	56%	9
Location			
University Avenue	28%	73%	40
Near University	33%	67%	12
Unidentified	40%	60%	5

Residential Survey Results

Seventy-eight percent (78%) of the 1,196 residential respondents are located within the study corridor, with approximately 80 percent of responses coming from the city of St. Paul. Almost fifty percent of all responses (48%) came from one zip code alone, 55104 in St. Paul. These results are consistent with the identified study corridor and sub-areas targeted for residential outreach.

Nearly all residential respondents own a vehicle (93%), and most own their home (69%). Fifteen percent of participating residents rely on street parking (15%), while another forty-seven percent (47%) rely on a combination of street and private parking. Together, a majority of respondents appear to rely on street parking some or most of the time.

Location, Residency Type, and Vehicle Ownership of Residential Respondents

Table 4

City (N=1,141)	Number	Percent
Saint Paul	1,009	88%
Minneapolis	106	9%
Other city	26	2%
Study Corridor (N=1,141)		
Within corridor	894	78%
Outside corridor	247	22%
Home Ownership (N=1,174)		
Own	806	69%
Rent	368	31%
Residency Type (N=1,182)		
House	916	77%
Apartment	266	23%
Vehicle Ownership (N=1,188)		
Yes	1,110	93%
No	78	7%
Use of Parking at Home Residency (N=1,	,183)	
a. Street parking	174	15%
b. Private parking	383	32%
c. Both	559	47%
d. Not applicable	67	6%

The majority of respondents identified as white (75%), with another nine percent (9%) identifying as Asian or Asian American, six percent (6%) identifying as Black or African-American, and four percent (4%) identifying with multiple racial groups. The survey was provided in English, Spanish, Somali, Vietnamese and Hmong. One Somali survey was completed, with the remaining 1,195 surveys completed in English. The gender of responding residents was nearly equal male and female (49% each), with two percent responding with a self-identified gender.

Demographic Characteristics of Residential Respondents

Table 5

Race (N=1,068)	Number	Percent
American Indian or Alaskan Native	3	0%
Asian or Asian American	101	9%
Bi-Racial or Multi-racial	39	4%
Black or African American	69	6%
Hispanic or Latino	15	1%
Native Hawaiian or other Pacific Islander	1	0%
Other	37	3%
White	803	75%
Age (N=1,098)		
18-24	68	6%
25-44	536	49%
45-54	217	20%
55-64	182	17%
65 and older	95	9%
Gender (N=1,089)		
Female	534	49%
Male	533	49%
Self-Identified	22	2%
Language (N=1,196)		
English	1,195	99.9%
Hmong	0	0%
Somali	1	0.1%
Spanish	0	0%
Vietnamese	0	0%

The majority of residential respondents report visiting destinations on University Avenue at least once a week. In addition, the majority of respondents use a car to travel to destinations on University Avenue, regardless of the season or the distance. During the spring, summer or fall, more people report walking or bicycling than during the winter, when car travel becomes the dominant choice. Walking is the second most common mode of travel when people visit destinations within one mile of their home. For destinations more than one mile away, light rail is the second most common mode of travel.

Questions 8-11. What mode of travel do you most often use to get to destinations on University Avenue?

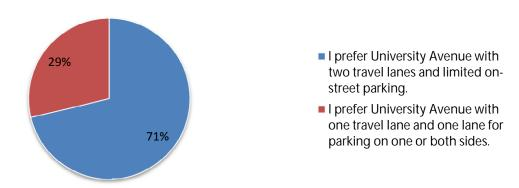
Table 6

	Withir	1 mile of	home	More than	1 mile fro	m home
	Spring, Summer, Fall	Winter	Difference	Spring, Summer, Fall	Winter	Difference
Car	56%	73%	17%	72%	79%	7%
Walk	21%	13%	-9%	8%	1%	-6%
Bicycle	15%	3%	-12%	2%	3%	1%
Light Rail	5%	7%	2%	16%	16%	0%
Bus	3%	4%	1%	1%	0%	0%
Other	4%	3%	-1%	2%	2%	0%

On the primary question of whether residential survey respondents would support adding more onstreet parking to University Avenue, seventy-one percent (71%) of residents answered that they would prefer "University Avenue with two travel lanes and limited on-street parking." Further, twenty-one percent (21%) responded that the availability of parking meters on University Avenue would increase their likelihood of visiting a business on University Avenue.

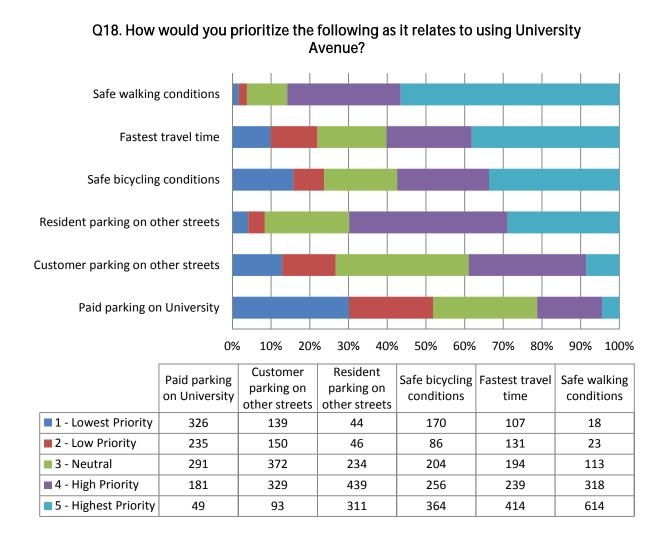
Figure 9

RESIDENTIAL SURVEY RESPONDENTS



When asked how they would prioritize improvements to University Avenue, a majority of residential respondents assigned the highest priority ranking to "safe walking conditions." In a follow-up question asking respondents to identify their top priority for University Avenue, however, a majority answered, "Fastest possible travel time for cars, buses and delivery vehicles."

Figure 10



Residential Survey Findings

These survey results represent the preferences of the 1,196 individuals that chose to participate in the survey. These survey results should not be interpreted as being representative of the views of all residents within the study corridor.

The residents that participated in this survey identified that safe walking conditions and travel times for vehicles on University Avenue are both important factors. In general, the residential survey results reveal a general preference for two travel lanes in each direction on University Avenue. Parking is a

concern for residents, however, with twenty percent of respondents expressing willingness to pay for parking in order to visit a business on University Avenue.

Residents along University Avenue may respond differently if asked to evaluate a specific proposal for narrowly defined, site-specific changes to University Avenue.

These results are consistent across demographic characteristics, except for vehicle ownership. In general, residents that do not own a vehicle are more likely to support removing a travel lane from University Avenue and are more likely to support safe walking or bicycling conditions on University Avenue. They are less likely to agree that parking meters would improve the likelihood of visiting a business on University Avenue as they do not report a need for parking.

The following tables provide cross tabulation comparisons of expressed preferences by categories of residential demographic characteristics (Tables 7-9). Note that the number of responses in each subcategory shown in the cross tabulation tables are relatively small as compared to the larger survey sample. A small difference within a small pool of responses can appear to be greater, and more significant, than a small difference among a large pool of responses.

Cross tabulation of residential demographic characteristics and travel lane preferences

Table 7

	Prefer one travel lane and parking	Prefer two travel lanes	Number
Location	laric and parking	traveriaries	Number
Corridor resident	29%	71%	1,015
Other	22%	78%	46
Race			
American Indian or Alaskan Native	0%	100%	3
Asian or Asian American	20%	80%	97
Black or African American	22%	78%	65
Hispanic or Latino	20%	80%	15
Native Hawaiian or other Pacific Islander	0%	100%	1
Bi-Racial or Multi-racial	24%	76%	33
White	31%	69%	777
Other	26%	74%	34
Age			
18-24	27%	73%	62
25-44	29%	71%	513
45-54	33%	67%	209
55-64	23%	77%	177
65 and older	29%	71%	93
	Prefer one travel lane and parking	Prefer two travel lanes	Number
Gender			
Female	24%	76%	518
Male	33%	67%	511
Self-Identified	28%	72%	18
Own Residence			
Own	28%	72%	730
Rent	31%	69%	315
Own Vehicle			
No	51%	49%	68
Yes	27%	73%	990

Cross tabulation of willingness to pay for parking and demographic characteristics

Table 8

	Yes, will pay for parking	No, prefers free parking	No, prefers to walk, bike or use transit	Unsure	N
Location					
Corridor resident	21%	43%	26%	10%	955
Other	19%	56%	12%	14%	43
Race					
American Indian or Alaskan Native	50%	50%	0%	0%	2
Asian or Asian American	21%	60%	7%	12%	94
Black or African American	11%	13%	56%	19%	62
Hispanic or Latino	14%	64%	7%	14%	14
Native Hawaiian or other Pacific Islander	0%	100%	0%	0%	1
Bi-Racial or Multi-racial	6%	26%	50%	18%	34
White	23%	38%	30%	10%	701
Other	4%	1318%	61%	7%	28
Age					
18-24	13%	45%	33%	9%	64
25-44	19%	41%	32%	8%	467
45-54	25%	46%	14%	15%	190
55-64	22%	43%	25%	10%	156
65 and older	30%	48%	15%	7%	81
Gender					
Female	20%	48%	22%	11%	475
Male	23%	38%	30%	9%	459
Self-Identified	28%	33%	17%	22%	18
Own Residence					
Own	23%	45%	22%	10%	673
Rent	18%	39%	33%	10%	310
Own Vehicle					
No	11%	9%	70%	9%	74
Yes	22%	46%	22%	10%	922

Cross tabulation of priorities for University Avenue and demographic characteristics

Table 9

	Fastest		Free				
	travel	Paid	customer	Resident	Safe	Safe	
	time	parking	parking	parking	bicycling	walking	N
Location							
Corridor resident	41%	5%	4%	6%	13%	31%	1,001
Other	2%	0%	4%	4%	8%	38%	48
Race							
American Indian or							
Alaskan Native	33%	0%	0%	0%	0%	67%	3
Asian or Asian American	44%	5%	9%	2%	3%	37%	94
Bi-Racial or Multi-racial	42%	3%	11%	11%	8%	26%	38
Black or African							
American	38%	3%	6%	9%	6%	38%	66
Hispanic or Latino	53%	0%	0%	7%	0%	40%	15
Native Hawaiian or	4000/	004	00/	00/	00/	00/	4
other Pacific Islander	100%	0%	0%	0%	0%	0%	1
Other	69%	7%	7%	0%	10%	7%	29
White	39%	5%	3%	7%	15%	31%	769
Age							
18-24	42%	2%	3%	5%	15%	33%	66
25-44	40%	3%	3%	5%	15%	34%	515
45-54	39%	6%	5%	7%	11%	32%	204
55-64	44%	7%	5%	8%	11%	25%	171
65 and older	45%	12%	7%	12%	3%	21%	86
Gender							
Female	42%	4%	5%	8%	10%	31%	506
Male	40%	6%	4%	5%	15%	32%	510
Self-Identified	40%	5%	5%	0%	20%	30%	20
Own Residence							
Own	43%	5%	5%	7%	11%	29%	715
Rent	37%	3%	3%	5%	16%	36%	320
Own Vehicle							
No	12%	4%	1%	3%	26%	53%	73
Yes	43%	5%	5%	7%	12%	29%	973

Appendix A: Business and Residential Survey Tools

Business Survey Tool

1.	Please p	orovide inform	nation about	the business	you represent.
		,			,

Name:	Title:
Business Name:	Address:
Email:	Phone:

2. Describe when your business is most active (check all that apply):

	Monday - Friday	Weekend
6:00 am – 11:00 am		
11:00 am – 3:00 pm		
3:00 pm to 7:00 pm		
7:00 pm - 12:00 am		

- 3. Business type
 - Restaurant
 - Retail/Services
 - Office
 - Warehouse/Industrial
 - Other
- 4. Do you lease or own your business space?
 - Lease
 - Own
- 5. How many employees do you have at this location?
 - 1-5
 - 6-20
 - 21-50
 - 50+
- 6. How do your employees and customers get to your business? (check all that apply)
 - Car
 - Bus

- Light rail
- Walk
- Bicycle
- Other (describe)
- N/A customers do not visit
- 7. Do most of your customers travel by car to get to your business?
 - Yes
 - No
 - Don't know
- 8. Do you have access to an adequate amount of off-street parking for your customers and employees?
 - Yes
 - No
- 9. Where do your employees and customers park? (Matrix with two columns for employees and customers check all that apply)
 - On-street parking on University Avenue
 - On-street parking on a side street
 - Parking lot
 - Shared parking with property or neighboring business
 - Other (describe)
- 10. How long does a customer typically stay in your business?
 - <15 minutes</p>
 - 30 minutes
 - 1 hour
 - 2+ hours
 - Other (describe)
- 11. Do delivery trucks bring goods and supplies to your business location?
 - No
 - Yes

If yes, how many delivery trucks per day on average? (comment box)

- 12. Does your business deliver goods and supplies to customers?
 - No
 - Yes
 - If yes, how many truck loads per day leave your business? (comment box)

- 13. Do these delivery trucks park on University Avenue to access your business?
 - Yes
 - No
- 14. Please select your preference for the combination of travel lanes and parking lanes on University Avenue, from near Arthur Avenue in Minneapolis to Marion Street in St. Paul:

University Avenue currently has two travel lanes in each direction, for a total of four travel lanes. The image below on the left shows an example of the existing road condition. The image below on the right shows an example of what segments of University Avenue could look like if parking was returned, resulting in a total of two parking lanes and two travel lanes.

University Avenue
Major Intersection | Existing Conditions

The translate intersections | Existing Conditions

University Avenue
Signalized intersections

University Avenue
Replacement of signalized intersections

Replacement of signalized intersections

Replacement of the signalized intersection in travel lane

Figure 11. Illustration of Existing Conditions on University Avenue

Figure 12. Illustration of Proposed Conditions on University Avenue



- I prefer University Avenue with two travel lanes and limited on-street parking.
- I prefer University Avenue with one travel lane and one lane for parking on one or both sides.
- Optional comment box
- 15. Please indicate whether you agree with the following statement: "My business has been negatively impacted by the loss of on-street parking on University Avenue"
 - 1 Strongly Disagree
 - 2 Slightly Disagree
 - 3 Neutral
 - 4 Slightly Agree
 - 5 Strongly Agree
 - N/A Don't know
 - Optional comment box
- 16. Please indicate whether you agree with the following statement: "Increasing the amount of time it takes to drive on University Avenue would harm my business"
 - 1 Strongly Disagree
 - 2 Slightly Disagree
 - 3 Neutral
 - 4 Slightly Agree
 - 5 Strongly Agree
 - N/A Don't know
 - Optional comment box
- 17. Please indicate whether you agree with the following statement: "Safe and comfortable walking conditions on University Avenue sidewalks or street crossings are important to my customers and benefit my business."
 - 1 Strongly Disagree
 - 2 Slightly Disagree
 - 3 Neutral
 - 4 Slightly Agree
 - 5 Strongly Agree
 - N/A Don't know
 - Optional comment box
- 18. Please indicate whether you agree with the following statement: "Safe and comfortable bicycling conditions on University Avenue are important to my customers and benefit my business."
 - 1 Strongly Disagree
 - 2 Slightly Disagree
 - 3 Neutral

- 4 Slightly Agree
- 5 Strongly Agree
- N/A Don't know
- Optional comment box
- 19. Please indicate whether you agree with the following statement: "Without on-street parking on University Avenue, my business will relocate"
 - 1 Strongly Disagree
 - 2 Slightly Disagree
 - 3 Neutral
 - 4 Slightly Agree
 - 5 Strongly Agree
 - N/A Don't know
 - Optional comment box
- 20. Please indicate whether you agree with the following statement: "If the amount of time it takes to drive on University Avenue increases, my business will relocate"
 - 1 Strongly Disagree
 - 2 Slightly Disagree
 - 3 Neutral
 - 4 Slightly Agree
 - 5 Strongly Agree
 - N/A Don't know
 - Optional comment box
- 21. {For restaurant and retail businesses}

Please indicate whether you agree with the following statement: "If on-street parking is added to University Avenue, my business would add outdoor customer seating."

- 1 Strongly Disagree
- 2 Slightly Disagree
- 3 Neutral
- 4 Slightly Agree
- 5 Strongly Agree
- N/A Don't know
- Optional comment box
- 22. Is there anything else you would like to share about how on-street parking or traffic levels on University Avenue affect your business?

Residential Survey Tool

We are gathering feedback about parking in the University Avenue Green Line Transit Corridor from residents that live near University Avenue, from near Arthur Avenue in Minneapolis (by the Prospect Park Station) to Marion Street in St. Paul (near the Capitol/Rice Street Station).

This survey is being done in conjunction with a detailed traffic analysis. A range of factors will be considered before a decision is made. These factors include technical feasibility, resident and business community feedback, potential impact on emergency responder services, and potential costs.

Please take this opportunity to complete this brief survey. It will take about 10 minutes. Your participation is voluntary. You are not being asked to identify yourself, and all information gathered will be combined and summarized in a report.

To begin the survey, please press the "Next" button below.

Please provide us some information about your residence to help us better interpret and analyze the survey results.

- 1. What street is your home located on?
- 2. What is the nearest intersecting street or road to your home?
- 3. What is the Zip Code for where your home is located?
- 4. Do you own or rent the residence you are living in?
 - Rent
 - Own
- 5. Do you live in a house or an apartment?
 - House
 - Apartment
- 6. Do you own a vehicle?
 - Yes
 - No
- 7. If you own a vehicle, do you utilize street parking or private parking at your residence?
 - Street parking
 - Private parking
 - Both
 - Not applicable

These next set of questions are asking about how you travel on University Avenue, from Arthur Avenue in Minneapolis to Marion Street in St. Paul.

- 8. What mode of travel do you most often use during the spring, summer and fall to get to destinations on University Avenue that are within 1 mile of where you live? (Please select one option below):
 - Car
 - Bicycle
 - Bus
 - Light rail
 - Walk
 - Other (please describe)
- 9. What mode of travel do you most often use during the spring, summer and fall to get to destinations on University Avenue that are more than 1 mile away from where you live? (Please select one option below):
 - Car
 - Bicycle
 - Bus
 - Light rail
 - Walk
 - Other (please describe)
- 10. What mode of travel do you most often use during the winter to get to destinations on University Avenue that are within 1 mile of where you live? (Please select one option below):
 - Car
 - Bicycle
 - Bus
 - Light rail
 - Walk
 - Other (please describe)
- 11. What mode of travel do you most often use during the winter to get to destinations on University Avenue that are more than 1 mile away from where you live? (Please select one option below):
 - Car
 - Bicycle
 - Bus
 - Light rail
 - Walk
 - Other (please describe)
- 12. How often do you drive to University Avenue during an average week? (Please select one option below):
 - Daily
 - Multiple times a week, but less than daily
 - 1 to 3 times a month

- I rarely drive along University Avenue
- 13. When you drive to visit a destination on University Avenue, what time(s) of day do you typically visit? (Please select all that apply):

	Weekdays (Monday – Friday)	Weekends (Saturday or Sunday)
6:00 am – 11:00 am		
11:00 am – 3:00 pm		
3:00 pm - 7:00 pm		
7:00 pm - 12:00 am		

- 14. When you visit a business on University Avenue that is within 1 mile of where you live, how often do you drive your car and park?
 - Always
 - Most of the time
 - Sometimes
 - Rarely
 - Never/not applicable
- 15. When you visit a business on University Avenue that is more than 1 mile from where you live, how often do you drive your car and park?
 - Always
 - Most of the time
 - Sometimes
 - Rarely
 - Never/not applicable
- 16. There is a proposal to add parking meters to University Avenue to increase the number of parking spaces available. Would the availability of these paid parking spaces influence your decision to visit a business on University Avenue?
 - Yes, I am more likely to visit a business on University Avenue if I am able to park near my destination, and I am willing to pay for parking through a parking meter.
 - No, I would not visit a business on University Avenue unless I can find free parking.
 - No, I prefer to walk, bike or use transit to visit businesses on University Avenue.
 - I do not know.
 - Other (please specify):
- 17. Please select your preference for the combination of travel lanes and parking lanes on University Avenue, from near Arthur Avenue in Minneapolis to Marion Street in St. Paul:

University Avenue currently has two travel lanes in each direction, for a total of four travel lanes. The image below on the top shows an example of the existing road condition. The image below on the bottom shows an example of what segments of University Avenue could look like if parking was returned, resulting in a total of two parking lanes and two travel lanes.



Figure 13. Illustration of Existing Conditions on University Avenue





- I prefer University Avenue with two travel lanes and limited on-street parking.
- I prefer University Avenue with one travel lane and one lane for parking on one or both sides.
- Optional comment box

18. How would you prioritize the following as it relates to using University Avenue? (Please select one option for each item):

	1- Lowest Priority	2- Low Priority	3- Neutral	4- High Priority	5- Highest Priority
Fastest possible travel time for cars, buses and delivery vehicles		J			,
Paid parking spots on University Avenue for customers of nearby businesses					
Parking spots on residential or side streets for customers of nearby businesses					
Parking spots on residential streets for neighborhood residents					
Safe and comfortable walking conditions on University Avenue sidewalks or street crossings					
Safe and comfortable bicycling conditions on University Avenue					
Other (please specify):					

- 19. If you were to rank these options, what is your top priority for University Avenue? (Please select one option below):
 - Fastest possible travel time for cars, buses and delivery vehicles
 - Paid parking spots on University Avenue for customers of nearby businesses
 - Parking spots on residential or side streets for customers of nearby businesses
 - Parking spots on residential streets for neighborhood residents
 - Safe and comfortable walking conditions on University Avenue sidewalks or street crossings
 - Safe and comfortable bicycling conditions on University Avenue
 - Other (please specify)
- 20. Please share any additional parking issues and concerns:

Please provide us with some information about yourself to help us better understand who is taking this survey.

- 21. Are you age 18 or older?
 - Yes
 - No
- 22. If yes, please select an age group:
 - 18-24
 - 25-44
 - 45-54
 - 55-64
 - 65 and older
- 23. What is your gender?
 - Male
 - Female
 - Self-Identified
- 24. Do you consider yourself to be Hispanic or Latino?
 - Yes, Hispanic or Latino.
 - No, not Hispanic or Latino.
- 25. Which of the following do you consider yourself? (Please select all that apply):
 - Asian or Asian American
 - Black or African American
 - White
 - American Indian or Alaskan Native
 - Native Hawaiian or other Pacific Islander
 - Bi-Racial or Multi-racial
 - Other (please specify):

Thank you for completing this survey!

We appreciate your time and input.

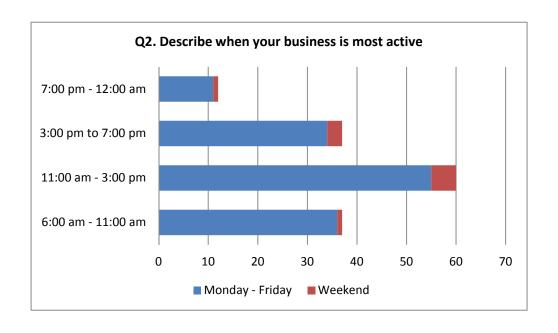
Appendix B: Business Survey Data Tables

Questions 1 – 5: Characteristics of Business Survey Respondents

Table 10

Business Type (N=64)	Number	Percent
Office	20	31%
Other	15	23%
Restaurant	5	8%
Retail/Services	18	28%
Warehouse/Industrial	6	9%
Own/Lease (N=63)	Number	Percent
Lease	36	57%
Own	27	43%
Number of Employees (N=63)	Number	Percent
1-5	28	44%
6-20	17	27%
21-50	7	11%
50+	11	17%
Location (N=64)	Number	Percent
On University Avenue	46	72%
Near University Avenue	13	20%
Unidentified	5	8%

Figure 15

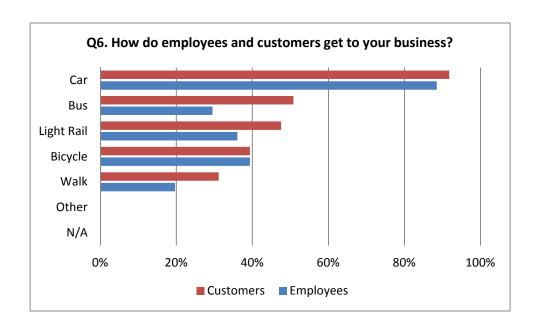


Question 6: How do your employees and customers get to your business?

Table 11

	Employees		Customers	
N=61	Number	Percent	Number	Percent
Car	54	89%	56	92%
Bus	18	30%	31	51%
Light Rail	22	36%	29	48%
Walk	12	20%	19	31%
Bicycle	24	39%	24	39%
Other	0	0%	0	0%
N/A	0	0%	0	0%

Figure 16



Question 7: Do most of your customers travel by car to get to your business?

Table 12

	Number	Percent
Yes	48	79%
No	8	13%
Don't Know	5	8%

Question 8: Do you have access to an adequate amount of off-street parking for your customers and employees?

Table 13

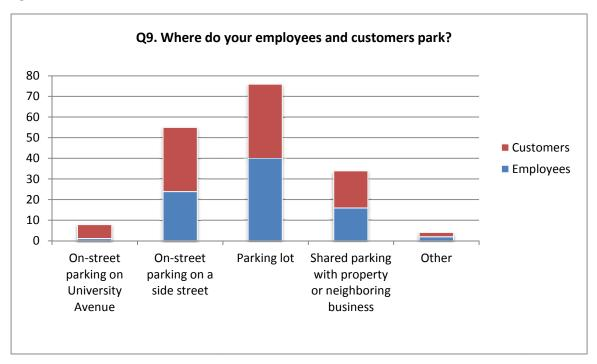
	Number	Percent
Yes	33	55%
No	27	45%

Question 9: Where do your employees and customers park?

Table 14

	Emplo	oyees	Custo	mers
N=60	Number	Percent	Number	Percent
On-street parking on University				
Avenue	1	2%	7	12%
On-street parking on a side street	24	40%	31	52%
Parking lot	40	67%	36	60%
Shared parking with property or				
neighboring business	16	27%	18	30%
Other	2	3%	2	3%

Figure 17



Question 10. How long does a customer typically stay in your business?

Table 15

	Number	Percent
<15 minutes	5	9%
30 minutes	12	21%
1 hour	29	50%
2+ hours	12	21%

Question 11. Do delivery trucks bring goods and supplies to your business location?

Table 16

	Number	Percent
Yes	54	90%
No	6	10%
If yes, how many delivery trucks per day on		
average?	3 or less	

Question 12. Does your business deliver goods and supplies to customers?

Table 17

	Number	Percent
Yes	20	33%
No	38	63%
If yes, how many truck loads per day leave your		
business?	3 or less	

Question 13. Do these delivery trucks park on University Avenue to access your business?

Table 18

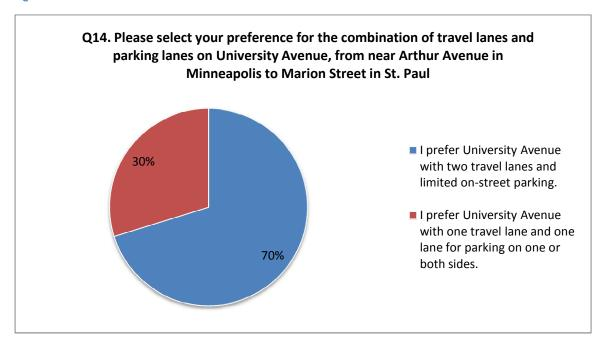
	Number	Percent
Yes	11	19%
No	47	81%

Question 14. Please select your preference for the combination of travel lanes and parking lanes on University Avenue, from near Arthur Avenue in Minneapolis to Marion Street in St. Paul.

Table 19

	Number	Percent
I prefer University Avenue with two travel lanes and limited on-street parking.	40	70%
I prefer University Avenue with one travel lane and one lane for parking on one or both sides.	17	30%

Figure 18

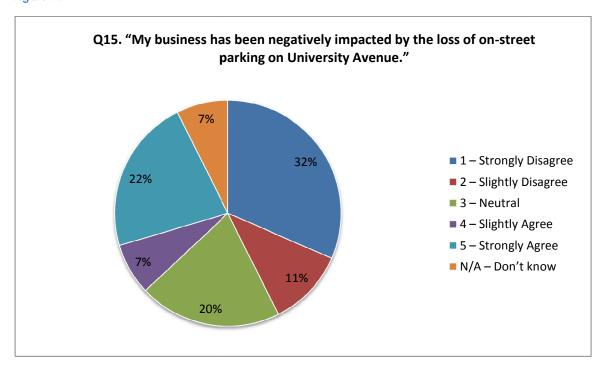


Question 15. My business has been negatively impacted by the loss of on-street parking on University Avenue.

Table 20

	Number	Percent
1 – Strongly Disagree	17	31%
2 – Slightly Disagree	6	11%
3 – Neutral	11	20%
4 – Slightly Agree	4	7%
5 – Strongly Agree	12	22%
N/A – Don't know	4	7%

Figure 19

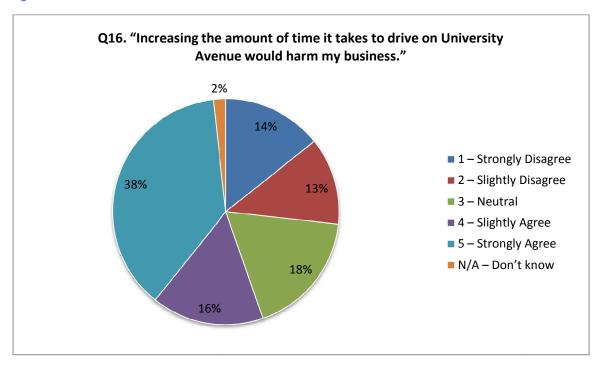


Question 16. Increasing the amount of time it takes to drive on University Avenue would harm my business.

Table 21

	Number	Percent
1 – Strongly Disagree	8	14%
2 – Slightly Disagree	7	13%
3 – Neutral	10	18%
4 – Slightly Agree	9	16%
5 – Strongly Agree	21	38%
N/A – Don't know	1	2%

Figure 20

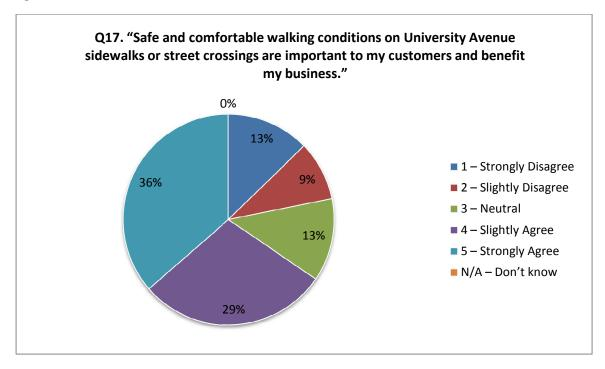


Question 17. Safe and comfortable walking conditions on University Avenue sidewalks or street crossings are important to my customers and benefit my business.

Table 22

	Number	Percent
1 – Strongly Disagree	7	13%
2 – Slightly Disagree	5	9%
3 – Neutral	7	13%
4 – Slightly Agree	16	29%
5 – Strongly Agree	20	36%
N/A – Don't know	0	0%

Figure 21

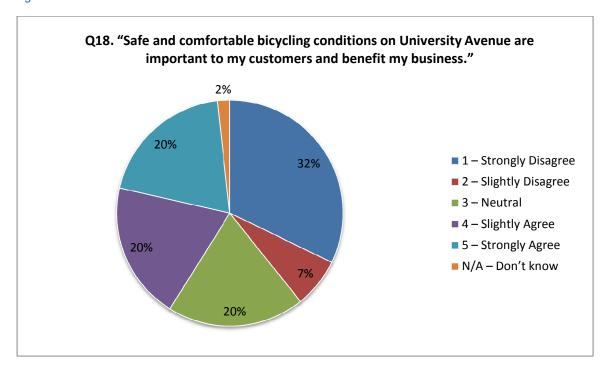


Question 18. Safe and comfortable bicycling conditions on University Avenue are important to my customers and benefit my business.

Table 23

	Number	Percent
1 – Strongly Disagree	18	32%
2 – Slightly Disagree	4	7%
3 – Neutral	11	20%
4 – Slightly Agree	11	20%
5 – Strongly Agree	11	20%
N/A – Don't know	1	2%

Figure 22

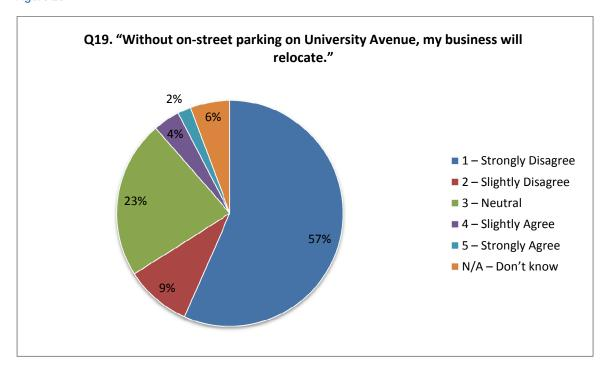


Question 19. Without on-street parking on University Avenue, my business will relocate.

Table 24

	Number	Percent
1 – Strongly Disagree	30	57%
2 – Slightly Disagree	5	9%
3 – Neutral	12	23%
4 – Slightly Agree	2	4%
5 – Strongly Agree	1	2%
N/A – Don't know	3	6%

Figure 23

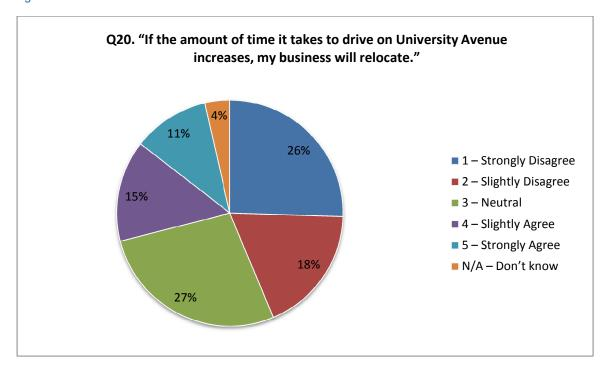


Question 20: If the amount of time it takes to drive on University Avenue increases, my business will relocate.

Table 25

	Number	Percent
1 – Strongly Disagree	14	25%
2 – Slightly Disagree	10	18%
3 – Neutral	15	27%
4 – Slightly Agree	8	15%
5 – Strongly Agree	6	11%
N/A – Don't know	2	4%

Figure 24

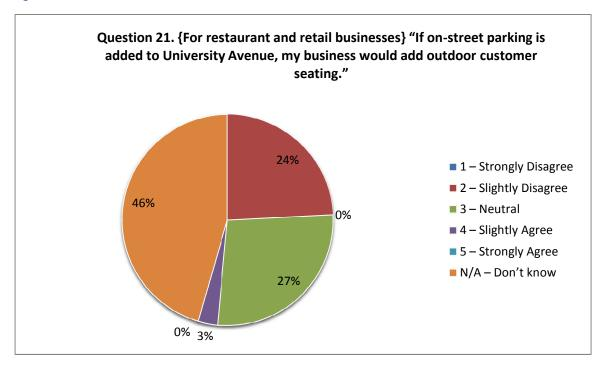


Question 21: If on-street parking is added to University Avenue, my business would add outdoor customer seating.

Table 26

	Number	Percent
1 – Strongly Disagree	8	24%
2 – Slightly Disagree	0	0%
3 – Neutral	9	27%
4 – Slightly Agree	1	3%
5 – Strongly Agree	0	0%
N/A – Don't know	15	45%

Figure 25



Question 22: Is there anything else you would like to share about how on-street parking or traffic levels on University Avenue affect your business?

Submitted Comments

As stated, the way University Ave is now it has made it difficult to receive and ship materials, please don't make it worse.

Bike, transit and pedestrian traffic is on the rise, we need to embrace this and create an infrastructure that will support this trend. We need to make for friendlier streetscapes that will strengthen our neighborhoods and grow our neighborhood businesses.

Easy and faster access to my business.

I have lost a lot of customers and income due to the construction of the light rail on University Ave.

I personally will not take the light rail except in unusual situations because of the time it takes to travel with all of the stop lights. You need parking but not on the avenue. There are options available but you have to be willing to rezone the south side of Sherburne to allow parking facilities adequate to meet the need to the businesses. Parking on University Avenue would greatly reduce the flow. This concern of parking was brought up at numerous meetings during your planning stages and you glossed over it. It was like the planners had blinders on and new better than the business people. I have numerous clients on University Avenue who want parking but do not want to impede people from being able to drive to their establishments.

I think each block needs to be looked at independently for parking needs as well as the north and south side. I am located between Lexington and Dunlap on the south side there is no need for on street parking probably however there are three small businesses on the north side were developed and on university because of ease of parking on street at business --also because some building were built lot line to lot line there is no availability to access front of building without trespassing on adjacent property or walking around the block -- some of the areas that do have on street parking now have very little usage and could be monitored by the meter usage

i voiced my concern to the developers before this started. It's absolutely insane that the parking was taken out in the first place and to put the light rail down university without adequate space

If the LRT were allowed to continue running instead of stopping with the traffic signals, that would be detrimental to business and overall traffic flow through the area and to safety of pedestrians and motor vehicles.

It is not just the traffic on University Ave itself, but the amount of traffic and conditions for those trying to cross University Ave that are affected.

It is too early to change now. Wait until more planned development occurs. Things are changing and people are still adjusting to light rail.

It may not affect my business but it would affect me personally a great deal if traffic was reduced to one lane on my route to and from work and to and from my meetings throughout the day

Light rail was a mistake and we all know it. Obviously there was no pre planning about this matter or no one listened.

Many clients have objected to the many barriers now impeding their access to my office. After 35 years on the Avenue, it is hard to tell how many clients have been lost to light rail snarls. Not one has commented about the convenience and cost savings it has brought them, however. Several clients have simply moved from the area.

Obviously, more parking spaces mean the chance of more customers, which in turn increases sales and tax revenue from that. So get the show on the road already.

On-street parking would make University more congested.

Our corner at Vandalia and University is very congested. The semi trucks that turn off Vandalia heading east are a serious noise and pedestrian hazard. The Trucks have a difficult time making the corner without coming up over the curb and nearly hitting the post that holds up our business. We are have lost our awnings on account of the trucks hitting them trying to make the turn.

PLEASE disband two hour parking on Charles Avenue!!!

Please do not increase parking fees for meters.

Please keep parking on the west side of Pelham Blvd below Franklin Ave (along the Blood Center) no-time-limit as it is now. Please do the same on the east side below Myrtle Ave.

Please keep the traffic open, make travel time easier and convenience. Please DO NOT take away our one travel lane from us, It will affect and Damage our only business at University Ave.

Suggestions: - Can the powers that be, use their influence or a bit of pressure for lot owners to open more spaces and more importantly, at reasonable lease or rental prices. - If parking lot owners accepted the funds for striping and lighting, they should be bound to opening a certain amount of low cost or public parking. - What about Park and Ride lots so residents wouldn't need parking permits. - Please increase the number of 15 minute parking meters and not allow people to keep plugging the meter for their whole work day. - As a safety issue, could the intersection at Raymond and University get turning lane lines? Just watch how cars and trucks try to safely turn, you'll instantly see the need for clearly defined turning lanes. - What about angled parking? Please keep me in the loop as this issue is extremely important to the future of the liquor store.

There is a new coffee shop going in just next door and they certainly need on street parking. The last coffee shop went out of business mainly because customers couldn't stop and go. The whole Raymond and University area, as you know, is becoming more robust with new retailers, restaurants and other businesses, not to mention the density of new living spaces is constantly increasing, this will certainly put more pressure on parking. Without the availability of more parking, I would assume that revival of this area is would become limited and that would be a shame. Thank you for the survey and I hope this parking issue is finally, albeit late, being taken seriously.

Thanks for the thoughtful process. Good luck sorting it out.

The light rail and its construction negatively impacted our business. The proposed scenario with only 1 lane in each direction would kill it. Please do not do.

The loss of parking for several years plus the construction mess has caused my customers to go elsewhere and hurt my business tremendously. Plus, the jarring of the construction caused damage to my building.

The surest way to ensure that vehicle traffic never returns to University is to make the drive slower.

There hasn't been much change in traffic so be reducing lanes it might cause traffic to move to other places.

Think of an alternate solution with parking lots and ramps.

To reopen this debate after spending the fortune and the time (over the decades planning and the years constructing) that went into the recent upgrade is an insult to the taxpayer and speaks volumes (ie very little) about our government agencies/bodies. Re-spending money NOW to reexamine is a travesty and total waste of any additional money/time spent.

We don't have retail customers, but many employees bike, walk, or take transit to work. If University Ave added parking I believe it would help calm the street and make it a better environment for employees getting to work.

Would like to see parking restrictions on 30th Ave SE enforced and parking meters added. Currently a car repair business parks cars in need of repair taking up ALL parking spots not allowing for our members to park

Appendix C: Residential Survey Data Tables

Questions 1 – 3. Residential Survey Responses, by Location

Table 27

ZIP Code	Number	Percent	Location	Study Corridor
55104	548	48%	St Paul	Within
55103	127	11%	St Paul	Within
55114	97	9%	St Paul	Within
55414	69	6%	Minneapolis	Within
55105	64	6%	St Paul	Outside
55108	51	4%	St Paul	Outside
55102	31	3%	St Paul	Within
55117	31	3%	St Paul	Outside
55101	21	2%	St Paul	Within
55116	19	2%	St Paul	Outside
55106	15	1%	St Paul	Outside
55406	7	1%	Minneapolis	Outside
55408	6	1%	Minneapolis	Outside
55107	5	0%	St Paul	Outside
55455	1	0%	Minneapolis	Within
Misc.	23	2%	Minneapolis	Outside
Misc.	26	2%	Other	Outside

Questions 4 - 7. Location, Residency Type, and Vehicle Ownership of Residential Respondents

Table 28

City (N=1,141)	Number	Percent
Saint Paul	1,009	88%
Minneapolis	106	9%
Other city	26	2%
Study Corridor (N=1,141)		
Within corridor	894	78%
Outside corridor	247	22%
Home Ownership (N=1,174)		
Own	806	69%
Rent	368	31%
Residency Type (N=1,182)		
House	916	77%
Apartment	266	23%
Vehicle Ownership (N=1,188)		
Yes	1,110	93%
No	78	7%
Use of Parking at Home Residency (N=1,183)		
a. Street parking	174	15%
b. Private parking	383	32%
c. Both	559	47%
d. Not applicable	67	6%

Questions 21 – 25. Demographic Characteristics of Residential Survey Respondents

Table 29

Race (N=1,068)	Number	Percent
American Indian or Alaskan Native	3	0%
Asian or Asian American	101	9%
Bi-Racial or Multi-racial	39	4%
Black or African American	69	6%
Hispanic or Latino	15	1%
Native Hawaiian or other Pacific Islander	1	0%
Other	37	3%
White	803	75%
Age (N=1,098)		
18-24	68	6%
25-44	536	49%
45-54	217	20%
55-64	182	17%
65 and older	95	9%
Gender (N=1,089)		
Female	534	49%
Male	533	49%
Self-Identified	22	2%
Language (N=1,196)		
English	1,195	99.9%
Hmong	0	0%
Somali	1	0.1%
Spanish	0	0%
Vietnamese	0	0%

Questions 8 – 11. What mode of travel do you most often use to get to destinations on University Avenue?

Table 30

	Within 1 mile of home Spring, Summer,		More tha Spring , Summer ,	n 1 mile fro	m home	
	Fall	Winter	Difference	Fall	Winter	Difference
Car	56%	73%	17%	72%	79%	7%
Walk	21%	13%	-9%	8%	1%	-6%
Bicycle	15%	3%	-12%	2%	3%	1%
Light Rail	5%	7%	2%	16%	16%	0%
Bus	3%	4%	1%	1%	0%	0%
Other	4%	3%	-1%	2%	2%	0%

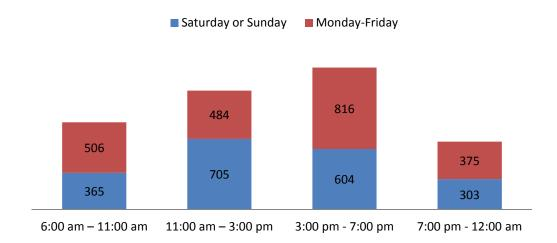
Question 12. How often do you drive to University Avenue during an average week?

Table 31

	Number	Percent
Daily	441	39%
Multiple time a week, but less than daily	458	40%
1 to 3 time a month	135	12%
I rarely drive along University Ave	100	9%

Question 13. When you drive to visit a destination on University Avenue, what time(s) of day do you typically visit?

Figure 26



Questions 14 – 15. When you visit a business on University Avenue, how often do you drive your car and park?

Table 32

	Within 1 mile of home		More than 1 mile from home	
	Number	Percent	Number	Percent
Always	381	34%	528	46%
Most of the time	236	21%	296	26%
Sometimes	213	19%	177	16%
Rarely	185	16%	73	6%
Never/not applicable	114	10%	65	6%

Question 16. There is a proposal to add parking meters to University Avenue to increase the number of parking spaces available. Would the availability of these paid parking spaces influence your decision to visit a business on University Avenue?

Table 33

	Number	Percent
Yes, I am more likely to visit a business on University		
Avenue if I am able to park near my destination, and I	212	21%
am willing to pay for parking through a parking meter.		
No, I would not visit a business on University Avenue	432	43%
unless I can find free parking.	432	4370
No, I prefer to walk, bike or use transit to visit	254	25%
businesses on University Avenue.	234	2570
I do not know	100	10%

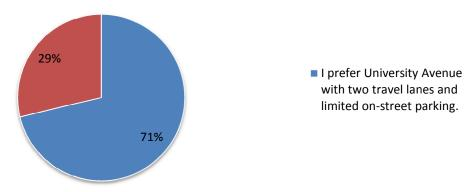
Question 17. Please select your preference for the combination of travel lanes and parking lanes on University Avenue, from near Arthur Avenue in Minneapolis to Marion Street in St. Paul.

Table 34

	Number	Percent
I prefer University Avenue with two travel lanes and limited on-street parking.	757	71%
I prefer University Avenue with one travel lane and one lane for parking on one or both sides.	304	29%

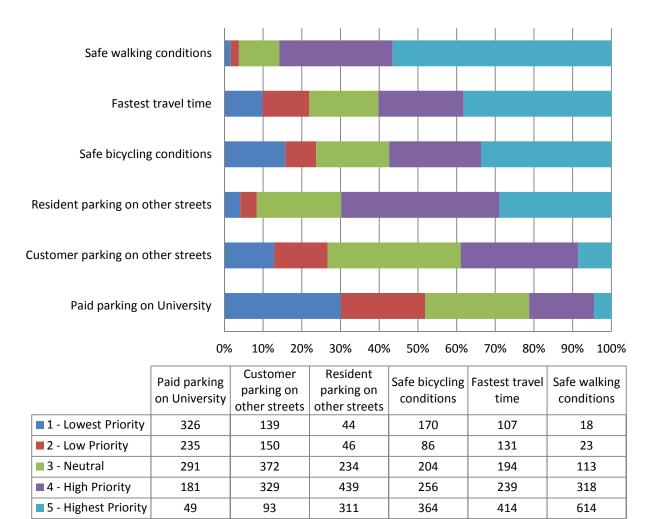
Figure 27

Q17. Please select your preference for the combination of travel lanes and parking lanes on University Avenue, from near Arthur Avenue in Minneapolis to Marion Street in St. Paul:



Question 18. How would you prioritize the following as it relates to using University Avenue?

Figure 28



Question 19. If you were to rank these options, what is your top priority for University Avenue?

Table 35

	Number	Percent
Fastest travel time	431	41%
Safe walking conditions	326	31%
Safe bicycling conditions	133	13%
Resident parking on other streets	66	6%
Paid parking on University	48	5%
Customer parking on other streets	45	4%

Submitted Comments

:)

1. the light rail is still not faster than the bus, therefore it is not a viable option to replace driving as we had hoped, its seen by locals as a failure in this regard. 2. the turning lights on university avenue take WAY TOO LONG since the light rail, this causes congestion. 3. the light rail has "cut off" walking flow, impacting businesses, i see people hopping the tracks/climbing over the platform daily! trying to get to businesses on the other side. 4. the traffic congestion is horrible since the light rail causing people to avoid university altogether. 5. nobody is ever going to pay for parking on university avenue, besides there is no room to put it, it would just increase congestion.

A lane of parking would greatly improve the feeling of safety for pedestrians on University. University is a transit corridor, so the fact that it is so inhospitable to pedestrians in its current form is, frankly, pretty ludicrous. Only low speed, local car trips--with the parking to accommodate--should be welcomed on University; not high speed, through traffic. If I'm a business on University, I don't want cars cruising by 8 feet from my door at 45 mph. I want those who drive to be able to stop in front of my business and I want non-drivers to stroll along the sidewalk because they feel a comfortable separation from moving traffic.

A Park and Ride for Light Rail in the area would be awesome...

A protected bike lane on university would be a good start but we need these elsewhere like on western, Lexington, and Snelling.

A road is a road. It is not an expensive and overbuilt parking lot.

Added truck traffic and light rail have already made University Avenue much more difficult to drive on; for heaven's sake don't remove a driving lane to add a negligible number of parking spaces! And ban bikes. Why can't they use side streets???

Adding right-turn lanes and bus pullouts may actually make the avenue safer for car-drivers, in addition to making it better for bicyclists and pedestrians.

Adequate handicap parking.

Already difficult to exit Rondo library garage onto University.

Always worried about parking at my house for myself and housemates. And guests. So far, not an issue.

Another solution in part is to eliminate some of the left turns on University Ave.

Any slowdown on University (and the already seeming at-capacity Snelling and Lexington) will drive more traffic to residential areas where, in some places, on-street parking is already at a premium. This endangers walkers, bikers and children (who move among residential neighborhoods).

Appeasing cyclists should not be done at the cost of creating congestion for those who have to use a vehicle. This is coming from a cyclist. eliminating lanes will help so few people and will only serve to add to congestion, slower traffic on University, more traffic on side streets and put cyclists using University at risk.

As a cyclist I would never bike on University Ave now that Light rail exists. I would use Summit or Marshall. I used to commute on University when it was wider but now I find it too dangerous.

As a homeowner two blocks from a major intersection on University, I am concerned about the overflow traffic and parking that could occur in our neighborhoods. I do not want our residental neighborhood feel to suffer as a result of the changes on University.

As a resident of the area, I would love to see more parking AWAY from our homes. I have to pay for a Residential Permit in order to park outside my own home without being ticketed. I've seem many times (especially Gopher/Twins/Viking game days) where many people outside this community come into our areas and park in the residential area to catch the Central Corridor where there is a massive parking lot across the street (University and Hamline/Syndicate Avenue) that is not being used. If possible can these parking spaces (Midway Marketplace parking) be advertised instead of our residential roads?

As a resident who lives near University Ave, I'd like to see more education about traveling (especially vehicles turning onto University from north or south directions) on University Ave. There's been too many times where vehicles are too concerned about making it through the traffic light that the safety of pedestrian becomes a second thought. By adding another component on University Avenue, I think it'd be another barrier to pedestrian safety because now vehicles will travel faster to merge when the street becomes one lane due to on-street parking.

As stated, the potential this project is limited if it is only focused on parking.

Bad drivers are always a concern, and the last 5 years or so there are SO many more bad drivers in the Midway area. Better education for drivers! And turn down the thumping mega-bass.

Before the light rail was put up parking was already very limited for resident and businesses located on university ave. if business parking are pushed back onto residential streets we will have to move out due to parking issues. The city should have thought about this before making decisions that will have a long term affect on the local citizens. Business along University Ave are small mom and pop

stores. By adding parking meters isn't going to bring business back to these small business. Why pay for parking when customers can go somewhere else for free.

Being a pedestrian around University and Snelling is currently really dangerous. With all of the available public transit there are a lot of pedestrians around. I think their needs and safety should be a much bigger priority

Being that the buses travel in one of the lanes which would be the parking lane, that would leave no way to travel effectively on University Ave.

Bicycle parking very scanty and scary. I would bike more if there were more/better racks near cub, rainbow, office max, etc.

Bike should be banned from using University and the fines should be steep we have other places to safely ride we need to leave streets for people to drive on!

Bikes should not be allowed on university ave

Buses and semis are on university too much. These slow vehicles slow traffic too much because of the many stop lights. The traffic is too long some times and will only get worse with construction on streets like Snelling. Do not take away any traffic lanes.

Buses stopping for pick up/drop off causing driving congestion.

Business parking should have side street parking or share a parking structure at congested neighborhoods.

Businesses are concerned that automobile traffic hasn't returned to pre-construction levels, if I read the intro to this survey correctly. Where did that traffic go, was all of that traffic comprised of customers of the businesses? Unless I misread the intro, it's troubling to read that the health of the businesses would be gauged on the level of automobile traffic. Additionally, I hate to hear the 85% statistic on parking spaces removed. Does someone know what percentage of the parking spots along University were utilized before the construction? If my memory is correct, I recall it not being a very high percentage. So, of the 85% of parking spaces that were removed, what percentage weren't being adequately utilized anyway?

Businesses are leaving for reasons other than parking. Parking lots and/or ramps should be added as needed.

Businesses need customers, and customers need parking. You can't expect residents to give up their space, so there have to be more off-street parking options, whether in outdoor lots or parking ramps.

Businesses on Summit Ave. are already ruining the safety of side streets. The College Club at 990 Summit needs to find a parking solution and stay off of Chatsworth, which they are treating as their parking lot. Don't let this happen on the side streets near University.

Businesses should be providing parking in the back or front lot of their business; share lots with each other.

Businesses should have parking in the back. Making University narrower would be more dangerous.

Businesses should prioritize reaching out to customers who travel by methods other than personal automobiles including pedestrians who walk, bicyclists, bus and light rail users and Metro Mobility riders. If travel lanes are re-striped, bicycle lanes should also be added so as not to give priority to autos and parking. If room does not exist to add both a parking lane and bike lane in each direction along University Avenue (even with narrower travel lanes implemented) then parking should only be added to one side of the street and buffered bike lanes or a fully-separated two-way cycle track should be added to the other side of the street.

Car-centric decision making is counter productive. You'll just have more cars. http://www.citylab.com/cityfixer/2014/09/when-adding-bike-lanes-actually-reduces-traffic-delays/379623/

Charles is for bike travel. Post signs on University to use Charles and issue tickets for law breakers.

commuting by bicycle is currently terrifying on University Ave from downtown St. Paul west

Considering the availability of light rail along University Avenue and some vacant businesses/lots (such as the vacant restaurant with parking lot near Fry St or the seemingly vacant car dealership on Hamline), a combination of safe and accessible walking conditions and parking facilities spaced along the Green Line would allow the best access to local businesses without impeding car and truck traffic. Adding parking lots to vacant spaces would allow people to drive to the area, park, and take the Green Line or walk to businesses.

Currently, one lane of the existing two is often blocked by trucks making deliveries. I can NOT imagine what it would be like if there wasn't a second lane to keep traffic moving. I see deliveries being made to businesses ALL along the avenue, it is not a limited occurrence.

Do not slow traffic on university ace. It then moves to residential streets.

Don't add parking on University Ave. anywhere! This is a horrible idea, just another way for our government to milk us of every penny we have left.

Don't even consider about taking away residents ability to park on their own street. I already try to avoid businesses on University because of crime and congestion....if traffic slows much more on

University, I'll avoid it altogether.

Don't overbuild on property that is currently vacant. Don't allow high-density housing buildings without providing at least one dedicated off-street parking space per housing unit.

during construction of the light rail there were parking problems in the residential neighborhoods we don't want to return to that at the same time traffic needs to keep moving on University.

Episcopal Church Home has already made parking on our street by residents almost impossible

Fire the idiots who removed the parking, before they kill more businesses with other bone-headed actions. Bikes don't belong on University Ave, use side streets.

First, the businesses need their say. Its critical. But even moreso, we didn't do this light rail to make life any easier for people in cars. Screw 'em. Use transit, make transit better. All priority on University should be to making the light rail a runaway success. No park & ride.

Frankly, it's stupid to even consider. The whole point of adding the transit line was to decrease the incentive to use the automobile - adding parking increases it. It would change my opinion if the parking lane could also allow the addition of a bike lane, though that is not part of the proposal here. To increase parking, persuade the owners of the giant parking lots along University to allow parking for nearby businesses in addition to their own.

Grocery stores, which usually require a car for transporting purchases, are already well served by large surface lots. Enhanced bike facilities, including racks, would increase my personal business use of the University Corridor for non-grocery purposes.

Have never seen parking enforcement for illegal parking and/or stopping on University. * Safety from crime needs to be established before any other options or solutions .should be proposed.

Horrible if down to one lane

How about some responsibility of businesses to provide some parking?

I am very very frustrated with lack of street parking in my neighborhood. It is very stressful to park blocks away from house!!!

I already try to avoid driving on University Ave as much as i can. I will take back roads or another route as it is bad with two lanes of traffic. I will get worse if there is parking on the street.

I am a huge supporter of the Green Line, but the biggest mistake of the project was the elimination of so much parking. When LRT was added to the street, they could have eliminated a travel lane at that time, but instead eliminated parking, which shows a higher priority for moving cars through the community than supporting the businesses that are on University - since the parking supports the

businesses. If we can add back the parking it would be a huge benefit for businesses.

I am an advocate for pedestrians and bicyclers. I recognize the need for individuals to use University Avenue to move by car between destinations. I recognize that commercial vehicles need to use this route, so trucks or other commercial vehicles are acceptable. The days of businesses hoping for car users to stop and park on University Avenue are hopefully behind us. This is an urban area with population density that cannot support more cars.

I am dismayed that the only option listed in your survey is meter parking. Free, time limited (1-2 hours) parking should be considered. This will encourage customers to return to University Avenue businesses. Having time limited parking will discourage light rail commuters from filling these spots

I am glad you are asking for input.

I am not opposed to parking on side streets for university ave businesses. I would like to see sides streets (such as herburne) marked as 2hr (residence exempt) and enforced with tagging and towing.

I am saddened, The city was warned of this issue years ago. No/poor parking is and will kill what life there is on University.

I am torn between wanting University to function as a thoroughfare and wanting it to be more pedestrian- and business-friendly. I think it would be good to remove bicycles from the already complex mix by offering a bicycle route parallel to University, one block north or south of it.

I am very disappointed in the continuation of bus lines on University Avenue... totally defeats the purpose of the light rail, in my opinion.

I am worried about small ethnic businesses that lack adequate parking space. Please stop charging them obscene amounts for street improvements that messed up their businesses so badly. You are going to put them out of business, which would be a true tragedy and community disservice.

I appreciate having the opportunity to provide input in this important decision. I am not overly concerned about slowing up general usage traffic, but I am greatly concerned to what will happen with emergency vehicles and all the large vehicles - tractor trailers and delivery vehicles on University. Reducing to one lane of traffic will surely hamper their travel more so than it has already been hampered by intersections that are difficult to navigate, i.e. right turns from south bound Fairview to west bound University.

I appreciate that the survey mentions cars/parking, bicycling and walking. With light rail--which is great!--walking & bicycling need to continue to be high priority along with better parking. Thanks!

I believe that single lane traffic would create a lot of frustrating backed up traffic and drivers

I cannot believe that even more money is being wasted on a Parking Possibilities Project.

I currently only drive on University put would consider biking instead if it was safe.

I did not check Paid parking spots on University Avenue in q.19 because I feel they should be free.

I do not want University Ave and the surrounding neighborhoods to become like the next "uptown" parking debacle. I haven't had any problems finding parking to go to businesses on University that I want to frequent; many of the businesses are just useless. The residential streets should absolutely NOT be given over only to residents. Leave it like it is and tell the businesses to change their business so people WANT to go there.

I don't like the narrowing of the street east of Rice and University for the tracks, it is slightly dangerous and can slow things up. But realize there isn't much choice here. But to have that all the way along would make travel very difficult and spill it over to neighboring streets.

I don't understand why this is even being discussed. When the light rail was still in the planning stages, the loss of parking was discussed and if it was going to be a huge issue, an alternate for the light rail should have been constructed and leave University alone.

I don't want to sacrifice two travel lanes in each direction on University Ave for parking. Additional parking can be made available for smaller business units on side streets and near the alley.

i drive the avenue, sometimes begins a bus. If you reduce to one lane, how will emergency vehicles get through? I can't believe you are asking these questions AFTER the green line is completed!

I feel some areas of University could be one lane with added FREE parking. I disagree with parking meters. I also feel very busy areas should remain 2 lanes. More crosswalks should have flashing ped cross lights.

I frequented businesses on University during the construction period and I thought the parking situation would improve once it was done; but is almost as discouraging now as it was then, maybe worse in some ways.

I have always been able to find parking for the businesses I visit on University Ave. As a neighborhood resident, I rarely travel on University, but rather take residential streets to get to lots or side streets. Perhaps the side streets between University and Sherburne could be looked at for improved parking conditions or metered parking rather than looking to University Ave for additional parking.

I have great sympathy for the small business owners on University. This was a problem that they foresaw and now they are feeling the threat to their livelihood. What sort of parking lot options do we have? What buildings are in line for demolition that could allow some extra managed, perhaps

even metered, new lots?

I have never struggled to find parking before, during or after light rail construction. I honestly don't know what people are up in arms about. On-street parking would be good. Paid parking ensures that there are spaces available, and I'd honestly like to see that. University also needs to be more ped/bike friendly.

I have two concerns. My first concern is that I do not want to see any parking meters on University Avenue and my second concern is that I do not want to be forced to buy a permit sticker to park in front of my house.

I hope there are public meetings before any decision is made as I believe any changes will affect our neighborhood negatively

I hope they are change meters, in addition to accepting plastic

I like the idea of having extra parking available during non rush hours.

I live here because it is central to other locations in the Twin Cities, which means that I require easy-in and easy-out via University Avenue. Parking seems to be more of a problem with commuters who take the Green Line LRT than a lane of traffic posing as competition. I do not agree that removing a lane of traffic would be a correct move to solve a parking problem. Perhaps permit parking would be better for residential streets?

I live in a building on University Avenue and there is not enough close by parking. It is a real problem.

I live very near a popular "park and ride" corner. Add three parking meters for local businesses and let the rest sort itself out. People in MSP need to adjust to big-city life. When I choose to drive to Axman, or Midway Books on Univ Ave, I can ALWAYS find someplace to park, even if it requires a block of walking. That's part of city life! Otherwise, there is a bus and a train that will take me there. If you can't put up with city life, move to a small town and stfu!!!

I look around and see very little parking issues on University Avenue. In fact, I have co-workers who reside in the subburbs who tell me "The light rail is great. You can park anywhere along University Avenue and take the rail to downtown." This tells me parking is not currently a problem.

I love to bicycle. I own three bikes. I would never, ever, ride my bicycle on University. There is way too much going on there. I used to shop a lot on University. No more.

I never have any problems parking at any of the business I visit on University Ave, but I would like to see the signals re-timed to allow pedestrians easier access across the street and bike lanes for when I want to bike to destinations on University.

I never have problems finding parking along University Avenue when I need to

I prefer that small metered parking lots be built on each block so traffic lanes can be left as is to avoid creating snags in traffic.

I really really hope any alternative analyses show the increase in car travel time if we remove car lanes. Has there been any thought given to relocating the stormwater "green trench" catch basins? That's where all the parking spots were lost to.

I regularly bike University, and if it was bike friendly, local businesses would benefit. With public transit and biking, why would you drive? More parking will be available as more people choose other transit options.

I regularly visit a number of businesses on University Ave and I don't really feel like finding free parking is very hard. There are a ton of parking lots. That said, I think between 94 and the frontage roads there are plenty of options for cars that are looking for the fastest way to get somewhere. So I'm in favor of plans that will make the street more walkable and bike friendly.

I see no reason why safety should be jeopardized in implementing any of the options. Zoning should require that new businesses and housing provide off-street parking, as well as sufficient set-back to make walking (and even biking) safer and more pleasurable.

I selected safe bicycling because I currently avoid riding my bike on University Avenue because I feel it is unsafe. Would this problem be better or worse if there were more parking on University Avenue?

I strongly disagree with this proposal. As a resident who uses University Ave almost daily, this would force me to use other options in going to restaurants, getting groceries, etc. Making parking and cutting down University to one lane is not a good choice at all.

I tend to drive along Uni ave because I don't feel safe biking or walking near the street. Too many motorists disobey traffic laws and signs making it dangerous for everyone and I feel safer in my car. I would like to see the avenue become more ped & bike friendly - that's my larger concern rather than parking.

I think a major part of the parking issues along University could be helped by a program to CLEARLY mark the places along the avenue that have off-street behind businesses and create alley-based parking areas in sections of University that don't have them now.

I think adding paid parking on University makes a lot of sense to help businesses and provide a buffer between traffic and pedestrians and bikes. I would use it occasionally.

I think it a mistake to design for lazy behavior. People might complain about it but they can readily

park a few blocks away and walk to their destination. We should take the lead and socially engineer that behavior as it inevitably will be that way in the future.

I think it poses a safety risk to cut the lanes down, rush hour, merging, and the apathetic views of pedestrians by motorists sound like a great mix! People already clog up the intersections because they 'have a green light' but traffic is backed up, which even further messes up an already chaotic situation.

I think metered parking is a terrible idea. If you are trying to encourage a park-and-ride feel for the train, having to pay for parking would be ridiculous. The point of the train (to me) is to cut down on driving from everywhere. When I use the train, I take buses to get to University Ave. We should be encouraging people to use more public transportation by making it more accessible. Although, this may not be the proper outlet, I think a bus should run down Fairview Ave. To get to any buses that can get me to University Ave from my house, I have to walk a half mile (either to Snelling or to Cleveland). There are several apartment buildings along Fairview that should have better access to get to University. As I stated before, the more convenient public transportation is, the more people will use it. I know I enjoy the benefits of paying less for getting to work or around the metro area. The more people can learn the benefits about using the bus system, the less people will be driving to work. Get money from the metro transit system, not from cars parking along University.

I think that if traffic is restricted to one lane, you will just push traffic off of University Avenue and onto residential streets in that area.

I think that paid parking on University that reduces flow of traffic on university is a categorically huge mistake as there are enough flow of traffic issues as it is. Apparently the people coming up with ideas do not ever drive these streets in rush hour, nor do they live in the area.

I think that the bicycling and walking options on University Avenue stink right now. With the light rail in place, it is important that this road be pedestrian friendly. Highway 94 is right there for cars that want to go fast, there is not reason to make University a superhighway. I think you should take out one lane and put in one lane for cars and one lane for bikes.

I think the city needs to plan parking ramps strategically placed in intervals up and down University. There are enough empty lots and businesses that this could easily be done.

I think the way it is now is best. Unless you can add more free parking along side streets of Buisnesses to increase buisness

I think this survey did not allow me enough options to express my true priorities. I believe both businesses and residents must have needs met, with some compromise perhaps. I believe U Ave should accommodate pedestrian, bicycle and vehicle traffic. I ride a bicycle in the area of U Ave often but rarely on the street itself.

I think we should consider a parking lot for each block these could be metered.

I think you need to look at section by section there is no one size fits all.

I use the Midway Shopping Center most days - it has really suffered since the University rebuild! The Shields Ave/Snelling Ave intersection is a major problem. It is in the wrong location causing major intersection snarls at both University and St. Anthony Ave intersections. These three sets of lights are not sequenced and at certain hours of the day the Shields intersection is often completly blocked and cars can neither enter nor leave Midway for several changes of light sequence. The center of Snelling should be CLOSED, eliminating left turns out of Midway to go south on Snelling (thru-traffic plus local loads). South-bound traffic should be routed out of Midway on Pascal (which carries local traffic only). Traffic movement within the Midway parking area should be by a one-way circuit, again to keep the traffic flowing and avoiding the need for pedestrians having to watch for traffic moving in more than one direction (Remember the recent death on Snelling due to multiple traffic movements). The Midway part may be beyond your control but it should be discussed with whomever has responsibility for the traffic subsystem, because it directly impacts activity on University.

I used to love biking on University, but not since the light rail has come in and taken up space.

I usually only shop along University if there's a parking lot. It is horrible for small businesses though. How can we support small businesses if we can't even find a spot nearby. It's a Catch 22 really. For those driving on University, one lane would be horrific during rush hour.

I want to see comfortable walking and nearly equal safe crossing to public transit as well as smooth, fast public transit.

I would like to see both safe walking and biking along the avenue.

I would like to see some park and rideL ots for LRT trips

I would like to visit more businesses along University (both by car and by transit), but parking is a concern. I also believe that University is such a high traffic area that it is important to keep traffic moving. I would like to see parking along side streets, but I think it would be nice to have ramps/lots along the route to park and ride - similar to some of the Blue Line park and ride options near the airport and Ft. Snelling/ MOA. I don't live directly on the Green Line, but it would be nice to get to the Green Line and then hop a bus or train for the day and check out businesses between St. Paul and Mpls, and visit the U of MN for concerts or activities.

I would love to be able to bike along University Avenue. Unfortunately it is too dangerous. I end up shopping in Minneapolis in Stadium Village and Dinkytown because there are safe bike routes. When I take the train, crossing the street is very dangerous. I have to cross at least two lanes and

sometimes four lanes just to get to one side of the street. Cars rarely are looking for pedestrians.

I would love to see permit parking on our street

I would vote yes for city parking ramps if parking is a problem.

I'd love to see parking lots available next to business building, that way people can park near their destination. There are many emptied, vacant building scattered on University. Please make use of those spaces versus meter parking. The residents here cannot afford experiencing challenges of parking and having to pay to park! Thank you!

I'd much prefer that the city work on easy access to parking on side/cross streets.

If anything evaluate timing of lights for lightrail east of Snelling. It sure is slow with all of those extra stops.

If light rail is to succeed, we must move away from the "car is king" focus. Light rail should have priority thru the corridor. Cars should be of least concern on University.

If metered parking occurs each pole should also be a bike parking spot too. I also want to see ENFORCEMENT by police of the state crosswalk laws on University Avenue. Uni could be a great street, we are almost there!

If parking is allowed on University plowing and winter maintenance would be a nightmare! Please don't allow it!

if the plan for light rail access and higher density housing was not adequate to support businesses, how will restricting traffic in the area make this better? slower and inefficient transportation, whether bus or car will not help, unless so many people eventually avoid this area, and then the congestion improves. but that doesn't seem like a very good plan for businesses either.

If there were the equivalent of a park&ride lot along University, I wouldn't mind parking and taking the rail.

If traffic is calmed and the street is friendlier to all modes of transportation, I believe it can reclaim that real neighborhood feel again. It is endlessly amazing to me the variety of businesses in that area.

If University is going to be narrowed to one lane each way, I would like to see a lane turned into a dedicated bicycle lane with a median separating it from traffic to make it safer--NOT more parking.

If University were to be reduced to one lane of travel in each direction, bike lanes must be added in order to decrease the number of motorized vehicles further!

If using residential streets, it is important to have good lighting as well for safety it getting to and from your car.

If we had to put parking spaces in one of the driving lanes in either direction - they should be restricted to non rush hour times. There are many side streets that could be and are used by bicycles. They do not need to use University. If they have to use University they should be putting them on the light rail!

If you add parking to University Avenue, consider that, in addition to slowing the rate of travel in the remaining driving lane to the rate of a city bus or a bicycle occupying the full lane, you add the hazard of people attempting to parallel park on a busy street. Given how bad many drivers are at that task, you'd be adding even more traffic slow-downs. Encourage FREE sidestreet parking with time limits. Add commuter lots for light rail, if necessary. Keep two lanes of moving traffic on either side.

If you are genuinely trying to force the use of the train then limit the auto traffic and be done with it. Stop lying to the businesses and telling them that customers will be back when we all know that if you can't park you won't patronize.

If you want to test the "one lane for driving" concept, simply block off what would become the parking lane for a month in winter. You will cheaply have your answer if the plan for one driving lane is feasible.

I'm still not convinced that University Ave couldn't fit protected bike lanes in addition to on-street parking and one travel lane. The current system with 0 bike infrastructure and the occasional green "share the road" sign is pretty ridiculous - not even advanced bikers use University Ave, and it's one of the only continuous east-west streets.

In areas with parking shortage, the city could buy open lots for metered public parking instead of reducing the lanes on Univ Ave.

In my opinion, there will be increased road rage and possibly escalation up to the point of violence if University Avenue is reduced to one lane if the high traffic volume and consistent intersection blocking issues are not addressed. I have personally witnessed physical altercations between drivers who are trying to cross University Ave with those who are blocking the intersection.

In order to reduce traffic on University Avenue, high preference should be given to safe and pleasant walking conditions. With small children, walking to destinations on the Avenue simple feels dangerous - especially crossing University. I often prefer to drive for the safety of my children.

In terms of equity: people who are walking are the most vulnerable transportation system users - if we'd like for them to safely cross University and access transit and businesses we should be thinking

about them, and prioritize them. The safer walking is the more welcoming it will also become to other people and users

In this area of growing density, we need to continue the move toward prioritizing alternatives to cars. The LRT is a great first step. We need to deincentivize single-occupancy drivers.

It is very difficult to park on Feronia Ave during the day due to workers at Episcopal Homes.

It seems that both sides of the street in St. Paul are Night Plow. This is hugely problematic. Can something be done about this? Street parking on University & Raymond during the winter months is a huge headache.

It would be very nice to have metered parking and improved notification that the train is coming when trying to cross university.

It would help if there were a different street for the semi trucks, particularly those that turn to the right onto narrow streets from left lane of University ave.

It's so hard to move east/west in St. Paul as it is with Grand and Summit as two of the biggest and busiest streets being only one lane. Don't take away University, too, the only other main street in that direction that could have a somewhat normal flow of traffic.

I've never had a problem parking at University businesses. I have had an issue with heavy traffic, and reducing to one lane would make that problem an even bigger one.

Keep bicycles off University Ave! They're taking over too much street areas already! The round abouts for bicycles are ridiculous and a waste of money!

keep bikes off of university sign to say so and that charles is the bike route only. Like truck routes

Keep business parking off residential streets. create parking lots on blocks that have vacant building

Keep two lanes to ensure accessibility. Build a few parking ramps. Do not encourage bicycle traffic on university, make a bike route on a parallel street. Removing lanes for cars will result in more traffic on 194 and further hurt business on university. Also relocate the 16 route. Wastefuk to have a street car and bus route running in tandem.

Keep two lanes. Bikes belong on Charles. It would be too dangerous. If university was 1 lane I would likely not visit businesses.

Leave it how it is please. Give my neighborhood a chance to recover first before tearing into it again.

less congestion at university and snelling would be great

Let's not turn University in to a bottleneck. Decreasing lanes on a MAJOR thoroughfare to give space for on-street parking seems to be foolish when there are so many parking lots already in the area.

Let's slow the car traffic -- especially the semis that travel on University and Turn North at Malcolm. I have been nearly killed -- twice -- as a pedestrian by these fast moving Semi Tractor Trailer combinations.

Light rail has changed the neighborhood for the worse, by orders of magnitude. We now have much heavier truck traffic 24/7 and also many more buses. The Green Line does not benefit us in any way. In 2015 we will being assessed about \$7,000 for reconstruction of Raymond. We are deeply disappointed in the end result. Raymond is no longer a liveable street due to noise and congestion. We are bike commuters but Raymond is not safe for bicycles. The Met Council never listened to our concerns and has totally lost our respect. We will be moving out of the neighborhood in the next year or two.

Light rail has effectively made that part of town undesirable to me and I'll stay far, far away from it and all businesses on it.

Light rail is almost always severely under utilized. University Avenue's second lanes, if turned into parking lanes will force traffic on to residential streets. Is this what Saint Paul wants?

Lights should be set so that light rail has priority for green lights.

Making it one lane would cause me to avoid university at all costs

Making sure that Emergency Services response times a long University Ave are the fastest, safest possible.

Manage Vikings game parking

Many of the businesses along University are small businesses, especially the closer to Rice Street one gets. Parking meters may adversely affect those small businesses as many of its customers may be of lower economic ability and paying for a meter may deter those from shopping at those small businesses. Auto drivers should be strongly encouraged by difficulty of travel to switch to light rail use.

Many people feel unsafe or unwelcome parking on side streets of University Ave. Parking limited to certain hours when traffic is light could minimize disruption. It will take time for people to establish a sense of comfort visiting.

Maybe best to not treat University as the same kind of street for the entire stretch from Marion to Minneapolis!

More bars / nightclubs. Less big box. More small grocers / clothers etc. Can we get more street front stuff in the Target lot?

More parking will help companies along the light rail to gain business and stay afloat.

Much of the traffic which should be on University is now diverted to streets which were not designed for the increased traffic as University was.

My biggest concern is to maintain adequate residential parking on side streets, especially those blocks immediately off University. Businesses should also provide parking solutions for employees without expecting them to park in the neighborhoods.

My concern is all the weaving of lanes on University now. I know the street an where the lanes are but in the snow I will not know how to find them and I know that people unfamiliar with the weaving will be driving in the wrong lanes.

My other concern with parked cars along University Avenue- kids could easily dart out from around a parked car into moving traffic and people in wheelchairs will be blocked by parked cars at intersections. University is such a narrow street now. It doesn't sound safe for anyone- people exiting parked cars, kids, people with wheelchairs.

Need to create safe travel to university. I have seen Students walking from UST to the green line along cretin and it is now safe. Need to have safe sidewalks and paths

No free parking on University Avenue please

No metered parking this is St. Paul not MPLS.

no paid parking! our taxes already paid for these roads.

No parking on University during rush hour.

none. good luck with this.

Noone will want to frequent these University ave. businesses if it's even more difficult to get there, besides parking. We shop on the ave. a LOT and dont have any problems with parking at these establishments. We have more problems getting to/from our home, whether driving, biking or walking...

Not enough parking for customers which cause them to park on other business/private property parking.

Not everyone who needs parking is lazy. Need options for the mobility impaired as well!!

One traffic lane would be a disaster. What really needed is a parking facility for LRT commuters -- one near Lexington, Snelling, etc.

One travel lane with Bus 16 traffic and snow is asking for gridlock. Even as a transit supporter adding parking pack is not going to fix the issue. There will be parking but it will take too long to reach the parking and nearby businesses.

Paid parking??? Just another slap in the face to the business owners. Who will pay when you can go to a mall for free parking?

Parked cars create a barrier between pedestrians and the road making the pedestrian experience more pleasant. They also signal that University Ave is not primarily an arterial street. It may once have been, but the construction of the Green Line has made that decision for us. It is now a street for businesses and people rather than fairly rapid car traffic, or a reliever for the "freeway"

Parking do not need to return to University Ave.

Parking enforcement

Parking is currently more than sufficient, especially on side streets - issue is not availability, but public's ignorance of this fact

Parking is not a concern. I have lived in the Midway for almost 20 years. We know where to park. There is plenty of parking. We don't need to incumber traffic any more. We need the light rail to run faster and to have ANY sort of safe means of bicycle traffic to get to Minneapolis. St. Paul has none. Minneapolis has many options. Minneapolis has less parking and more businesses and they thrive. They have better multi-modal transportation options and are looking to expand. Saint Paul needs to catch up. We are getting left behind.

Parking is not a major issue if a person doesn't mind walking a few blocks.

Parking is not important!

parking isn't a problem--slow traffic and long long red lights are a problem

Parking meters should be enforced til late evening and be priced high enough to ensure a good amount of turnaround and minimize redundant car traffic from those searching for an open spot.

Parking near corners of Univ Ave on north and south streets is dangerous and obstructs cars wanting to turn. Perhaps on those north south streets at least one side of road should use more "no parking here to corner" signs right near Univ Ave.

Parking on one side of University with a two-way bike lane on the other side seems to be a great

option. Pushing the bike lanes and parking closest to the curb should make walking along University more comfortable too.

Parking on University should be free.

Parking on university will result in more collisions, longer traffic delays, more poluution from idling cars, narrower streets in the winter resulting in more dangerous roads, increased traffic fpr neighborhoods resulting in lower property values. This is a terrible idea, plain amd simple. If businesses want to be on university they either need to build their own parking or build multi-use buildings where residents can walk to their stores.

Parking on university would make it a much safer street.

Parking ramps are needed.

Parking should absolutely be paid - stop subsidizing car drivers with free parking. Even better if the pricing can be both high and variable depending on time of day.

Parking should be priced in a dynamic market driven way to ensure that only the people who absolutely need to bring cars to University Avenue will do so. We need to be discouraging unnecessary car trips.

Parking was an issue before light railnow

Parking would be more important than traffic speed, but pedestrian safety should be highest.

Parking would be very nice for Univ Ave, and would be an added buffer to pedestrians on the sidewalk. Please strongly consider fitting bike infrastructure in this corridor. I bike regularly and it is very unpleasant in the skinny lanes. Even a skinny, 4-5 foot wide bike lane could fit between a parking lane and regular lane.

Pascal is too busy already! I wish another round about would be build by our house. I fear for my little kids. There are people pulling over and just loitering in front of our house already. I don't like that and wish it was more neighborly. Tow trucks also drop off random cars in front of our house and I rather dislike that as well. I wish there was LESS business traffic by our house and in our neighborhood!

People need to adjust to inner city living, which involves more mass transit and less personal transportation.

People need to stop complaining that they have to park a block away and walk. Get over it! You live in a city!

Permits would be oppressive to our house guests.

Please - at the very least - no parking during rush hour. However, you should allow overnight parking for residents.

Please address public safety / EMS-police-fire access to disabled vehicles, injured pedestrians, crime scenes, etc. when making your decision.

Please consider concerns of renters equally with those of property owners. We all call this neighborhood home.

Please consider congestion at major intersections such as Snelling and Lexington when considering reducing traffic lanes. There are already times when traffic backs up significantly, even in non-rush hour times.

Please do not change the current plan, the current traffic is fine. NO change!

PLEASE do not reduce the number of driving lanes on University, it's bad enough as it is now.

Please don't do this. It would be a massive mistake and we'd just change it back. I empathize with the businesses that complain about the loss of parking, but let's get smart about that. On Grand and Victoria, parking was an issue. But they didn't say, you know what we should do, let's cut out the middle turn lane on Grand and make this traffic so impassable that cars will line up for miles. No, they built a parking ramp. When the light rail proposal was passed on University, the district councils and the city conducted traffic studies. Those traffic studies determined that reducing University to a single lane in either direction would be crippling. Even if the businesses think this will help them, it won't. Traffic will be so bad that people will just avoid University entirely. I, for one, would strongly consider moving if this happened. Don't do it!

Please keep two lanes of traffic in both directions. Buses already block one lane when they stop. The bus along with many other issues would make university dreadful and stop me from going near it so support any of the businesses.

Please keep Univ Av as a major transit option--not a storage setting for parked cars.

Please monitor traffic from 3-7 and realise reducing lanes is not the answer!!

Please put the most effort and improvement into making University Ave. safe and comfortable for pedestrians and bicyclists. I'm a businesses owner of the University corridor, and I've intentionally created parking for bikes at the expense of cars with great results.

Please refer to my answer to question 17.

Please remember that winters with high snow falls narrow existing roads, including University Ave. Univ Ave needs to have 2 lanes.

Please stop discriminating against cars. Mass transit isn't feasible using light rail - there's nowhere to PARK your car and I live too far to walk and the bus is way inconvenient.

Plowed snow will most likely interfere with parking spaces after a storm, so if created they will be rendered useless for some time during the winter. The loss of room for cyclists would far exceed any advantage gained by businesses having customer parking, which in most cases can be addressed in the rear of businesses.

Police on bike from 6pm to 9pm.

Poor driving, aggressive driving all along University.

Prior Ave at University Ave is unmarked and causes confusion between traffic turning left onto University Ave (from North and Southbound Prior) and traffic continuing on Prior Ave. Is there one lane or two? Should I wait in the left lane or the right "lane", if I want to continue on Prior? If I wait in the left, it allows traffic to turn right onto University. If I wait in the right, I'm guaranteed to be able to cross without being blocked by cars going around left-turning traffic. Add to this the impatience of truck-driving types heading into and out of Menards, and it is really an unpredictable and dangerous driving experience. I can't imagine being a pedestrian or cyclist at this intersection.

Prospect Park, near University has incurred increased residential parking issues post LRT. The LRT is a fabulous addition which should be encouraged over parking.

Provide at NO COST 24 hr parking permits to residents that live on the residential streets that can prove residency on that street. Others pay for permits limited hours from 9am to 4pm. Enforce the parking permits.

Providing parking spots for businesses on University will not ease congested residential parking. That problem is due to transit riders using residential streets as a "park and ride" lot, not from business visitors.

Reducing to one driving lane s a terrible idea.

Reducing University down to one lane would reduce accidents, opportunity for reckless driving and would create safer interactions for pedestrians and cyclists, PARTICULARLY IF THERE IS A PROTECTED BIKE LANE.

Reducing University to one travel lane in each direction would kill University traffic and further impact University Ave business.

remove the barrier on Lexington Ave to allow cars to cross Charles ave. I support the bike lane but, do NOT support the closing of the Lexington / Charles intersection. Additionally, this parking issues should have been thought about before the light rail went in. Parking meters are Not needed on

University ave. The train has been operating for less then 6 months, let the dust settle before even thinking about making changes (and spending tax payers money)

Residential street parking in my neighborhood is now crowded with people from elsewhere leaving their cars so they can take Green Line. Makes my parking and parking for my visitors a problem.

Residential streets north of University and South of Minnehaha have become a complete mess due to the choices made surrounding Light Rail Transit. It broke the neighborhood.

Safe biking is the most important concern.

Safety and comfort for pedestrians and bikers should be prioritized over convenience for cars because of what is at stake. Pedestrians and bikers are more susceptible to the elements and feel more viscerally the "lack" of amenities than people protected in their vehicles. I would simply add that there should appropriate handicap parking for people who are physically unable to walk far or bike.

Saint Paul, should learn the old Minnesotan motto: "If it's not broke. DON'T FIX IT." Saint Paul should also learn, that when a thief tosses large amounts of money at you, you should ignore it since there will be terrible strings attached.

See above about frustrations, road rage, and one lane during non-rush hour times.

Shuang-Hur does not have enough parking spaces for when it is super busy on weekends, and University eastbound just before Dale Street does get clogged up. Perhaps a municipal parking ramp at this intersection could help relieve weekend grocery shopping traffic, and also serve as a Park & Ride for workday communers.

since there is not width enough of the avenue, it could & should be converted one way, perhaps up to half of he conflict could be dissipated with this strategy, the other way could go on Charles, Territorial Road, 4th Street, Minneapolis has done part of this job already, st paul has been late, very late & making mega micro urban planing & transportation strogles, it is egocentric the proposal to add car parking to this avenue, is self-centered in the automobile model, i do not discriminate, but put the dam car on parking ramps, facilities & charge car user a fee, period, making the avenue one way is one of the best ways of dealing with this problem

Small parking lots every couple blocks would benefit local businesses and light rail riders.

Some businesses have dedicated parking that is under-used while other businesses have no dedicated parking. having on-street parking is convenient, but they need meters to keep people from parking there all the time. Changing dedicated parking lots to shared parking might help too.

Speed up LRT. In the future, move store fronts to University Avenue, do not let the big box retailers

have a huge parking lot in front of the stores - move them closer to I-94.

Streets surrounding the 'parking lot' that Marshall Avenue has become are a nightmare. Beware of easy answers. If you squeeze traffic off a major thouroughfare it must go somewhere, as cars do not just disappear. That traffic will speed down residential streets instead.

thank you for asking for community/neighborhood input.

thanks for asking. not having to worry about parking would make me more likely to choose Univ ave businesses.

That stupid light rail line screwed up traffic. You bastards lied and said it would reduce congestion!

The absolute highest priority (in my opinion) for any neighborhood development project is to make sure the people on foot feel safe and comfortable. Owning a car is a privilege as is have city infrastructure to support lots of vehicles. I'd encourage the city NOT design University to cater to a privileged demographic. As a car owner I would encourage the city to make city-planning decisions based on the needs of lesser privileged folks even if it means that I'll be inconvenienced later on by my having the privilege of owning a car.

the city just spent money on converting charles ave to a bike, do we really need another one on university ave.

The city of Saint Paul should be working to make it easier for people to use the light rail and other mass transit options as a means to get people to businesses on University Avenue.

The Goodwill development at Griggs and University stands as an example of why the absence of on-street parking will lessen the chances for successful transit oriented redevopment along the avenue. The majority of frontage for that parcel was given to a 50 car surface parking lot, more than for the building itself. If on-street parking had been allowed, some 20 spaces would have been present, leaving more land for productive uses.

The light rail should have priority at lights and intersections. All other vehicles should yield to the light rail. I am discouraged when I see a bus traveling along university faster than the train.

The limited means to turn and access side streets and the backed up traffic are the major reasons drivers shy away from University Avenue. We told you this would occur, you didn't listen, now deal with it!!

the LRT retrofit on University ave was poorly designed, and known issues should have been addressed during construction were not. the proposal for removing 1 lane from both East and West will make University avenue even worse and more dangerous, this winter will prove this out. dedicate a North side street to University (possible Thomas) as the ALT bike route. This will assist in

keeping the cyclists safe and off of University.

the money used to develop this survey should have been donated to the charitable organization "Snow and Ice Relief Fund-Save The Roads!"

The most important thing is to make sure that people who live near University Ave never have problems finding parking near their homes; second to that is business accessibility.

The planners of the Green Line failed miserably by not putting in designated open, scattered surface parking lots; perhaps similar to Park & Ride lots that exist in the suburbs, although not as large as most of those lots. It would have been ideal if there was a free surface lot every 2nd or 3rd block. I think that would attract more rail riders and they would probably even pay to use the train. Walking several blocks to a bus (that may or may not be on time) then taking it to the train (that may or may not be on time) is inconvenient, inefficient, time-consuming and will be downright cold in November, December, January, February and possibly March. I don't believe anyone should have to pay for street parking on University Ave. unless metered parking was already in place prior to the light rail construction. Businesses and drivers have already been inconvenienced enough with the construction of the Green Line. Furthermore, recent assessments to those affected property owners along the line is just another fine example of the government shoving their near-sighted agenda down the throats of those left to pay for their idiocy. Those costs should have been added into the entire cost of the project and spread out amongst all taxpayers. What's another 2.2 million on top of a billion tax dollars anyway?

The regular parking office for University between Prior and Fairview has been targeting meters in front of Keystone Food Shelf for weeks now. Food shelf management and others have complained to SP police but no improvement, or dialogue.

The residential area is not well lit at night and residents are not comfortable walking long distances at night when they cannot find a parking space if they are returning home after working late or going to church or a event example the Ordway, upon return home you may have to walk a long distance, the parking availability is unpredictable. A special provision should be made in these circumstances to give a special parking permit to residents to ease the congestion these will also give the residents a sense of safety in their own neighborhood.

The safest bike lane space is between the parking lane and the sidewalk. If there is no parking, then a buffer space between the motor vehicle traffic lane and the bike lane or cycle-track. A cycle track lane should be grade separated slightly from the motor vehicle traffic lane and the sidewalk.

The shortage of one lane will cause higher traffic due to buses, cars merging into one lane and bicyclists. It becomes too chaotic and will be very unfamiliar to people who don't travel often or to elders who drive and will increase the chances of accidents occurring on University thus holding traffic back even further.

The street must feel comfortable for walking. That should be the #! priority and having parking on the street will help with that.

The survey is hardly neutral and is skewed toward favoring one traffic lane on univ ave.

The traffic was very congested even before LIGHT RAIL but now its taking close to a half hour from Rice to Snelling Avenues

There already is heavy traffic on University Avenue. It is absurd to think that adding parking and biking would make the area better. If University is changed to one lane with parking and/or bike options I will do the complete opposite and avoid the area. Emergency vehicles and the ability to get to injured and hurt parties is more important than adding parking and bike lanes. What if it was your mother who needed assistance?

There are a number of defunct spaces along the University corridor. Turn these into parking spaces instead of taking driving and biking lanes from the road. Putting commuters, cyclists, and busses all in the same lane would be a huge mistake, and a dangerous one at that.

There are already nearby streets with designated bicycle lanes.

There are areas of University with under-utilized alley parking, and empty lots that can be used for parking without disrupting the streetscape. Make University more walkable, comfortable, and safe, and people will be more likely to park a block away from their destination.

There are huge expanses of empty space still along University Avenue. Some of those expanses could be turned in to parking garages.

There are many on-street parking spaces along University that are not used. It's not a problem yet.

There are many people turning right at intersections along university. Even with two lanes, there is a lot of congestion. University at Fairview going east is always problematic. Changing that to one lane with a right turn lane would be a nightmare. I would not drive that route. My business would actually be taken away from University Avenue, even with the added parking.

There has been talk about giving light rail trains the green light advantage and this was also discussed prior to implementation. It seemed like they pushed this project through and are now working out the details on the parking and stoplight issues that should have been considered more comprehensively as they all impact each other and ultimately the businesses and residents along the Avenue.

There is currently more than enough parking around University. If more is needed when increased development happens, then underground spaces could be built or some combo of private municipal lots. The light rail can bring people from lots to businesses if need be. On street parking

seems to be pretty regressive in terms of solving an issue without a problem at this stage.

There is no incentive for folks to take the light rail when they can travel along University Ave and get to wherever they are going faster than the light rail, because two lanes of traffic flow in both directions. As a biker, I don't feel safe biking along University because there is no extra space for bikes due to the car lanes.

there is no longer enough geographic area to allow parking, this was caused by the light rail, the solution lies with the light rail.

There is plenty of FREE parking in parking lots throughout the corridor. Not one business is going to complain if you parked at Wal-Mart and walked to Hoa Bien or vice-versa, unless specifically marked (which many are not). Or if you parked at the Hmong Market on Chatsworth and walked to SA across the street. There is no need to further congest University Ave by reducing it by two lanes to accommodate parking. There is plenty of parking within 1 block of ANY business on University. I think this main issue is due to the fear many people have of the neighborhoods University passes through. People don't want have to park on Farrington and walk a block to University. Those people would rather be able to pay and park in front of their business destination, eat their pho and get right back into their cars and not have to "worry" about their walk back to their car. I think that is the biggest reason for this push, which, I my opinion is sad.

there isn't any parking for people that live in adjacent neighborhoods who want to use the light rail to go to a game

There isn't enough parking near ANY Green Line station. You have to consider how people GET to the LRT. I am lucky to be in walking distance of the West Bank station, but I have heard many people say they'd take it to work if they had a place to park their car.

there should be more shared parking among businesses on the avenue

There should be parking lot consolidation along the corridor to make more land available for development. Parking meters should exist in more places on University Avenue itself, and at least some off-street lots should have paid parking.

There usually are adequate spots in designated lots and/or adjacent street parking

There will never be enough parking for everyone. Peoples expectation for immediate access drives this conversation. It becomes unrealistic

This is a problem that was foreseen by residents and business and was ignored. Why are you just realizing that there's a parking problem on University because of the light rail?!! Why are there still so many buses? Biking isn't safe in any scenario and in the single traffic lane plan would interfere with traffic even more, unless a bike lane is put in (is there room?). I don't want off-University on-

street parking compromised either, and I don't want more traffic on my street because University is too congested. I'm angry that this issue was ignored and the city planners went ahead with the transit line despite the residents and business owners concerns! There really doesn't seem to be a good solution for business owners who want parking for their businesses and the residents who live around the area. Perhaps the long-term plan was that many go out of business to make room for hidensity multi-use developments that would include off-street parking. That seems to be the only solution.

This project seems to be an additional revenue item for the City of St. Paul. Aren't the property taxes and right of way assessments enough money for the coffers? Changing parking to use business that previously had parking until the green line appeared, are the ones being hurt. Again, where was the planning.

This should have been debated and resolved before the light rail went in. maybe if you would have listened to the business owners along the avenue, you would have had a solution before it was built. seems like you're trying to find a solution a little too late...these businesses have been through a lot and now when they are starting to close down because of parking issues, you start to look at it. how can you expect new businesses to come in or these businesses to expand if their customers have no place to park. i would not patronize a business if I have to search for a parking spot...not worth it!

This should have been debated before the green line was approved; more street parking might work on weekends or non-rush hour weekdays but how much gas do you want to be wasted while people idle in congested traffic because there's only one lane?

This thought comes from people as usual who don't live near University or need to drive on University or you would know one lane both ways is not acceptable or workable.

This whole thing is a lying, dishonest attempt to push your desired outcome, which is to steal our second lane of University Ave. That parking didn't disappear by itself - YOU TOOK IT while you were busy screwing up the LRT. Now you're trying to twist that into an excuse to take our traffic lane - NO WAY! You're just going to have to come up with the money to pay for the snow removal after you screwed up the LRT so badly - yes, your real ulterior motive is blindingly obvious here. BUT YOU BROUGHT IT ON YOURSELF. NOW YOU DEAL WITH THE CONSEQUENCES, and you don't get to mess with the two traffic lanes each way on University Ave.

Too bad the light rail is so poorly designed -- that is doesn't have the HIGHEST priority to move FIRST among other vehicles along University Avenue. Who picked this location???????

Too bad you didn't put the light rail along 94 instead. It seems no one thought ahead to all these other problems.

Traffic is bad enough. Don't harm the community even more by reducing traffic even further.

Train traffic should be the only mode concerned with speed. LRT should be capable of switching traffic lights to time with their arrivals at intersections to let them decrease travel time between the downtowns.

Travel time is the main issue I hear from everyone I know regarding University Ave, that is what needs to worked on, not paid parking spaces.

Treat University Ave like the city neighborhood it is. Use some of the available land parcels to build a few parking lots or ramps (like they did on Grand Ave and Victoria St in St Paul). Make them open to the public, and charge a parking fee to recoup the costs over time.

Two side residential parking on side streets that still cross University impairs the increased flow of traffic.

University Ave is a MAJOR thoroughfare and by making that a one line will make people not want to drive on it. Not to mention that those of us that live in the area and use it on a daily basis will be very frustrated by the amount of time that will be added to get around. Imagine how congested it would be during fair time. I understand the need for parking that is why parking lots of ramps should be spread up and down University instead of street parking. Just makes more sense than on street parking.

University Ave is between 1/4 and 1/2 mile of a major through road (94) that should take cars/trucks the majority of their trip (wherever they are going to or coming from). 20mph design speeds, parking cars, crossing pedestrians, etc are all components of high quality urban environments that prioritize pedestrians over thru-movement of cars. It would be nice to squeeze in some bicycle facility on University, but not necessary.

University ave should have a bike lane it's entire length. Currently, they can use traffic lanes. (but I would think that would be pretty risky behavior). So many bicyclists are using the sidewalks which is making it unsafe for pedestrians.

University Ave. needs more parking space for commercial businesses, but I don't think it is necessary for it to be metered.

University Avenue is too busy to only have 1 lane of traffic. It would actually take business away from the businesses if there were only 1 lane of traffic because people wouldn't want to deal with the traffic to get to those businesses on University

University Avenue will evolve. The kind of uses and businesses that are there today will change. The question is really what kind of businesses and other uses do we want to encourage via parking policy. Change is already happening as property values rise. Transportation is a catalyst for development. Perhaps we should consider parking lots on each block as properties become

available.

University is already pretty congested, and adding parking would just create more of a hassle for commuting

University is ripe for development of all types and could be a major haven for carb fueled transit over fossil-fueled transit. Please please invest in the planning measures and policies that will make the Central Corridor great for generations to come!

University needs to provide access for bicycling in the area between Aldine and Vandalia, there are no good alternative routes.

University should remain 2 lanes each way for the length of the avenue. We were promised that when the light rail took up the parking lane. Travel would be a nightmare with only one lane each way, too many trucks use this avenue.

Utilize all of the abandoned and empty lots around University for extra parking, Keep the fastest possible travel time for cars, buses and delivery vehicles on University. I feel the light rail should have been built above ground on University for more room & faster travel time. That way it wouldn't have to stop at the lights and could go faster than 40mph. Just my opinion.

victoria/univ...NE corner..assinine to have two parking spots, so near train station and usually used by brownstone employees....with snow plow furrows it narrows the street . at least meter those two spots with 2hr max or eliminate parking there...They can park in lot on sherburne/victoria like everyone else...also whats to stop a rail rider from parking there while they commute downtown? Stupid to permit parking so near Univ but stupid is as stupid does.

Walking northbound on Dale and crossing University Avenue, the sight lines are not good, especially for northbound vehicles turning west onto University--they can't/don't see pedestrians well until they're almost on them. I don't know what could be done to change/remove some of the things that block the view, but it is a very pedestrian-unfriendly place to walk and I've seen and experienced close calls. I expect it is similar in other high-volume University Ave. intersections. (I didn't experience this same problem before light rail was put in.)

We already have parking issues in Prospect Park because of all of the people who park here from elsewhere and then walk to University Ave for work or leisure, to get the bus or light rail.

We already have too much parking and in congested areas, parking should come at a cost to deter adding additional vehicles and creating less safe, less pleasant bike/ped experiences on the corridor. If businesses/customers want parking, make them pay for it.

We also need designated parking lots to park our cars to catch the train. Buses are too infrequent on Lexington.

We as residents already have problems with parking spaces due to rentals, apts, & neighbors who have more than one car, we don't need any more problems.

we could have had 5000 leather lined, gold plated, electric buses for the cost of this debacle. Buses have steering wheels and brake pedals. They can alter their routes. They have drivers who are aware of what the passengers are doing and can actually get passengers to pay for the ride. The buses were made in America. Buses never kill pedestrians. How much are the lives of those killed by the train worth? We eliminated essentially all on street parking for no increase in carrying capacity and a loss of speed. I guarantee that moving the much, much greater mass of the train takes more energy than moving a bus down the street. There is no measure of transit effectiveness that shows improvement. All with the loss of ALL parking. Cut our HUGE losses and tear out the tracks. Quit selling buses short.

We could have had an extra lane all around the metro on 494 & 694, but no..

We had to deal with construction; enough already. Cannot fathom that meter parking will make or break a business. meter parking will make for tougher driving travel time and risk of accidents. I FAVE AS IS.

We have an issue with business customers and commuters who, when parking on residential streets, obstruct driveways. It's especially a problem in winter months when snow piles narrow the useable width of the street. People who park on residential streets need to be educated on parking regulations and offending parked cars need to be tagged and towed - Educate and enforce. Too many people are too often obstructing residential driveways. When asked or confronted, parkers are unaware of the 9 foot clear rule - 4 foot radius of driveway plus 5 feet.

We have been subsidizing cars and car travel with free or cheap parking. As we move to greater density, we need to subsidize transit and safe walking and biking. The car is not going away, but we need to focus urban investment in more than personal automobile transportation options.

We need a parking ramp and/or a park and ride.

We owe it to the businesses who toughed it out during construction of the Green Line to make their businesses accessible again to the public traveling in cars.

We should be concentrating on making university avenue safe and pleasant for walking and shopping, not faster to drive on.

We've made a huge investment in transit on University Avenue. There's a freeway blocks away that's dedicated to cars traveling through that corridor without making stops. Let's make University a great place to be and make it easy to stop at the many great businesses along the corridor. That means calming traffic and making it a better place to walk and bike. And if street parking helps

accomplish this, I'm all for it!

What about alleys? City should plow so we can have safe parking in alleys and less people that need to use street parking

What about bike lanes??

What about putting up a handful of parking ramps along the Stretch of the Light Rail line?

What about south or north side parking depending on time of day? le one side of university has parking, one side doesn't. Do some traffic studies to determine direction of most car travel. The other side gets parking.

What will they do in the winter when it snows 12' to 24' inches of snow? There is no place to plow the snow. Do you really think they will hire a couple dozen more people (plus more equipment) to remove all of the snow when this happens, and it will. This is Minnesota!

When I shope on the avenue I either drive, ligt rail or walk. I have no issue with parking most lots are close or a block away,

while we were concerned about commuter parking on residential streets near stations, we have not yet seen problems from that

Who would have known that you can't put a tram in the middle of a main city street. Take away parking, then tax the piss out of the businesses. Great!!!!

why didn't you go underground when you made the light rail system?

Why is bus still running when train is going? Thank you for adding north south bus service, like on lexington ave. Worried about reroute during snelling ave construction next year, where will all the cars go? should have safe bike parking spots at light rail stations, people could bike there instead of parking on side streets and walking to the station. the bells at the rail stations are really obnoxious, find a way to make a bit more pleasant and make sure they ring for the minimal of time, plus, fix immediately when they get stuck in the "on" mode and ring incessantly. thanks for this survey!

Why wasn't there more thought on this issue before the light rail was put in. Now you want to rework the sidewalks and waste more money which the city doesn't have.

With all the cross street being close off due to the light rail getting around is already difficult enough. We do not need University Ave to go down to one lane each way. All this is going to do is cause more backup on the road during rush hours and weekend.

With all the vacant parking lots and buildings along University, can't you utilize that space for people to park and go to local businesses?

Work should be put into building a safe place where people don't feel intimidated and afraid to utilize public transportation.

Would like to see parking permit only on residential streets in the neighborhood.

would like to see "park and ride" on university so more people would take the green line.

Would mainly like to see parking restored to provide buffer for pedestrians and to provide parking for small business customers.

You need to better protect resident street parking. When the Turf Club has a show - I can't park on my street. We were told the city would be changing parking restriction on our black during the planning phase of the Green Line at a meeting held with residents at Central Baptist Church. No changes were made. On game days as have cars on our block using it for parking. Yet as a resident I'm expected to pay \$45 to be able to park my 2 cars and have one guest permit each year - plus pay the right of way taxes. Yet on Gopher and Viking game days - or when the Turf Club has a show - I can't park on my block.

You'd be insane to try to bike Univeristy - Charles is a joke for an alternative should have been Thomas which is wider and goes past Snelling

You're already taxing people for stupid assessments due to light rail that isn't fair, now you want paid parking? City is nuts to even think about that option. Shame on you!

Appendix D: Zip Code Area Maps

