# Harriet Island to South St. Paul Regional Trail

# MASTER PLAN

October 2012 Revised August 2014

# Acknowledgments

The contributions and support of the following individuals and organizations were instrumental in the creation of this plan, and are gratefully acknowledged:

Metropolitan Airports Commission: Pat Mosites Riverfront Corporation: Gregory Page US Army Corps of Engineers City of St. Paul Public Works Bruce Elder Sewer Engineer Mike Klassen Transportation Planner Emily Erickson Sustainable Transportation Planner Dakota County Planning Department John Mertens Kurt Chatfield City of South Saint Paul Christopher Esser Parks and Recreation Director John Sacci City Engineer National Park Service Susan Overson Great River Passage Planning Task Force.

#### **City of Saint Paul Parks and Recreation Staff:**

Don Varney Ellen Stewart Anne Gardner David Ronzani

Prepared by: St. Paul Department of Parks and Recreation Design & Construction Section

October, 2012 Revisions/supplemental info. Aug. 2015 \*



# Table of Contents





Table of Contents	3
Introduction	4
Background	6
1. Property Ownership and Acquisition Cost	s* 8
2. Stewardship Plan	10
3. Demand Forecast *	11
4. Development Concept *	13
5. Conflicts *	25
6. Public Services	34
7. Operations	35
8. Citizen Participation	36
9. Public Awareness	36
10. Accessibility	37
11. Natural Resources	37
Appendix	39
Trail Project Context Map / Existing Trails	A1
Trail Alignment Map / Adjacent Land Cover	A2
Trail Alignment / Wetland Resources	A3
Public Participation Process	A4-A6
Letters of Support	A7-A10
Dakota County Support Resolutions *	A11-A12







Multi-State Mississippi River Trail

# Introduction

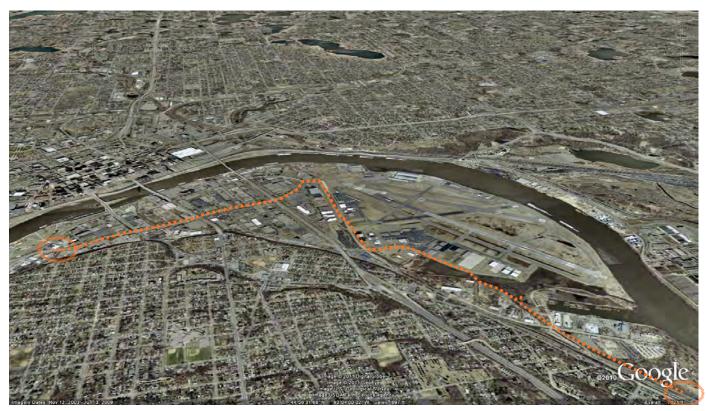
The Harriet Island to South St. Paul Regional Trail (HISSP) will be a 3.7 mile long\* public transportation and recreational linking trail corridor that will connect Harriet Island and Lilydale Regional Park and their trails to the south portion of the City and beyond to Kaposia Landing Park in the City of South St. Paul. In addition to the Mississippi River Trail (MRT) in South St. Paul, the trail will become a part of four existing St. Paul systems:

1. The existing inter city trail system that provides both transportation and recreational trail connections between city public parks.

2. The Great River Passage, St. Paul's planned vision for a comprehensive riverfront park system that will synergistically connect the natural and urban ecologies of St. Paul.

3. The Mississippi National River and Recreation Area (MNRRA) a National Park encompassing 72 miles of Mississippi River basin.

4. The Mississippi River Trail (MRT) is a multi-state transportation and recreational trail that begins at the headwaters of the Mississippi River and extends through ten states on its way to the Gulf of Mexico. MnDOT is supporting the trail and recognizes that the goal of developing a multi-state national trail brings both quality of life and economic benefits to St. Paul and the entire metropolitan region.



Aerial view of trail within the context of the City of Saint Paul.

Beginning with a connection to Harriet Island/Lilydale Regional Park the trail will, with a few notable exceptions, utilize existing public rightof-way to create a continuous off road bicycle and pedestrian trail. The trail will be built to meet current safety and accessibility standards and will provide a safe transportation route for bicyclists and pedestrians coming from South St. Paul and St. Paul's West Side neighborhood to make connections to other regional parks and trails and to Saint Paul's downtown business district. The City of Saint Paul Department of Parks and Recreation has prepared this master plan for Metropolitan Council review and approval.

The 2040 Regional Parks Policy Plan describes the role of the master plan in the regional park system and requires that any project proposed for funding in the Metropolitan Regional Parks Capital Improvement Plan (CIP) be consistent with a Metropolitan Council approved regional park master plan. This master plan was prepared to identify a feasible trail alignment, present property ownership and other construction and operation issues and to identify reasonable approaches to completing the trail.

This master plan addresses the content requirements for Regional Parks and Open Space Master Plans for a *Linking Trail* as outlined by the Metropolitan Council's *2040 Regional Parks Policy Plan* adopted February 2015.

The master plan allows the City of Saint Paul to be eligible to apply for funding to implement plans for the amenities identified.

# Background



There is currently no off-street bicycle commuter trail connection between Saint Paul and South St. Paul. The Harriet Island to South St. Paul Regional Trail will connect major sections of the existing regional bike commuter and recreational trail systems and eliminate many current and future potential safety hazards, principally bicyclist conflicts with vehicles and trains. Both cities have significant investments in their parks and trail systems and the opportunity for the development of a connection provides enhancements that serve the region as well.

Harriet Island Regional Park Levee Entrance



Wayfinding Kiosk at Harriet Island

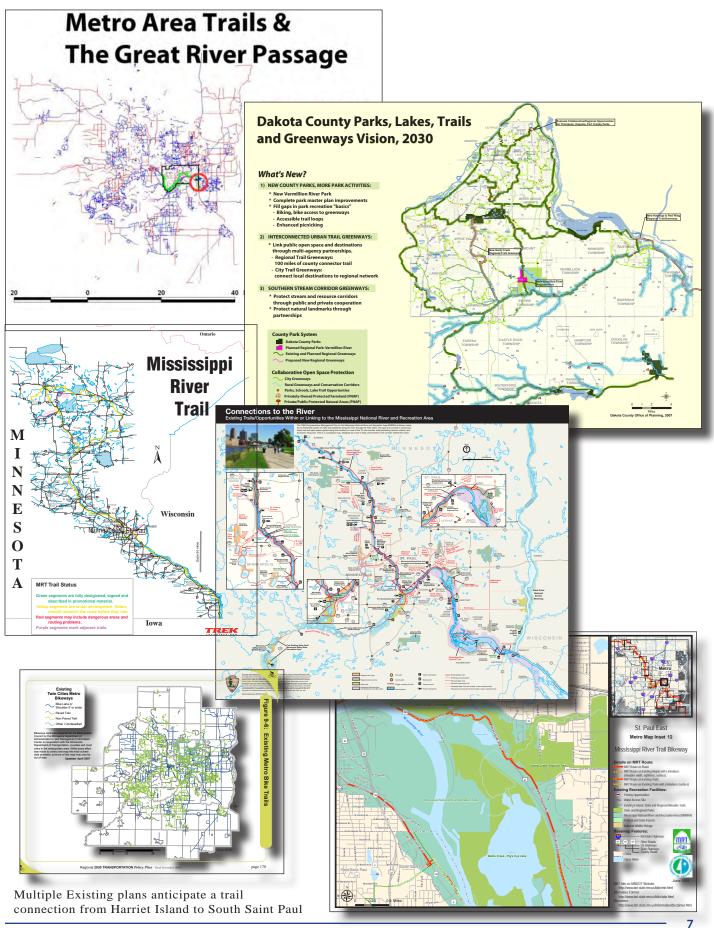
Discussions have been under way with planners at Dakota County and the City of South St. Paul and both parties are anxious to team with Saint Paul on the planning, construction and operation of their respective portions of the proposed regional trail.

Saint Paul has researched and selected a feasible route for the trail. Beginning with a connection at Harriet Island and Lilydale, the trail will, with a few notable exceptions, utilize existing public right-of-way to create a continuous off road bicycle and pedestrian trail. The trail will be built to meet current safety and accessibility standards and will provide a safe transportation route for bicyclists and pedestrians coming from South St. Paul and the St. Paul's West Side neighborhood to make connections to other regional parks and trails and to Saint Paul's downtown business district.



The proposed trail connection will be part of multiple existing long term commitments to strengthening the metro area's alternative, sustainable transportation and recreational trail system as shown on the trail system maps on the following page.

Harriet Island Regional Park Plato Boulevard Entrance.



Harriet Island to South St. Paul Regional Trail Master Plan

# 1. Property Ownership and Acquisition Costs\*

The selection of a feasible route for the Harriet Island to South St. Paul Trail maximizes the use of existing City Rights of Way. Additional easement requirements needed for trail construction can be acquired with low or no costs. The trail would begin at Plato Boulevard and Water Street where it will connect with the Harriet Island's existing trail and the Cherokee Regional Park trail. We have studied the use of the Plato Blvd. Right of Way with the Public Works Traffic Planners and despite a number of difficult existing conditions there appears to be sufficient options for trail placement within this right of way.

The next section of the trail will utilize the existing flood control levee that runs north and south along Holman Field airport. This property is owned by the City of St. Paul and as part of the flood control system, is operated and maintained by the Public Works Sewer Division. There are several bike and pedestrian trail facilities that are on existing levee structures for example on Harriet Island Regional Park trail. As long as the U.S. Army Corps of Engineers (C.O.E.) guidelines are followed and the plans develop in collaboration with the Sewer Division, the trail placement on this City property should be straightforward.

The trail will need to cross a single track section of rail line that runs parallel to the levee. This section of track has clear sight lines and will allow development of a safe track crossing facility that will require a rail crossing easement with the rail line owner, Midwestern RR Properties Inc. Additional easements with Midwestern RR will be required for two crossings near the South St. Paul -Saint Paul border.

Summary of Anticipated Acquis	sition/Easement Co	osts				
					Project Cost	
Property Owner	Length of Trail	Width	SF	Cost	C	Cost
City of St. Paul (ROW)	8,000	15	120,000	0	\$	-
St. Paul Flood Control Levee (ROW)	2,800	15	42,000	0	\$	-
Metropolitan Airports Commission (1)	4,950	15	74,250	891,000	\$	-
St. Paul Port Authority (2)	1,400	15	21,000	252,000	\$	-
Midwestern Railroad Properties (3)	160	15	2,400	28,800	\$	28,000
Real Estate Administration *					\$	10,000
Appraisal Services, Title Work, Closing Costs					\$	20,000
Total Easement costs.					\$	58,000
1 Verbal agreement with MAC for allowing tra	il development alon	g road w	vith no acc	quisition requ	ired	
2 Agreement with St. Paul Port Authority for tr	ail alignment withir	n their pr	operty in	the vicinty of		
3 Acquisition cost shown but more likely to be c	an easement or licer	nse.				
* Assumes some fee for document preparation	even if there is no c	ost for e	asement.			

8 Harriet Island to South St. Paul Regional Trail Master Plan



Road Right of Way available for trail through MAC easement agreement.



St. Paul Port Authority Land available for trail



Trail terminous at South St. Paul's Kaposia Landing Park.



Bike & Ped Bridge in South St Paul connects to Dakota Co. Trail Systems.

## Airport Easement:

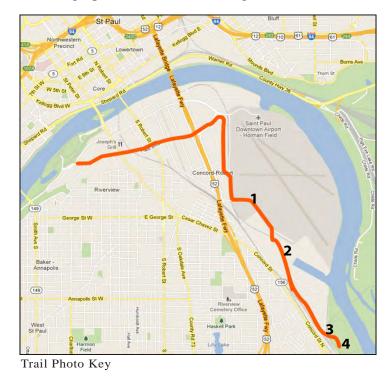
The trail will cross Airport road and require securing a trail easement or license agreement with the Metropolitan Airports Commission (MAC) to use land on the east side of the road for the trail. Discussions with a MAC representative were favorable for this trail development with the stipulation that it meet all airport security requirements. We do not anticipate that acquisition will be required for the trail placement.

## Port Authority

The Saint Paul Port Authority owns multiple land parcels south of the airport and they have approached the St. Paul Parks Department with an offer to use portions of this land for the placement of the trail. The City's use of this land will be accomplished either by easement agreements or land ownership transfer from the Port Authority to the Saint Paul Parks Department.

## South Saint Paul

The trail will parallel the existing rail right of way through to the Saint Paul boundary. The trail will need to cross several RR tracks as it enters into Kaposia Landing park. Because of heavier train traffic on these lines, a bicycle and pedestrian bridge will be needed to provide a safe crossing. The construction of this bridge will necessitate easement agreements and collaborative design process with the Chicago & Great Western railroad



9

# 2. Stewardship Plan



Samuel H. Morgan Regional Trail; Operated and maintained by St. Paul Parks and Recreation.

The City of Saint Paul, the City of South Saint Paul and Dakota County own and maintain the trails at each end of the proposed new trail. They will cooperatively manage the regional trail portions that are within their respective jurisdictions. Management responsibilities will include operational management, safety, law enforcement and emergency services. Trail use will be open to the public year round with no non- residential uses or revenue collection for the use of the trail. Should such uses occur in the future, revenues collected will be utilized consistent with the adapted Recreation Open Space Development Guide/Policy plan. The completed trail will likely become part of the Multi-state Mississipi River Trail.

# 3. Demand Forecast \*



Based on the Metropolitan Council Annual Use Estimate of the Metropolitan Regional Park System for 2013, Lilydale and Harriet Island Regional Park received 786,100 visitors and Big Rivers Regional Trail received 132,000 visitors. Since 2010, overall park use has increased in St. Paul by 19% and in Dakota County by 10%. Data for all metro parks indicates that trail visits in 2013 have increased by 10.1% from 2012.

The Metropolitan Council Regional Parks and Trails Survey 2013 shows that walking/hiking and biking are rated as the top activities for regional parks and trails. The surveys also indicate that trails provide important access to other activities within a park such as swimming and fishing. According to MnDOT, the number of individuals using bike trails for transportation is on the rise: "In 2000, more than 10,000 people biked to work in the Twin Cities". Minneapolis estimates that; "2.6 percent of commuting trips to work and school in Minneapolis are by bike".



The Harriet Island to South St. Paul trail connection will become an important part of the City and region's bicycle network. The trail is included in a Citywide Bicycle Transportation plan. The network of trails that can be accessed from the HISSP trail is extensive and expanding as the both Saint Paul and adjacent municipalities continue to implement its non-motorized transportation system. Primary connections will be made to the existing Harriet Island Lilydale Regional Park Trail and the Cherokee Regional Park trail completed in 2012. These trails establish further connections to the Samuel H. Morgan Regional Trail via the Wabasha Bridge. The re-constructed Lafayette Bridge contains bicycle and pedestrian lanes on the Northbound (East) side of the bridge. From the bridge trail, connections will be completed to the Bruce Vento Regional Trail and other trails on the east side of Saint Paul. Trail use estimates listed below are based on existing Metropolitan Council estimates from 2010.



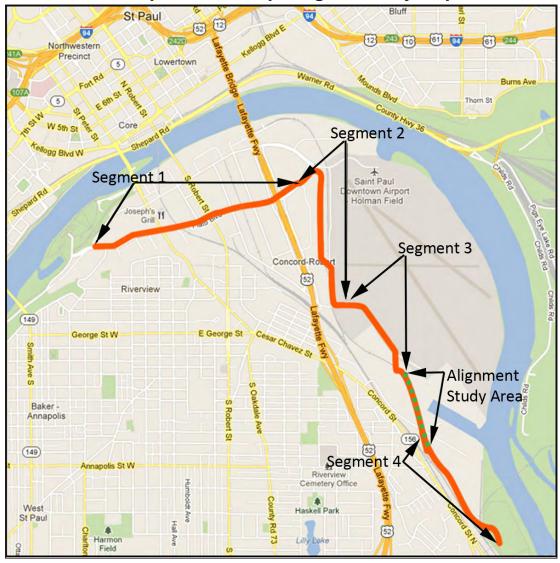
- Harriet Island, Lilydale Cherokee Regional Parks had over 1.13 million visitors in 2013.
- The Sam Morgan Regional Trail connects directly with the Mississippi River Boulevard trail, a part of the Mississippi River Gorge Regional Park which had over 2.56 million visitors in 2013
- The South St. Paul connection leads directly into the recently completed Kaposia Landing Park where additional trail connections to other South St. Paul and Dakota County destinations can be found.
- Big Rivers Trail at the western end of the Lilydale trail had over132,000 visitors in 2013.

## Mississippi River Trail use projections

Mississippi River Trail, (MRT) development in Minnesota is supported by MnDot as one component of their multi-modal transportation planning strategy. With its multiple connections to other riverfront trails and its close river proximity it is expected that the HISSP trail will become an important segment of the MRT. The development of the MRT is considered a long term project and with MnDot and NPS partnerships Minnesota's portion is likely to continue to be at the forefront of the trail's development and use for the near future. Appendix X

#### National Park Service MNRRA

The HISSP trail will be part of the network of trails that lie in close proximity to the river and within the National Park System's Mississippi National River and Recreation Area. (MNRRA) The trail will support a key NPS goal of increasing non-motorized access to the river for park visitors as part of the MNRRA Alternative Transportation Plan (ATP).



#### Development Concept Segment Key Map

12 Harriet Island to South St. Paul Regional Trail Master Plan

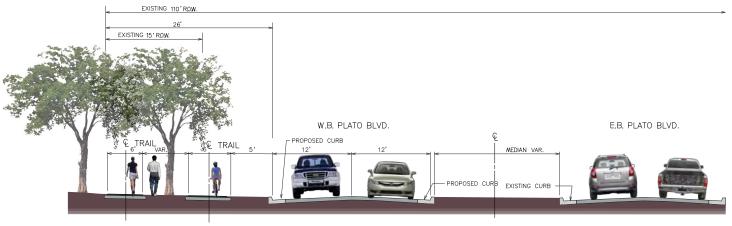
# 4. Development Concept



## Segment 1: Harriet Island to Airport Road

The overall trail alignment is illustrated in Appendix A. The development of trail segment 1(see pages 14-15) will utilize the existing right of way along Plato Boulevard. This will require modifications to the existing road lanes at some portions of this segment. Where there is sufficient space present, it may be necessary to narrow the median and shift the north curb enough to provide a wide enough boulevard. Depending upon the details of the trail, the estimated cost for this

segment is \$ 1.3 M and includes road modification, trail construction, traffic signage and landscaping.



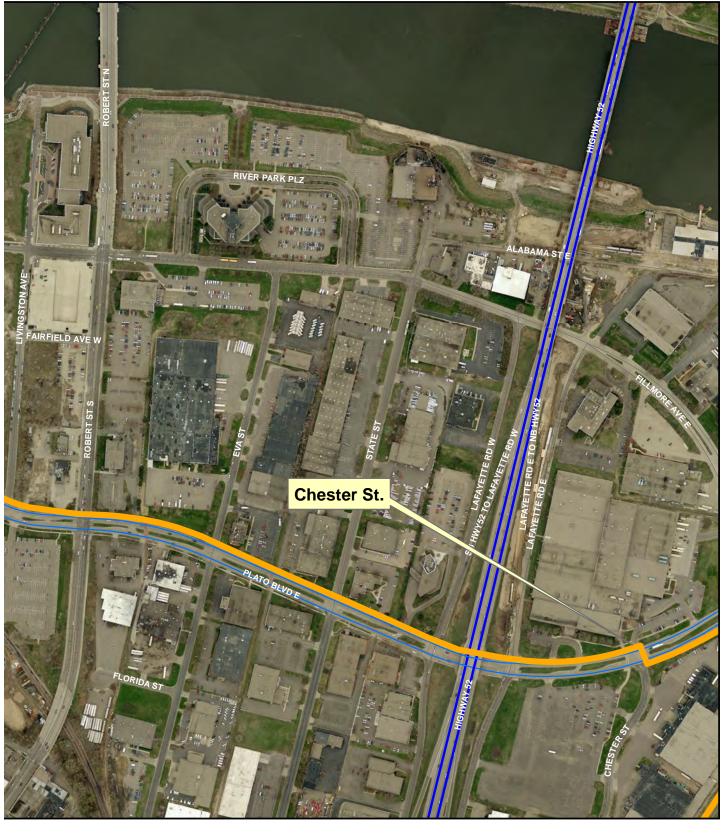
PLATO BOULD. SECTION TYPE #1



**Plato Boulevard:** Creation of a separated bike and walking trails, or a combined trail located along the west-bound right of way along Plato Avenue. Type #1 would widen the boulevard to provide space for a bike route, while the existing concrete sidewalk would remain.



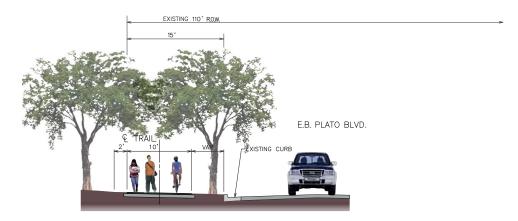
Harriet Island to Chester St. ~6,750 L.F.





Harriet Island to South St. Paul Regional Trail Master Plan<sup>15</sup>

Some sections of trail installation on Plato Blvd. will require different configuration strategies. One goal will be to preserve existing boulevard trees as much as possible. Options for the trail position will depend on the specific conditions within each block of the Plato Boulevard trail segment. Having sufficient right-of-way partially simplifies the trail placement. Maintaining road function requirements, preserving adjacent property driveways, creating safe, signalized and un-signalized intersections and



PLATO BLVD SECTION TYPE #2 the railroad crossing at Plato and Starkey St. will all require careful design and engineering strategies possibly including traffic calming measures; bump-outs at intersections; raised intersections and raised crosswalks. Close collaborations between St. Paul Public Works traffic planners, adjacent property owners and railroad authorities will lead to a trail section design that meets established trail standards and coexists with other City functions.

Harriet Island to South St. Paul Trail Segment Cost Summary										
ltem	S	egment 1	S	egment 2	Se	egment 3	Seg	ment 4 (SSP)	Pro	ject Sub totals
Site Preparation	\$	660,180	\$	81,615	\$	60,610	\$	100,000	\$	902,405
Lighting and Signals	\$	300,000	\$	720,000	\$	194,000	\$	41,000	\$	1,255,000
Trail Construction	\$	268,000	\$	296,055	\$	222,330	\$	136,000	\$	922,385
Bridge and approach		N/A		N/A		N/A	\$	1,569,000	\$	1,569,000
Boardwalk		N/A		N/A	\$	268,000	\$	268,000	\$	268,000
Site Furnishings	\$	37,800	\$	17,100	\$	82,800	\$	9,000	\$	146,700
Landscaping	\$	28,575	\$	18,200	\$	3,920	\$	18,000	\$	68,695
Segment Subtotals	\$	1,294,555	\$	1,132,970	\$	831,660	\$	2,141,000	\$	5,400,185
Notes:										
Estimate does not inclua	le De	esign, Engine	erii	ng, Contract	Adr	nin., Public	: Art,	Contingency.		

16 Harriet Island to South St. Paul Regional Trail Master Plan

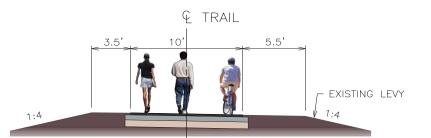


## Segment 2: Chester St. to Eaton St.

Segment 2 will utilize the top of the flood levee that runs adjacent to Airport Road. Other flood control levees have been designed and used for trails in St. Paul. The City's Public Works Department, responsible for the operation and maintenance of the levees, will allow the trails to be built on the structures as long as C.O.E. levee operations standards are met. Design of the trail will meet all necessary Public Works and Corps of Engineers requirements. The cost estimate for this segment, including a lighting system, trail construction, traffic signage and landscaping. is \$1.1 M.



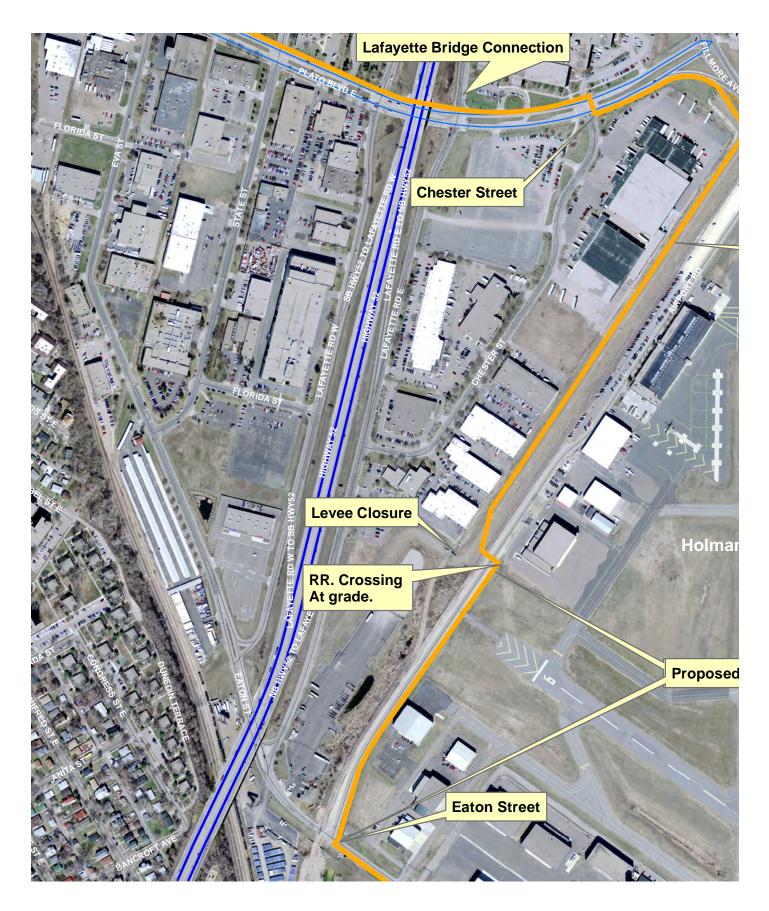
Corps of Engineers design guidelines are well established and were used the levee trail on Harriet Island. The trail surface as well as any landscape treatment will be part of the design discussions with the C.O.E. and MAC. There are limitations to the planting options, especially for trees and shrubs which are only allowed in areas that have at least 3' of 'overburden' soil above the core of the levee prism. Grass plantings are allowed with no restrictions so there is a possibility that the levee could be converted to a fairly extensive praire style planting. There are establishment and maintenance challenges with this option. Careful consideration will be given to the levee planting plan from both a maintenance and bird habitat perspective given its close proximity to the airport. The elevation of the levee provides possibilities for scenic views of Downtown, the river and the airport.



#### LEVEE SECTION

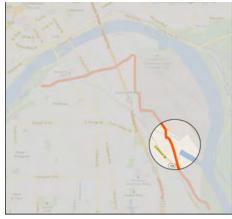


Levee view from Indain Mounds Park



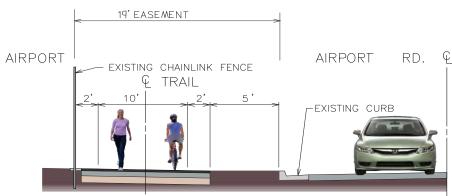
Chester Street to Eaton Street ~4,900 L.F.





## Segment 3: Eaton St. to Barge Channel Rd.

Segment 3 begins with descent from the top of the levee to bypass a closure structure (#7). The trail will cross a single set of railroad tracks owned and operated by Midwest Railroad Properties. This 'at grade' crossing will take advantage of unobstructed sight lines up and down the track which, combined with a very low volume of low speed train traffic, will help insure a safe rail crossing.



Airport Easement Section





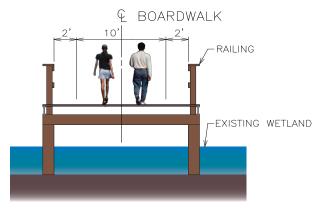
From this location, the trail will cross to the east side of Airport Road and utilize an easement with the Metropolitan Airports Commission (MAC) to construct the trail along the east edge of the road. This will require shifting the existing security fencing. The trail will continue off-road until it reaches Eaton St., where it will utilize an at grade rail and road crossing to the south side of Eaton St. From there, it will continue adjacent to Eaton street, again making use of MAC easement rights for the trail

To make use of available easement opportunities, the remaining Saint Paul portion of the trail will continue on St. Paul Port Authority (SPPA) property, which they have agreed to either transfer to Parks Department ownership or grant easement rights, most likely, at no charge to the City. The exact trail alignment will continue to be under study while the Port Authority works with their business clients to modify circulation and property access in this area. A short segment of trail will require a boardwalk crossing of wetlands, also owned by the SPPA. This segment is estimated to cost \$ 830,000 and includes; security fencing, wayfinding signage, and a boardwalk through the wetland area.

Airport Road showing proposed trail location



Wetland crossing Boardwalk location



Boardwalk through wetland area.



Barge Channel Road crossing option in study area.


**Barge Channel Road** currently has low traffic counts and is mostly used by heavy trucks. The businesses that utilize the Southport Industrial District are poised to make changes to their operations which may result in increases in both truck and rail traffic circulation at Barge Channel Rd. The entire area is under study by the SPPA so the final trail crossing location and alignment throught this area will be made only after operational effects and safety considerations are considered. Trail alignment will utilize road and rail crossing standards to arrive at an optimal trail crossing configuration that provides clear sight lines and safe passage for trail users.

**Boardwalk through Wetland**: A boardwalk will be installed to traverse the wetland as the trail departs from Eaton Street. See Appendix A3 for location. Boardwalk construction will be done in a way that meets all safety standards and minimizes or eliminates negative wetland impacts. The trail will then continue along an easement on St. Paul Port Authority property before it crosses Barge Channel Road and connects to Kaposia Landing Park in South Saint Paul.



Eaton Street to Barge Channel Rd. ~5,200 L.F.







## Segment 4: Barge Channel Rd. to Kaposia Landing Park

This section of trail (See map on pages 26-27) is outside of Saint Paul's city limits and will be completed by Dakota County / South St. Paul. Both South St. Paul and Dakota County have expressed a strong desire to work with the City of St. Paul toward their goal of connecting the City's Bicycle and park resources. A joint powers agreement between the agencies will be used to allow the two Cities and Dakota County to seeking funding for the completion of the trail as a single project. The connection to South St. Paul will require the construction of a bridge over the railroad tracks to provide a safe crossing of the high traffic freight rail line at the northern end of Kaposia Landing Park. The City of South St. Paul and Dakota county have both listed this trail connection an important priority in their park and trail system.



Dakota County has estimated the cost for the construction of the bicycle and pedestrian bridge and the trail segment within their jurisdiction to be about \$2.1 M. They have committed to work with Saint Paul on the completion of the trail segments within their jurisdiction. To avoid an interim, incomplete, dead end trail condition, Saint Paul, South Saint Paul and Dakota County will jointly seek federal construction funding for completion of the entire length of the trail, most likely through Surface Transportation Program (STP) grant funds. The remaining funding needed to match Federal Grant funds will have to come from City, County, MET Council and any other available eligible grant fund sources. (See page 7 Dakota Trail System.)



# 5. Conflicts



Airport Road Right of Way Room for the trail will be between the fence and curb.



View of Levee from Airport Road



Eaton Street intersection

#### Agreements needed

#### MAC

Several discussions with MAC have yielded positive and supportive results. The construction and operating conditions that MAC will require for the trail to utilize their right of way should be easily met. Their primary concerns are security, lighting conflicts and vertical obstacles. As the design progresses, an agreement will clearly define the parameters and limits to the trail's alignment.

#### Saint Paul Public Works

Saint Paul's Public Works department has jurisdiction and therefore significant control over several aspects of the trail's development. Preliminary discussions with the City transportation planner about the use of the Plato Boulevard right of way have concluded that there is sufficient right of way for trail development. Through careful re-configuration of the road lanes, an off road bicycle trail can be added without significant impact to the traffic flow in the vicinity. See Cross Section Type 1 on page 15.

#### **Port Authority**

The Saint Paul Port Authority (SPPA) owns several parcels of land important for the completion of the trail. As part of the planning efforts for the Great River Passage Master Plan, the Parks Department and the SPPA discussed several key land and easement agreements that will support key objectives of the proposed GRP Master Plan including the Harriet Island to South St. Paul trail connection. Segment 3 of the proposed trail route includes several parcels that are in transition. See Southport Alignment Feasibility Study Area on the Segment 3 and Segment 4 alignment maps. The City will continue to work closely with the SPPA as their client/lease holder's plans develop further. Some preliminary engineering will be necessary for the easement agreements to be drawn up in detail. It is expected that trail alignment selected will be safe and compatable with the Port Authority's business development goals. At this planning stage Most important is the agreement that the trail will be an important City and regional asset that will take advantage of existing Port Authority property and avoid costly acquisitions.



Barge Channel Road to Kaposia Landing Park (~ 2,400 L.F. South St. Paul)







Track Crossing Plato Blvd. & Starky St.

#### Bridges vs. 'at grade' crossings

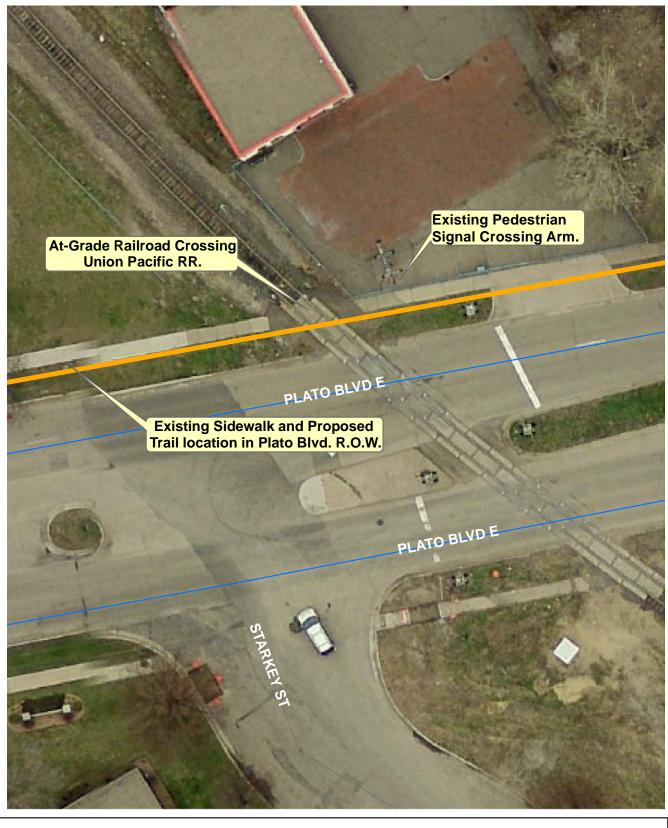
Safe bicycle and pedestrian crossing of railroad tracks depends on multiple factors including clear sight lines for the trail user and the railroad operating engineers, the speed and volume of the rail traffic at the crossing, and the presence of crossing arms or other signals of approaching trains. In addition, the surface conditions of the crossing can contribute to safe travel across the tracks. These conditions are determined by established railroad standards and the standard practices for trail design dictated by the Minnesota Department of Transportation (MnDOT). All rail-trail crossings necessary for the completion of this trail will be designed to meet the applicable standards of the railroad ownership and the MnDOT design standards. It is anticipated that only one rail crossing will require the construction of a bridge to eliminate the potential conflicts associated with an at grade crossing at Kaposia Landing Park. See following *aerial photos of existing rail crossing locations*.



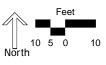
Tracks adjacent to Levee along Airport Rd.



Track Crossings at Barge Channel Rd.

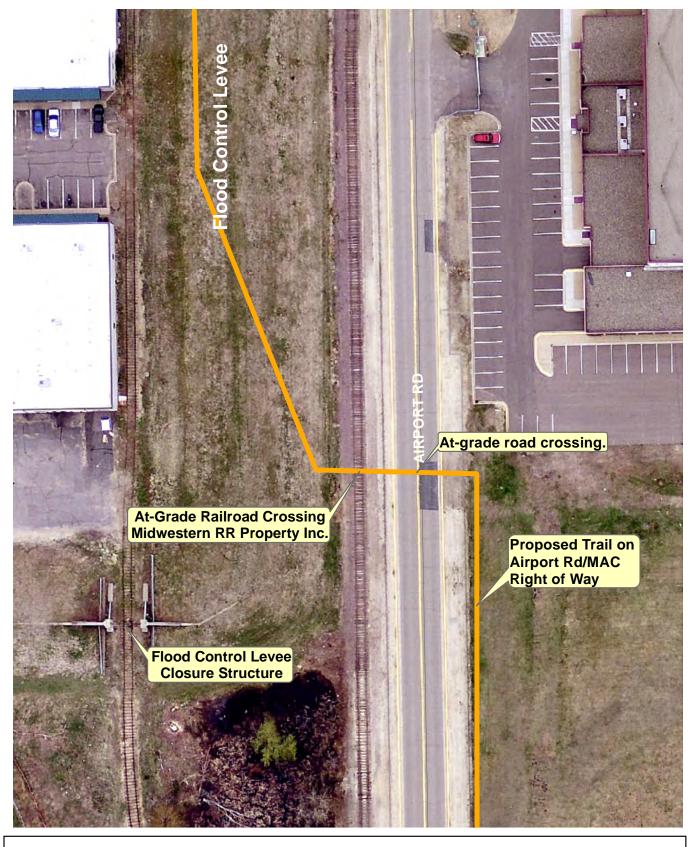


City of Saint Paul Plato Boulevard / Union Pacific RR Crossing




Department of Parks & Recreation Design Section 651-266-6400 Harriet Islan

Harriet Island to South St. Paul Regional Trail Master Plan



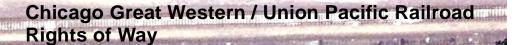
**City of Saint Paul** Harriet Island to South St. Paul Regional Trail Master Plan



30

Department of Parks & Recreation Design Section

Airport Road/Levee RR Crossing



Bicycle and Pedestrian Bridge Approximate Location

Union Pacific Railroad

Bicycle and Pedestrian Bridge Approximate Location

The and This ?

## **Kaposia Landing Park**

Department of Parks & Recreation Design Section

Harriet Island to South St. Paul Regional Trail Master Plan South St. Paul RR Crossing at Kaposia Landing Park



## Levee Concerns



Top of levee along Airport Rd.



Back side of Levee near Holman Field.



Levee closure #7



Preparing levee closure for flood conditions

#### Corps of Engineers

The US Army Corps of Engineers (C.O.E.) provided funding, and design guidelines for the construction of the flood protection levees in St. Paul. They are responsible for maintaining the integrity of the levee design and for monitoring and regulating the structural aspects of the levee system through written construction and maintenance guidelines. The segment of the trail that is proposed to traverse the levee must meet the Corps design criteria as a *Project Modification* and therefore must be reviewed by the C.O.E. Their plan review will require a topographic survey of the levee that includes the proposed plan drawings. Design of the trail approaches will need to be carefully considered since any soil placed on the river side of the levee for construction of ramps could trigger a requirement for HEC II analysis to confirm a zero rise in the modeled flood elevation. We will work with the C.O.E. to develop plans that meet all criteria for functional, stable flood protection.

#### **Public Works**

Final approval of the levee trail design will be done in collaboration with the Saint Paul Public Works Sewer Division, which is responsible for the operation and maintenance of the levee. When a flood event is anticipated, they prepare the levee closures by installing stop logs and provide inspection and maintainenance of the levee during and following a flood event. The sewer division will review and must approve any trail elements that involve the levee flood protection system.

# 6. Public Services



## **Public Services**

#### Wayfinding and interpretive signage

The HISSP regional trail will include wayfinding and interpretive signage. Near the trail junction at Harriet Island, there is an information kiosk that will be updated to include maps and other information about the trail and its connections to other City and regional facilities. Trail users will also be guided by 'trail blazer' signage through the length of the trail to help keep them appraised of their location. Use of this system will also help in understanding the trail's multiple identities; part of city, regional, state and National (MRT) trail systems.



#### Interpretive signs

Interpretive opportunities are present at multiple locations along the trail including:

- C.O.E. flood control levee interpretation.
- National Park Service MNRRA
- Airport History / Operations,
- Wetland Natural History River Ecology
- Existing and historic river related industrial activities
- Railroad history
- St. Paul West Side History

#### Potable water availability

Currently, there is drinking water available at Harriet Island and at Kaposia Landing Park. A water service main is in close proximity near the intersection of Airport Road and Eaton St. so providing an additional drinking fountain along the trail would be a relatively simple installation. This part of the trail would benefit from a drinking fountain and is the most likely location for this feature however decisions about the final location will depend upon multiple factors.

# 7. Operations

All regional trails within St. Paul are included in the park operations maintenance budget. This includes annual assessment of the trail conditions and repair and renovation of the trail components as needed. The completed Harriet Island to South St. Paul Regional Trail will be included in the normal operations and maintenance cycle funded in part with Regional Park maintenance funds.

#### SNOW PLOWING

Our Parks maintenance department will add this trail to the list of other regional bicycle and pedestrian trails that are routinely plowed. As a component in the City's non-motorized transportation planning, snow plowing would be performed as needed following measurable snow falls.

#### $Mowing \ \text{and} \ Tree \ Care$

Mowing adjacent turf areas will be done routinely along with other landscape maintenance activities including tree pruning. Native planting areas will be maintained using the most current accepted, sustainable practices. In areas where it is feasible, there will be periodic burning of native grass plantings to reduce the presence of invasive plant species.

#### SAFETY AND SECURITY

The City of Saint Paul will operate and maintain the 3.2 miles of trail within their jurisdiction. South St. Paul and DaExisting City ordinances, parks and recreation rules and regulations for operation and maintenance will apply to the trail. Due to the trail's proximity to the Holman Field Airport, additional security measures will be incorporated into the as needed to meet Metropolitan Airport Commission and Homeland security requirements.



Trail maintenance will include snow

plowing.

Saint Paul and South St.. Paul are both staffed and equiped to maintian the trail.

#### MAINTENANCE COSTS \*

Estimated Trail Maintenance Costs								
	St. F	Paul Segments	Dakota Co. Segment					
Task		Annual Cost		Annual Cost				
Plow Snow (<5", 2 passes)	\$	4,248	\$	350				
Broom- Winter (2 passes)	\$	2,602	\$	350				
Sand/Salt paths.	\$	969	\$	350				
Mow Grass 6' both sides	\$	2,664	\$	40				
Broom Summer (2 passes)	\$	1,301	\$	344				
Pick Litter.	\$	1,815	\$	258				
Empty trash	\$	3,132	\$	446				
Brush Back	\$	612	\$	87				
Annual Cost	\$	17,342	\$	2,225				
Patching	\$	1,695	\$	241				
Mill and Overlay q,15-20 yrs.	\$	12,275	\$	5,600				
Note:								
*The trail costs noted above are based on the current operation and								
maintenance costs for a typical paved section of a similar trail design.								

# 8. Citizen Participation

#### Great River Passage Planning.

St. Paul is in the process of developing a comprehensive Master Plan (once known as the Great River Park-now called the Great River Passage) for all 17 miles of riverfront parks and trails within the Mississippi River Corridor. A number of open public planning charettes were held and a public task force was selected to represent planning districts throughout the City. One chapter of the Great River Passage Master Plan, is dedicated to improving and implementing better connectivity to the river with improvements suggested for existing and proposed trails. (See appendix A4-A6 for a summary of the public process) The Harriet Island to South St. Paul Regional Trail Connection was presented at task force meetings specifically addressing the trail system and it was overwhelmingly supported as an important connection by task force members and from community members at large. With this demonstrated community understanding and support, it is clear that completing the trail connection strengthens both recreational and commuter transportation options into within the St. Paul park trail system.

## South St. Paul / Dakota County

Meetings with planners in Dakota County and South St. Paul have lead to important collaborative efforts toward the completion of this trail. It is mutually understood by Saint Paul, South Saint Paul and Dakota County that a bicycle and pedestrian connection between these municipalities will augment the recreational facilities found on each end of the trail. In addition it will provide a much needed off road non-motorized transportation route that connects multiple neighborhoods. Saint Paul, South Saint Paul and Dakota County will continue to work together and make use of synergies realized with a multi-jurisdictional project. The completed trail, as a component of the MRT, will take on greater significance than a simple connecting trail between two cities. It will provide a regional and national draw that highlights the Mississippi River in addition to these two neighboring cities.

# 9. Public Awareness

### National Park Service, Great River Passage


This proposed regional trail will benefit from its location within the boundaries of MNRRA. In addition to the prestige garnered with this status, it includes the nation wide marketing efforts that are part of a NPS designation. In addition, the implementation of Saint Paul's Great River Passage plan will include substantial marketing efforts to promote the Passage as a regional destination.



## Miss. River Trail Inc. / MnDot

The Miss. River Trail continues to expand and efforts are ongoing to complete and improve the entire length of the trail, including the efforts strong support from MnDOT. This includes strengthened support of MRT improvement projects and the efforts to publicize the trail and market the trail as a tourist destination with MnDOT's June 2011 Publication of the Mississippi River Trail Bikeway Marketing Toolbox. A 'marketing toolbox to provide potential MRT marketers with the tools and information they need to promote the trail.'

# 10. Accessibility



All park facilities will be developed in accordance with the Americans with Disabilities Act (ADA). Other local guidelines, such as the DNR's Trail Planning, Design and Development resource book, and the MnDOT Bicycle Facility Design Manual will be used when developing accessible bicycle and pedestrian facilities including trail surfaces, the street crossings and the bridge connection in South Saint Paul.

# 11. Natural Resources



## **Existing Conditions**

The trail alignment proposed makes use of developed land where there areno documented ecologically sensitive areas. One exception to this is where the trail will traverse an existing wetland located between the airport and an industrial steel scrap recycling area. Prior to any development, the area will be reviewed for the presence of any endangered or threatened plant or animal species. Because of its close proximity to the airport flight paths, this will be an area where ecological connectivity needs to be carefully considered and enhanced only if can be done without increasing potential wildlife - air traffic conflicts. See Appendix; Surrounding Land Cover, Regional Wetland Areas Maps.

## Proposed Natural Resources Plan.

It is expected that water quality improvement measures can be incorporated in the vicinity of the wetlands as well as at other locations along the length of the trail. Landscaping will utilize sustainable practices to minimize any energy intensive maintenance operations. Use of native, drought tolerant turf grasses, trees and shrubs will be used to improve the existing wildlife habitat in areas where this is appropriate. Some areas near the airport may have to minimize rather than enhance bird habitat since the presence of birds can create safety conflicts with airport operations.

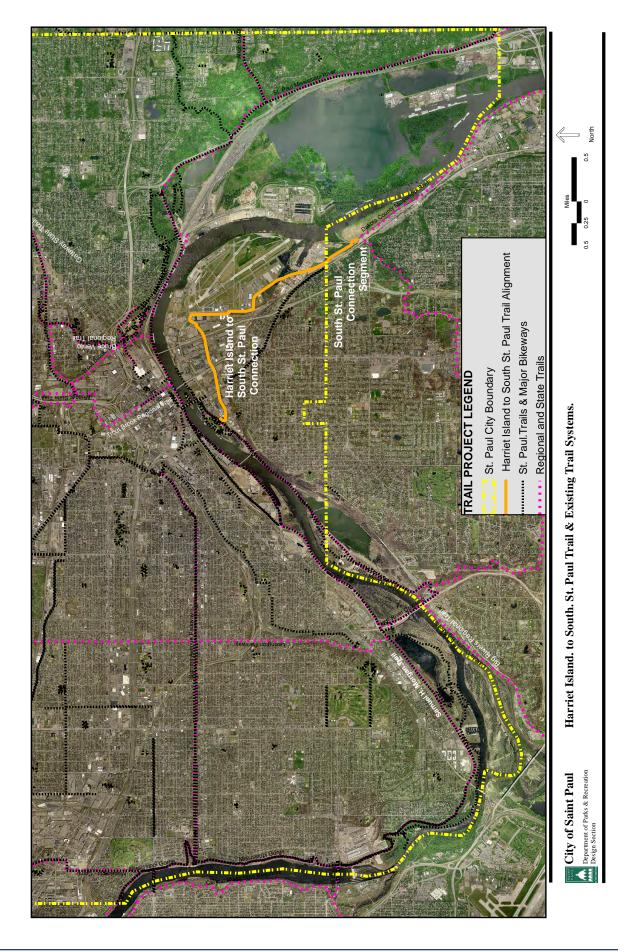
The majority of the proposed trail right of way is either existing developed right of way or it is otherwise disturbed by long-standing infrastructure development. Natural Resources mapping indicates no significant natural areas will be disturbed by this trail development. There is a wetland area adjacent to the airport that will be left undisturbed following construction of a boardwalk that will carry the trail over a short section of the wetland. The trail alignment from the Saint Paul /South Saint Paul boundary into St. Paul will again follow land previously used for industrial access roads. Within the narrow confines of the trail corridor, the opportunities for significant habitat restoration, improvements or enhancement of existing wildlife corridors will be very limited. Even given this limitation, the possibilities will be explored and where it is feasible will be included within the scope of the trail design and construction.

## Appendix

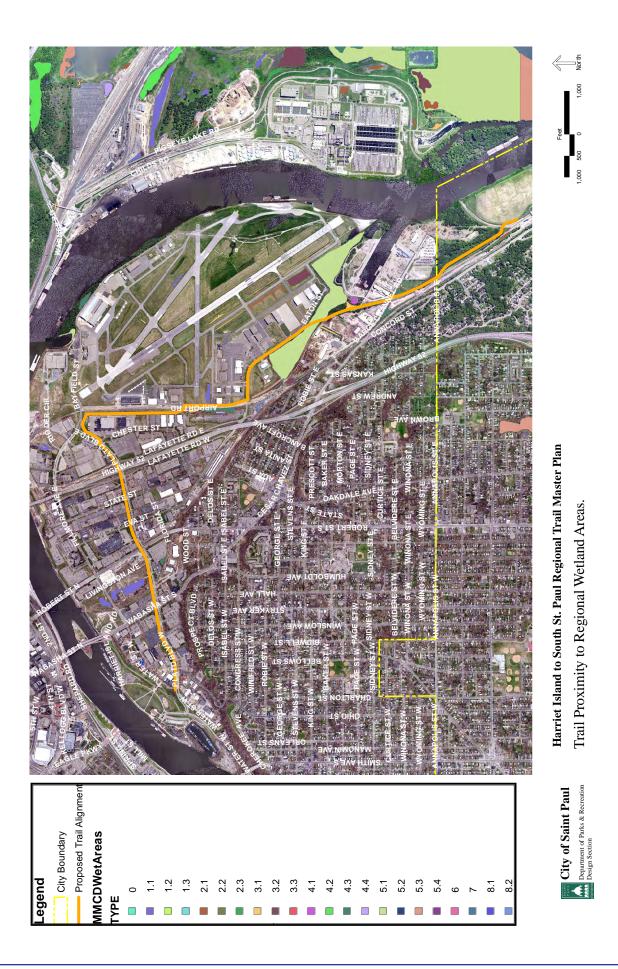
Appendix A1......Trail Project Context Map / Existing TrailsAppendix A2......Trail alignment map with adjacent land coverAppendix A3......Trail alignment/proximity to wetland resourcesAppendix A4-A6.....Public Participation planning processAppendix A7-A10......Letters of SupportMnDOT / Dakota CountySt. Paul Port AuthorityCity of South Saint. PaulM.A.CMpendix A11-A12......Dakota CountyResolution of Support for Master Plan.South St. PaulResolution of Support for Master Plan.

Harriet Island to South St. Paul Regional Trail Master Plan

38







GOALS, OBJECTIVES, & STRATEGIES Planning Process and Key Partners 2.3

and the Riverfront Corporation. A Community Task Force, Steering Committee consisting of City department leaders Paul Parks and Recreation Department, was guided by a plan recommendations through a series of focused work The year-long planning process, led by the City of Saint hat included community leaders, public agencies and key interest groups, guided the development of master sessions. meetings and community design forums, held to discuss the issues and opportunities of interest to the wide variety of

Stakeholders and the general public participated in public communities within the City.

Public meetings were focused on issues and opportunities

The Community Task Force developed solutions and priorities

nunity Design Forums facilitated the generation of ideas

July, 2012

## The Planning Process

Great River Passage Master Plan, which by its comprehensive nature, required broad community participation and development of approaches that can be implemented A wide range of public and private planning partners participated in developing the over a long period of time.

Beginning in May, 2010, the City launched a year-long collaborative planning process, inviting the participation of City departments, special districts, national park, state and county agencies, civic and environmental organizations, community leaders and key stakeholders.

The Saint Paul Parks and Recreation Department created a Steering Committee comprised of representatives of key City departments and the Saint Paul Riverfront Corporation. A Leadership Group of directors from each department represented on the Steering Committee monitored the planning process.

environment and arts organizations. The Community Task Force met regularly to work with the Steering Committee and the consultant team to review proposals and The Community Task Force and the Technical Resource Group included more than 60 community leaders, representing business and property owners, neighborhood organizations, public and nonprofit agencies, council and special districts, and develop recommendations. The first step in the community outreach process was conducting a CulturalAudit $^{\odot}$ which consisted of on site interviews with a variety of community residents and visitors to the riverfront. The CulturalAudit© outreach identified people that would not normally attend public meetings, especially those with diverse ethnic backgrounds. The results of the CulturalAudit© can be found at the following website link: www.greatriverpassage.org.

its completion. Before each public meeting, the Steering Committee and the Community Task Force provided feedback on plan recommendations to ensure that In August, 2010 more than 300 people attended the first of many public meetings and workshops. At the plan rollout in June, 2011, over 1,000 people celebrated they accurately represented the input of the community and its constituents.

Parks and Recreation Department, that encouraged open discussion of key issues and opportunities with stakeholders and to explore the breadth of ideas for potential river corridor projects. The forums covered a broad range of topics, including water The consultant team facilitated a series of community design forums, hosted by the quality and stream restoration, public art, outdoor recreation, development and redevelopment, and access to parks and to the river.

stakeholders, community members, and agency officials to discuss and further develop issues and opportunities. Meeting notes and public comments are included in the Appendix. of environmental organizations, local watershed districts, river oriented industries recreation and adventure sports organizations, artists and experts in specific fields. The project team organized a series of focus group meetings with representatives to brainstorm opportunities and critique plan proposals. City representatives and the consultant team met at key points in the planning process with individual





## Key Issues by Reach

## GORGE

- An existing neighborhood street grid provides multiple travel donors to access thississippin River Bivd and trail. Competing proposed bicycle improvements on Marshall Ave and Highland Parkway will create three designated east/west
  - bicycling corridors
- Conversion of the BNSF Soo Line into the Midtown Greenway-Saint Paul Extension will provide an off-road alternative and additional crossing of the Mississippi River into Minneapolis.

## VALLEY

- Land use, topography and traffic combine to cut off this section of the view curridor and start Mogan Fraginal Trail from neighborhoods norm of W. Severih Sheet.
  Two stress transmission connectivity: Septial Road has modeline to this neighborhoods norm of this severih. Sheet.
  Land use, aethbarks and high speeds, while Severih Sheet carries high normes of traffic raveling at stower speeds.
  Land use, setbacks and building orientation add to the auto-dominated level of Shepard Road.
  - Existing pedestrian crossings lack visibility and connecting street cornicors have poor quality walking annorments. Designated bicyding connections need to be made up to Edgoumbe and Jefferson Ave to connect into the citywide
    - bicycle system

## DOWNTOWN

- The combination of topography, railcoads, parking lots and roadways severely limits access from Downtown Saint Paul to the river corridor.
  - New posteria initiaturation and wighting is detected to protein waiking distances and make more after connectors from Downtong distances and make more after connectors from Downtong distances and make more then to initiaturation and participation and an and initiaturation projects offer opportunities to make new non-initiaturation.

- On the south side of the invert incography and limited access routes separate buff top relighborhoods from lands complaing the Great River Park. The West Side regiphorhood also data access a connection to the southeast to access both the *Inve* and the Dakkat County

## FLOODPLAIN

- Highway (10%) and multiple relived interact lines careta a significant barrier for residents living on the western edge of Saint Paul to access the Great River Park.
   Access to and around Page 3 per lake is limited.
   Suburban and unal development paterns further leighten tip

  - distances for persons on foot or bike.
- GREAT RIVER PASSAGE

22



hiko

## becoming ... More Connected **Opportunities** for

# Focus on Completing Saint Paul's Bicycle Network

## >> Form an integrated bicycling system by seamlessly connecting off-road trails and on-street bicycle facilities.

- Complete key missing links. Disconnected individual projects do not provide network travel options. Focus on linking river trails with existing bikeways and corridors slated for short-term implementation.
  - Prioritize segments that will complete primary bicycling corridors at least 2.5 miles long which is the national average bicycle trip length. Secondary corridors and neighborhood connections can be added over time to create a finer grain to the network.
    - Implement bicycling improvements as part of multimodal, complete streets projects.

# Enhance Saint Paul's Pedestrian Environments

- environment and separate sidewalks from vehicular traffic. The presence of green streets will > Implement key projects to overcome barriers. Phontize big ticket items such as stairs, bridges, walkways and/or elevators in select locations to shorten trip distances. Plant street trees and add pedestrian supportive landscaping to enhance the urban
  - >> Implement widened sidewalks within select multimodal corridors in conjunction with help extend the Great River Park into the community. implementing bicycle accommodations.
- >> Slow traffic to move at speeds appropriate for urban settings where pedestrians are present. Create neighborhood gateways and enhance pedestrian crossings of major streets.

## Link Non-Motorized Modes with Transit

- >> Holistically address *land use* and urban form to create pedestrian-supportive transit corridors.
- >> Prioritize multimodal improvements within corridors that connect to LRT
- >> Enhance routes and use wayfinding to direct bicyclists and pedestrians to the stations.
- river corridor from transit stops.
  - >> Examine the potential for transit circulators and water taxis to serve *riverfront* destinations

## Preserve Vehicular Access and Circulation

- >> Accommodate vehicular flow but at appropriate speeds throughout the study area. Pedestrian-friendly environments can exist along corridors carrying large numbers of automobiles at moderate to slow speeds.
- >> Enhance the city's parkways and implement the vision for the Grand Round > Enhance circulation and access for all modes by extending streets to create a parkway system.
  - smaller street grid where possible.
    - >> Provide adequate parking at trailheads and overlook areas while preserving natural environments. >> Explore options for green infrastructure leading to the Great River
      - Passage



# Bring Downtown and the West Side to the river's edge.

A continuous publicly accessible edge, on both sides of the river, will be established as part of the anticipated redevelopment of key downtown and West Side properties. Each edge of the river will have a distinctly different character that reinforces the identity of each district, and is supported by complementary mixed-use development. Connections between the river, adjacent neighborhoods and business districts will provide a variety of options for walking, jogging and bicycling circuits along the iverfront.

## Enhance Harriet Island Regional Park, Kellogg, Upper and Lower Landing parks as destinations for regional and neighborhood recreation and leisure.

Expanding youth-oriented recreation and leisure attractions at Harriet Island will activate the park daily and year-round, while providing much needed regional recreation facilities. Kellogg Park will be programmed to encourage greater lunch time and early evening activities that take advantage of its dramatic views of the River.

Lower Landing Park will be enhanced to meet the needs of a growing Lowertown neighborbrood. A signature bridge connection, linking Burce Yenton Nature Sanctuary to Lower Landing, will form a gateway into the Downtown from Warner Road and connect regional trails from Trout Brook and Phalen Valley to the river. Extending the Grand Round into downtown, from Daytons' Bluff, along 4th Street to Kellogg Boulevard, by improving streetscape and signage, will allow this iconic and historic feature to be more connected, visible and integrated into the City's Park





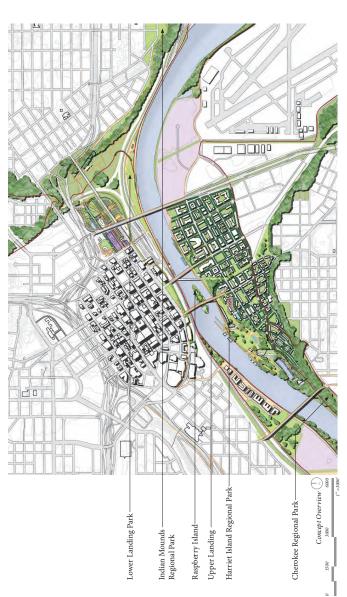


The river's edge must balance commerce, transportation and redevelopment with recreation and open space.

July, 2012

Saint Pauls urban riverfront is an important hub for both commercial and recreational boating.







August 19, 2011

Mr. Kevin Roggenbuck Transportation Coordinator Transportation Advisory Board Metropolitan Council 390 North Robert St. St. Paul, MN 55101

Re: Support for 2015 & 2016 Federal Transportation Enhancement Grant Application: Saint Paul/Dakota County Commuter Bike Trail

Dear Mr. Roggenbuck:

This letter of support is to inform and assure you that MnDOT has identified the proposed Saint Paul/Dakota County Regional Trail Connector as an important Metro improvement to the Mississippi River Trail (MRT), a ten-state effort to provide a continuous bicycle route extending from the Mississippi River Headwaters in Minnesota all the way to the Gulf of Mexico in Louisiana.

MRT development adds value to existing roads and trails that follow the river, but may not intuitively be recognized as a continuous route. Both St. Paul and Dakota County have provided key leadership and cooperation during our route planning and signing efforts in the Metro area. Further, they have each continued to develop improvements that enhance this "Masterpiece in the Making."

Building this proposed off road facility improves both bicycle safety and the Mississippi River experience; two key goals of MnDOT's efforts to establish the MRT statewide. The majority of the project will take cyclists off Trunk Highway right of way onto trails that are much closer to the Mississippi and connect to existing trails. In addition, the Lilydale segment will allow cyclists appropriate room under a railroad bridge and separate cyclists from road traffic. They currently must share the road within a very narrow opening. Lastly this project is developed in accordance with MnDOT's Bicycle Modal Plan.

Sincerely,

P. Frad bey

Director of Context Sensitive Solutions MnDOT Office of Environmental Stewardship 395 John Ireland Blvd., Mail Stop 686 St. Paul, MN 55155 651-366-3302 scott.bradley@state.mn.us



A7 Appendix Harriet Island to South St. Paul Regional Trail Master Plan

1900 Landmark Towers 345 St. Peter Street Saint Paul, Minnesota 55102-1661



Tel: 651-224-5686 Fax: 651-223-5198 Toll Free: 800-328-8417 www.sppa.com

July 7, 2011

Mr. Kevin Roggenbuck Transportation Coordinator Transportation Advisory Board Metropolitan Council 390 North Robert Street St. Paul, MN 55101

## Subject: 2015 and 2016 Federal Transportation Enhancement Grant Application: Saint Paul/Dakota County Commuter Bike Trail

Dear Mr. Roggenbuck:

This letter is to inform you that the Saint Paul Port Authority is currently actively working with the City of Saint Paul, the Metropolitan Airports Commission (Holman Field) and other partners to develop a commuter and recreational bike trail between Saint Paul and South St. Paul. The Saint Paul Port Authority is in the process of deeding land and assigning easements to the City of Saint Paul for the Saint Paul/Dakota County trail. The Port is also working with the City to address safety and security issues related to the trail through our South Port Industrial Park.

If you have any questions, please contact me.

Sincerely,

Louis F. Jambérs, President Saint Paul Port Authority 1900 Landmark Towers 345 St. Peter Street Saint Paul, Minnesota 55102 651.204.6233

55814.v



City of South St. Paul

Office of Parks and Recreation

August 11, 2011

Transportation Advisory Board Attn: Kevin Roggenbuck 390 N. Robert Street St. Paul, MN 55101

RE: Transportation Enhancement Program Grant Application

Dear Mr. Roggenbuck,

On behalf of the City of South St. Paul, I wish to convey our support for the Dakota County and City of St. Paul Surface Transportation Program (STP) Grant Application for the Mississippi River Trail connecting South St. Paul to St. Paul, administered through the Metropolitan Council Transportation Advisory Board.

South St. Paul supports this project recognizing the importance of this connection to the transportation and recreation for this region. Many of our residents already enjoy the opportunities provided by safe, off-street trail use. This connection will provide the missing link to downtown St. Paul, Ramsey County, and beyond for both commuters and leisure users. We applaud and support this project funding application knowing its significance and scope falls well within the criteria established for successful funding.

If you have any questions, please do not hesitate to contact me at 651.306.3692 or <u>chris.esser@southstpaul.org</u>. Thank you for your consideration.

Respectfully,

Chris Esser Director of Parks and Recreation

Cc: Honorable Mayor Beth Baumann

100 7th Avenue North • Central Square Community Center • South St. Paul, MN 55075 • (651) 306-3690 • Fax (651) 306-3691 Printed on Recycled Paper, 30% Post-Consumer

## METROPOLITAN AIRPORTS COMMISSION



Minneapolis-Saint Paul International Airport 6040 - 28th Avenue South • Minneapolis, MN 55450-2799 Phone (612) 726-8100

August 4, 2011

Mr. Kevin Roggenbuck Transportation Coordinator Transportation Advisory Board Metropolitan Council 390 North Robert St. St. Paul, MN 55101

Dear Mr. Roggenbuck:

This letter is to indicate our willingness to support your 2015/2016 Federal Transportation Enhancement Grant Application for a St. Paul/Dakota County Commuter Bike Trail project connecting the Harriet Island/Lilydale Regional Park Trail to the South St. Paul's Port Crosby Park and Recreation Area, providing the final design route alignment will not impact aviation safety, operations or security at the St. Paul Downtown Airport (Holman Field) and the project is found acceptable to the Federal Aviation Administration.

MAC is very interested to continue to work with community members and organizations such as the City of St. Paul, the St. Paul Port Authority and the River Front Corporation, as we have in the past on other issues, to identify a compatible trail route for bike and pedestrian passage. We look forward to working with you towards accomplishing these goals.

Please contact Patrick Mosites at (612) 713-7499 or via e-mail at <u>pat.mosites@mspmac.org</u> if you have any questions.

Sincerely,

Gery G. Warren Director – Airport Development

ggw

The Metropolitan Airports Commission is an affirmative action employer. www.mspairport.com Reliever Airports: AIRLAKE • ANOKA COUNTY/BLAINE • CRYSTAL • FLYING CLOUD • LAKE EUMO • SAINT PAUL DOWNTOWN

## BOARD OF COUNTY COMMISSIONERS DAKOTA COUNTY, MINNESOTA

July 30, 2013

Motion by Commissioner Krause

Resolution No. 13-381 Second by Commissioner Slavik

### Support For Harriet Island To South St. Paul Regional Trail Master Plan

WHEREAS, the City of St. Paul has prepared a master plan for the Harriet Island to South St. Paul Regional Trail, a segment of the Mississippi River Regional Trail; and

WHEREAS, the Harriet Island to South St. Paul Regional Trail Master Plan is consistent with the Dakota County Park System Plan adopted in 2008; and

WHEREAS, the master plan addresses one of the remaining gaps along the Mississippi River Regional Trail and completes the trail connection between St. Paul and Dakota County; and

WHEREAS, when completed, the trail will be a public transportation and recreation corridor connecting:

- Lilydale Regional Park
- St. Paul's West Side District
- Harriet Island Regional Park Big Rivers Regional Trail
- St. Paul Downtown Airport
- Concord Boulevard area
- North Urban Regional Trail
- Kaposia Landing; and

WHEREAS, in 2011, Dakota County and the City of St. Paul applied for and received a \$5.5 million Federal Surface Transportation Program (STP) grant for the regional trail between Harriet Island Regional Park and Kaposia Landing; and

WHEREAS, the completion of the Harriet Island to South St. Paul Regional Trail Master Plan will make the trail eligible for Metropolitan Council Park and Open Space funding that can be used as the local match for the federal grant funds.

NOW, THEREFORE, BE IT RESOLVED, That the Dakota County Board of Commissioners hereby supports the Harriet Island to South St. Paul Regional Trail Master Plan connecting the Mississippi River Regional Trail in Dakota County to Harriet Island Regional Park, as presented to the Physical Development Committee on July 16, 2013.

### STATE OF MINNESOTA **County of Dakota**

	YES		NO
Slavik	X	Slavik	
Gaylord	X	Gaylord	
Egan	X	Egan	22 <sup></sup>
Schouweiler	X	Schouweiler	
Workman	X	Workman	
Krause	X	Krause	
Gerlach	X	Gerlach	

I, Kelly Olson, Clerk to the Board of the County of Dakota, State of Minnesota, do hereby certify that I have compared the foregoing copy of a resolution with the original minutes of the proceedings of the Board of County Commissioners, Dakota County, Minnesota, at their session held on the 30th day of July, 2013, now on file in the County Administration Department, and have found the same to be a true and correct copy thereof.

Witness my hand and official seal of Dakota County this 2nd day of August, 2013.

Clerk to the Board

Appendix A11 Harriet Island to South St. Paul Regional Trail Master Plan

City of South St. Paul Dakota County, Minnesota

## **RESOLUTION NO. 2013-113**

## RESOLUTION SUPPORTING THE HARRIET ISLAND TO SOUTH ST. PAUL REGIONAL TRAIL MASTER PLAN

WHEREAS, the City of St. Paul has prepared a master plan for the Harriet Island to South St. Paul Regional Trail, a segment of the Mississippi River Regional Trail; and

WHEREAS, the Harriet Island to South St. Paul Regional Trail Master Plan is consistent with the Dakota County Park System Plan adopted in 2008; and

WHEREAS, the Master Plan addresses one of the remaining gaps along the Mississippi River Trail and completes the trail connection between St. Paul at Harriet Island and South St. Paul at Kaposia Landing; and

WHEREAS, when completed, the trail will be a public transportation and recreation corridor connecting:

- Lilydale Regional Park
- Harriet Island Regional Park
- Big Rivers Regional Trail
- North Urban Regional Trail
- St. Paul's West Side District
- St. Paul Downtown Airport
- Concord Boulevard area
- Kaposia Landing; and

WHEREAS, In 2011, Dakota County and the City of St. Paul with the support of the City of South St. Paul applied for and received a \$5.5 million Federal Surface Transportation Program (STP) grant for the regional trail between Harriet Island Regional Park and Kaposia Landing; and

.

WHEREAS, The completion of the Harriet Island to South St. Paul Regional Trail Master Plan will make the trail eligible for Metropolitan Council Park and Open Space funding that can be used as the local match for the federal grant funds;

**NOW, THEREFORE, BE IT RESOLVED,** that the City of South St. Paul adopts a Resolution of support for the Harriet Island to South St. Paul Regional Trail Master Plan connecting the Mississippi River Regional Trail in Dakota County to Harriet Island Regional Park.

Adopted this 15th day of July, 2013.

mit m. Willy

