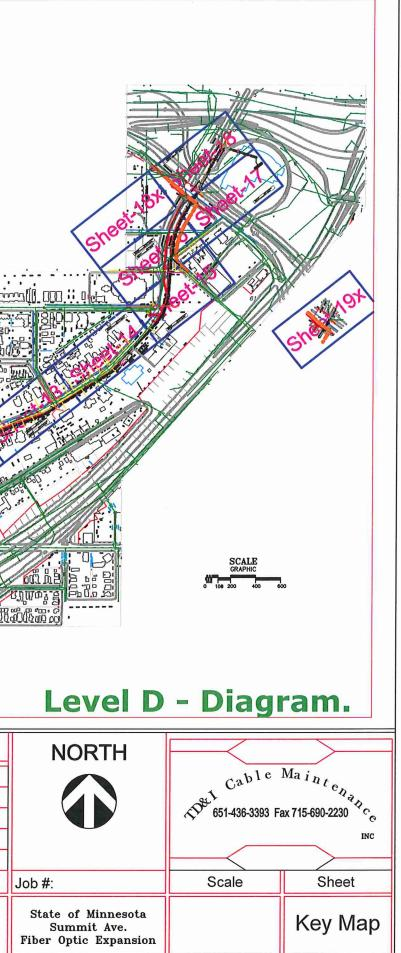
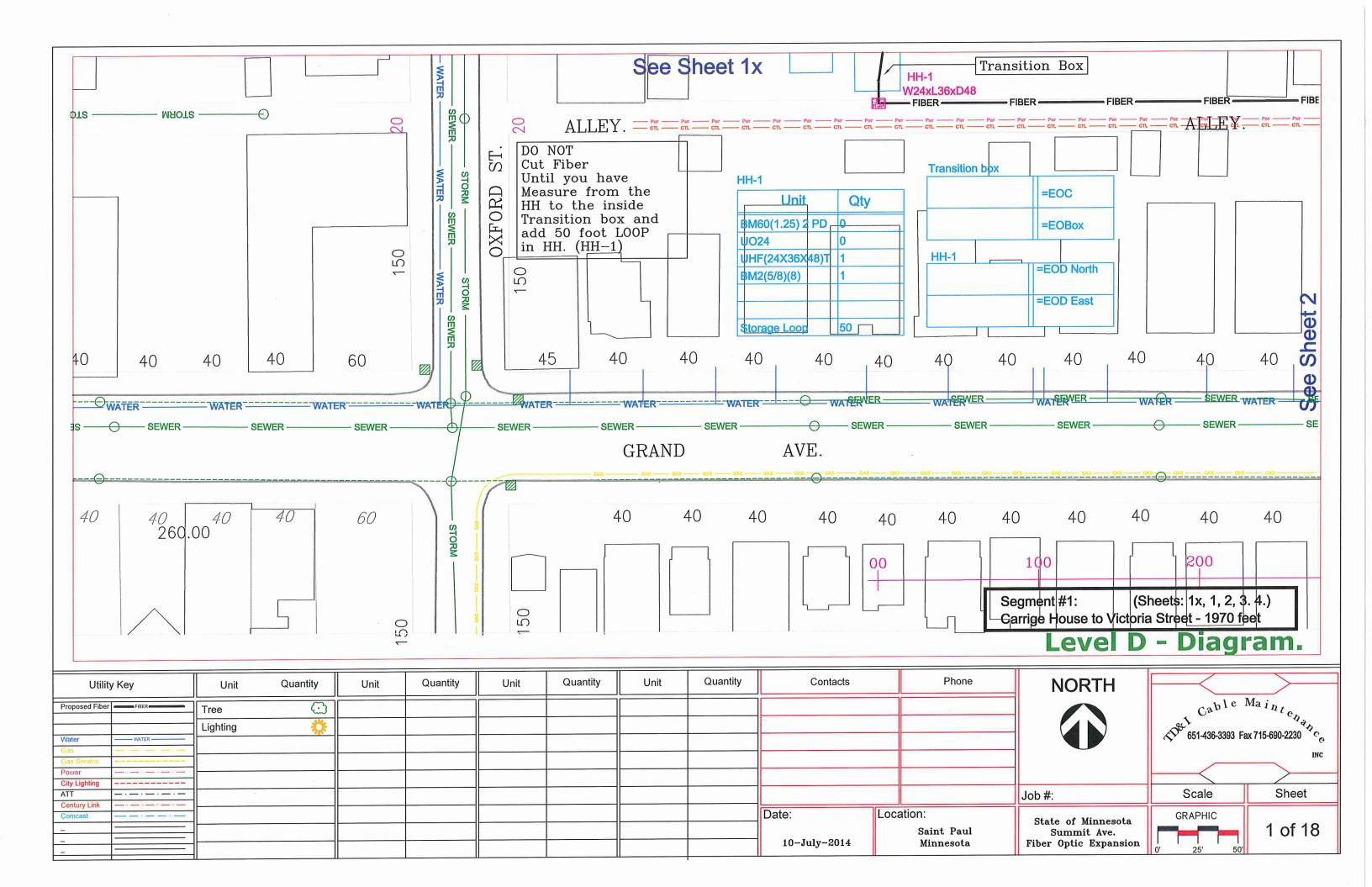
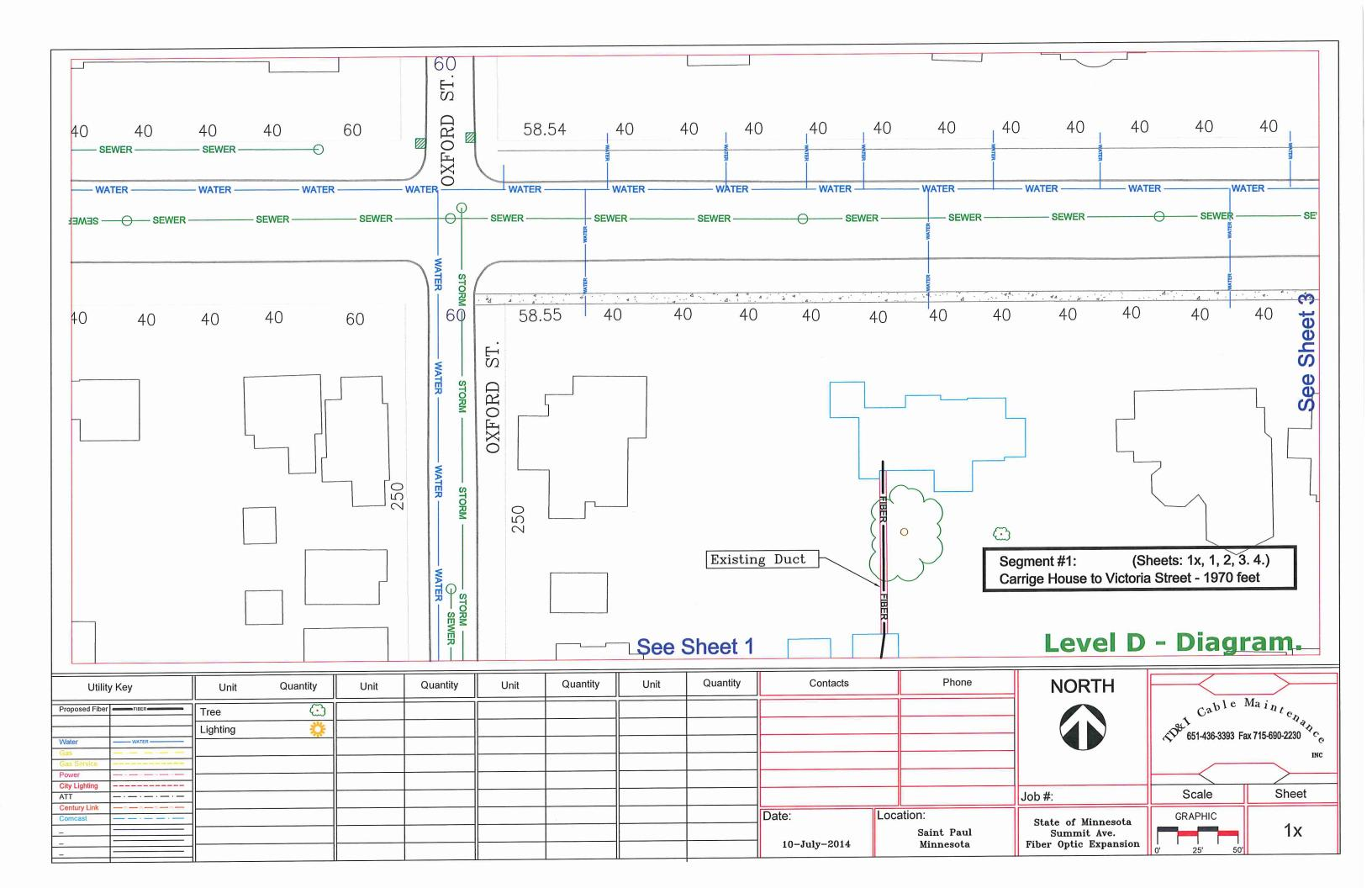
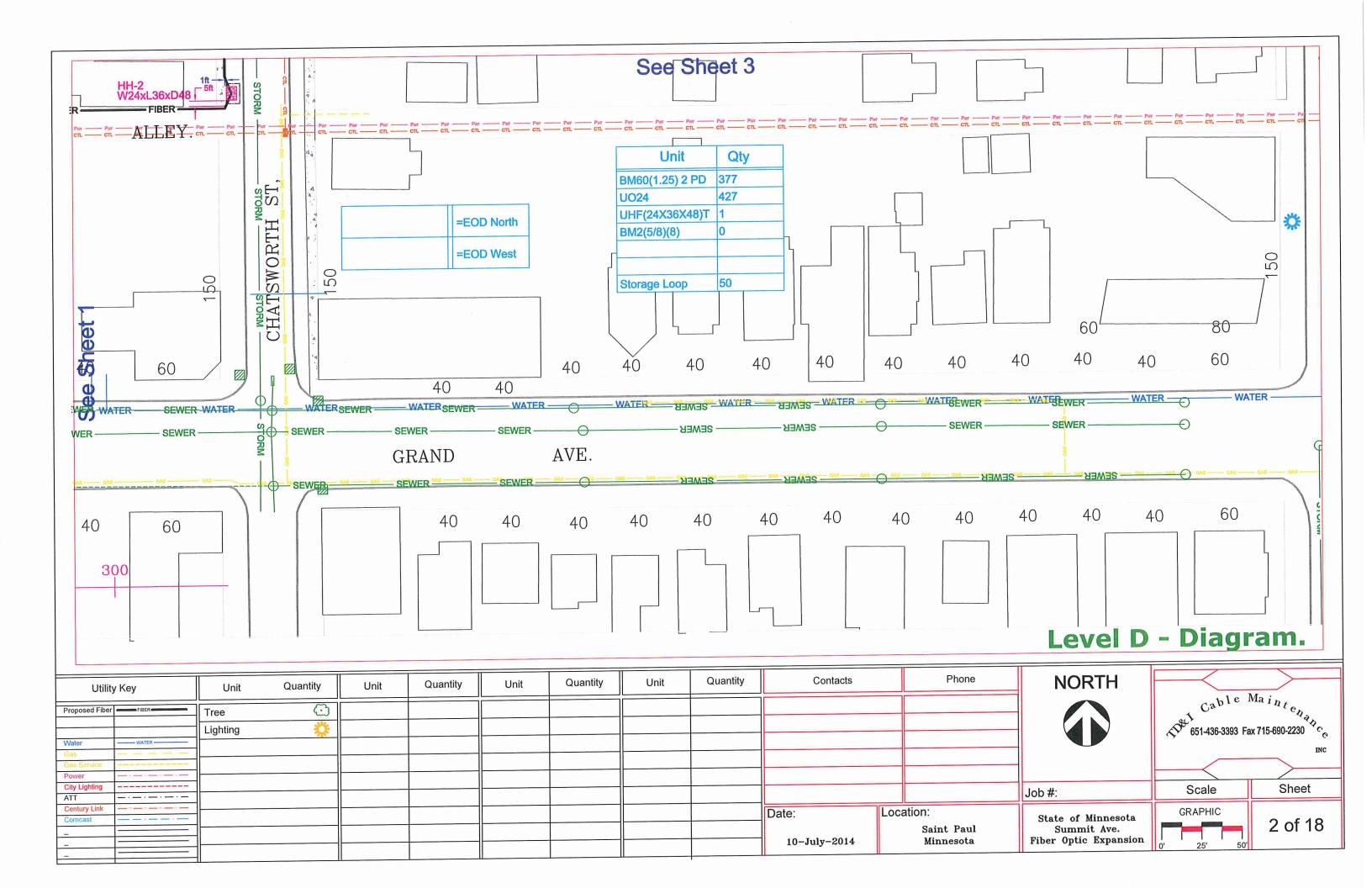
Utility Key Unit Quantity Unit Quantity Unit Quantity Quantity Contacts Phone   Proposed Fiber FIBER Tree Image: Contacts I										
	Utility Key	Unit Quantity	Unit	Quantity	Unit	Quantity	Unit	Quantity	Contacts	Phone

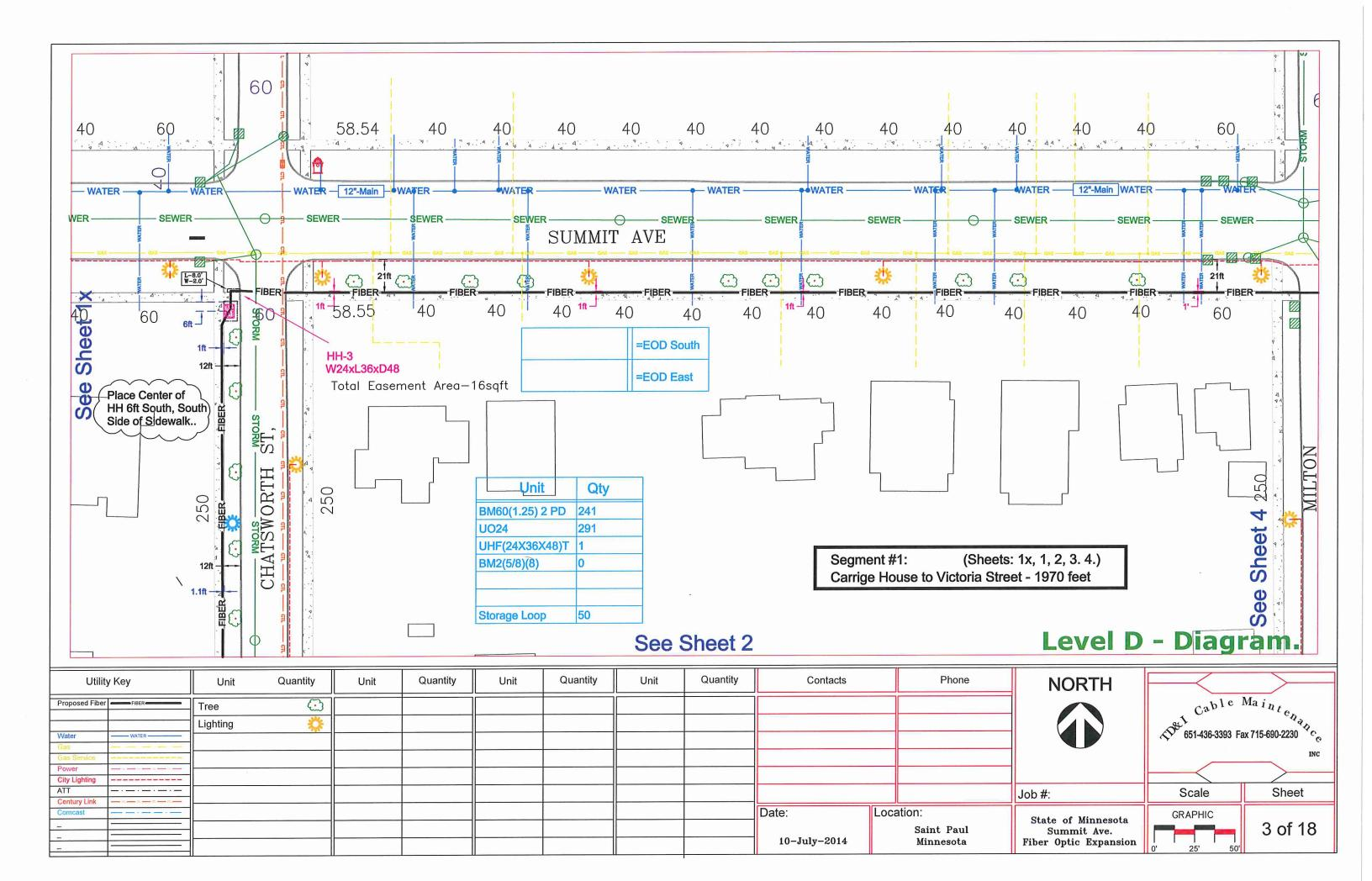
Otime	y ney	Offic	Quantity	Unit	Quantity	Unit	Quantity	Onic	Quantity	Contacts	Thone	
Proposed Fiber	FIBER	Tree	$\odot$									
		Lighting	Ö									
Water	WATER											
Gas										l		
Gas Service												
Power												
City Lighting										1		
ATT												
Century Link												!·
Comcast	: حد حد : ح									Date:	Location:	
-										0		
-										40.53.0044	Saint Paul	
-										10-July-2014	Minnesota	
	1							L		4	<u>"</u>	- 11

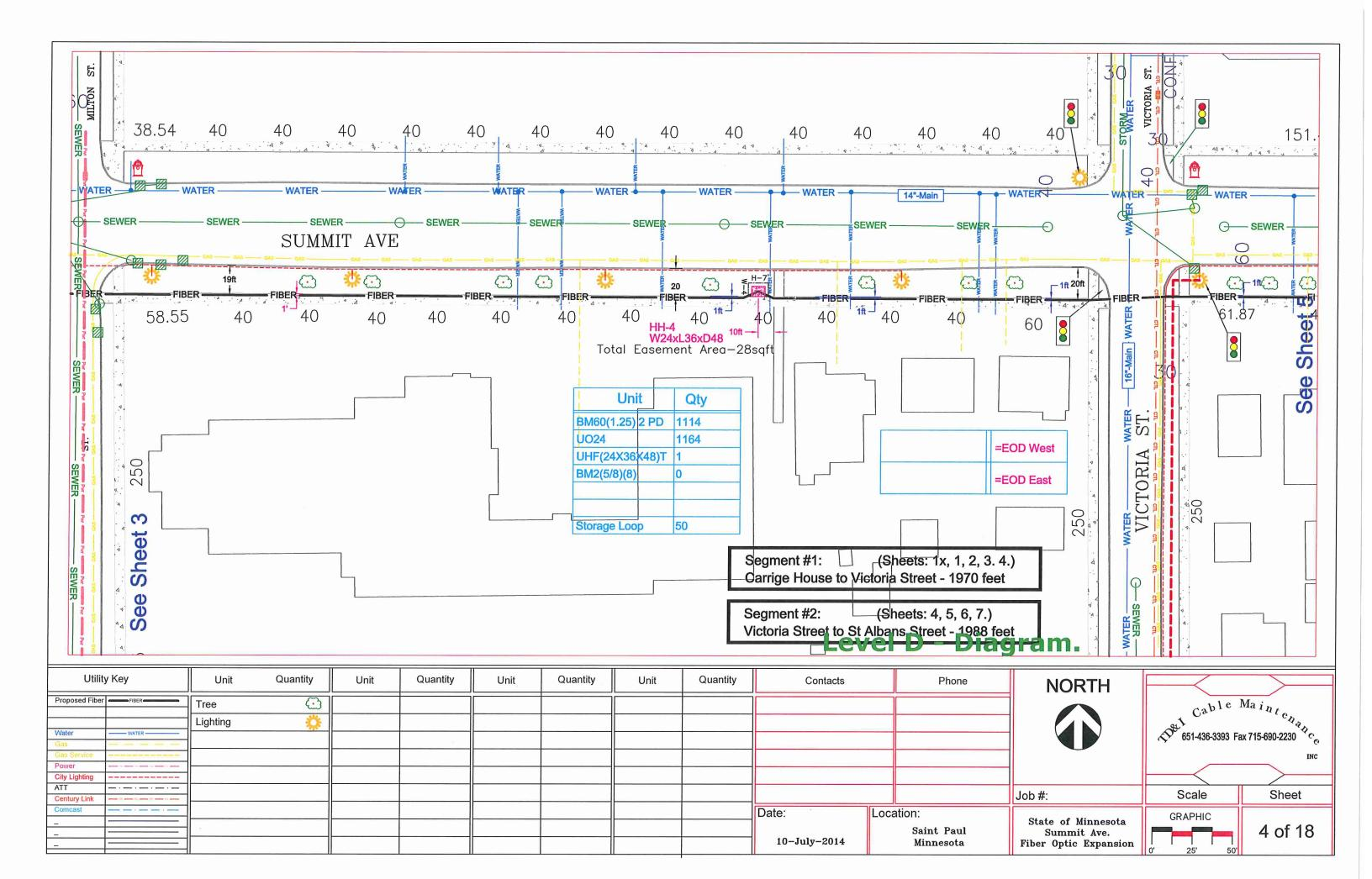


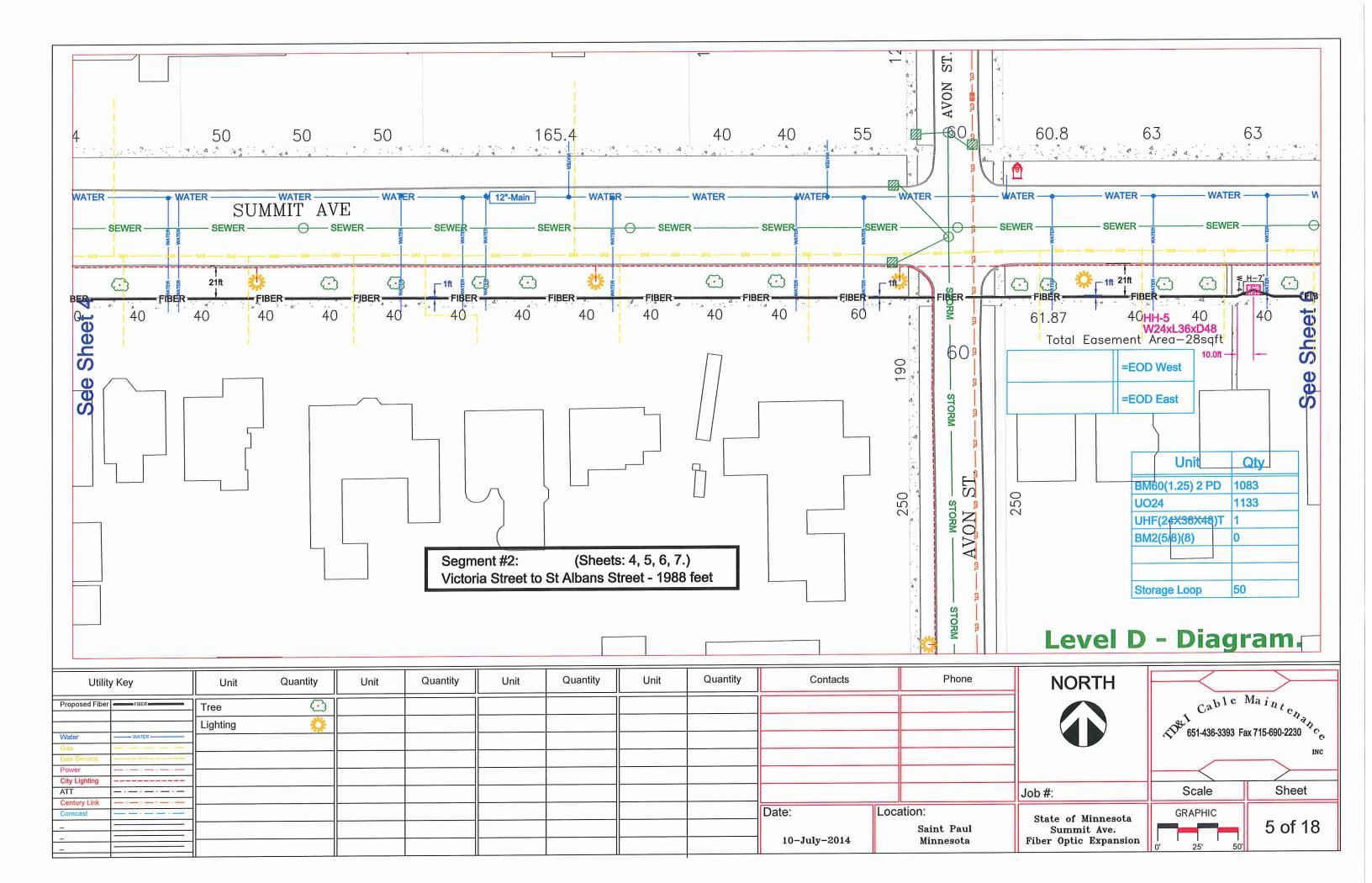


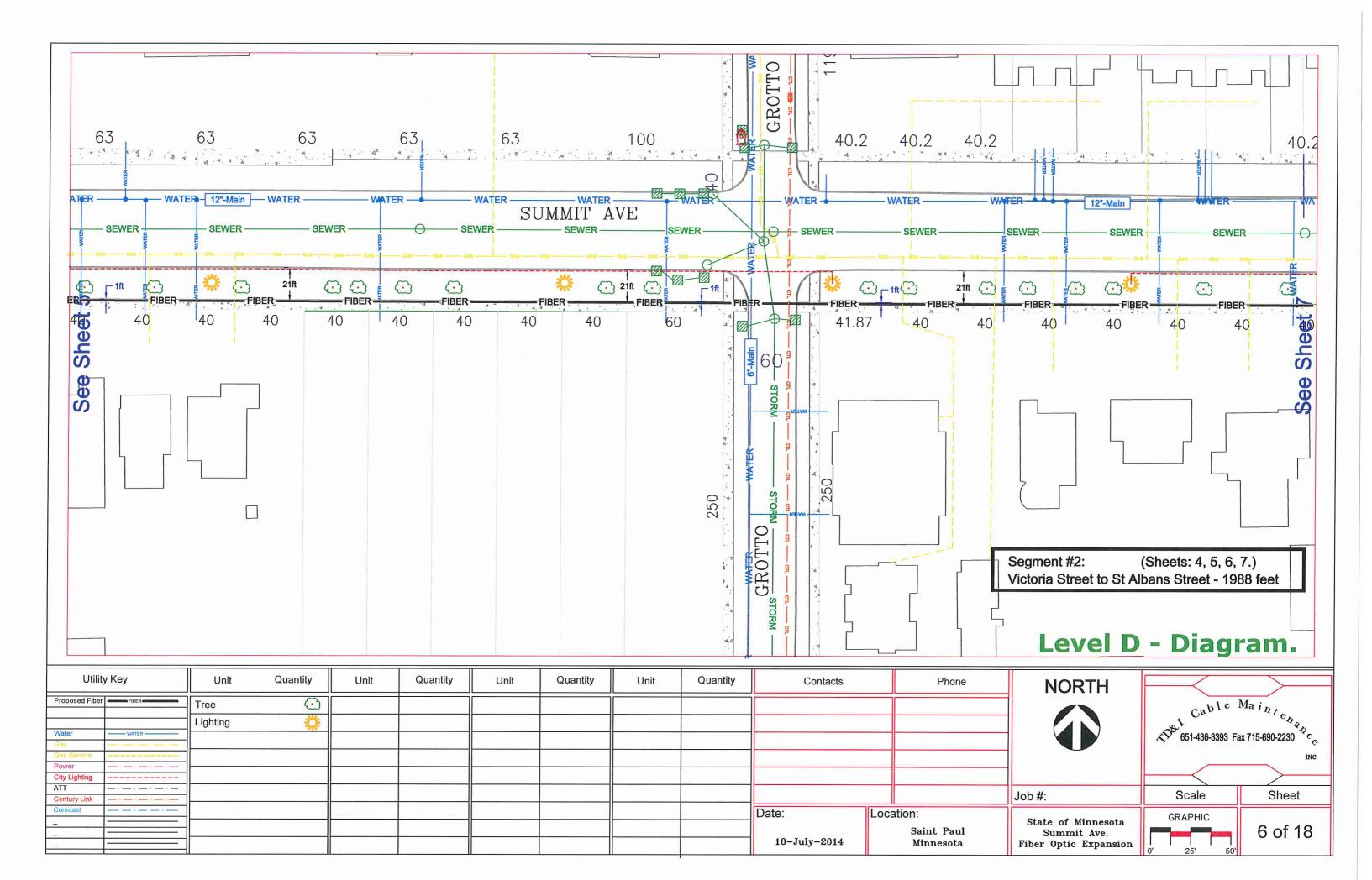


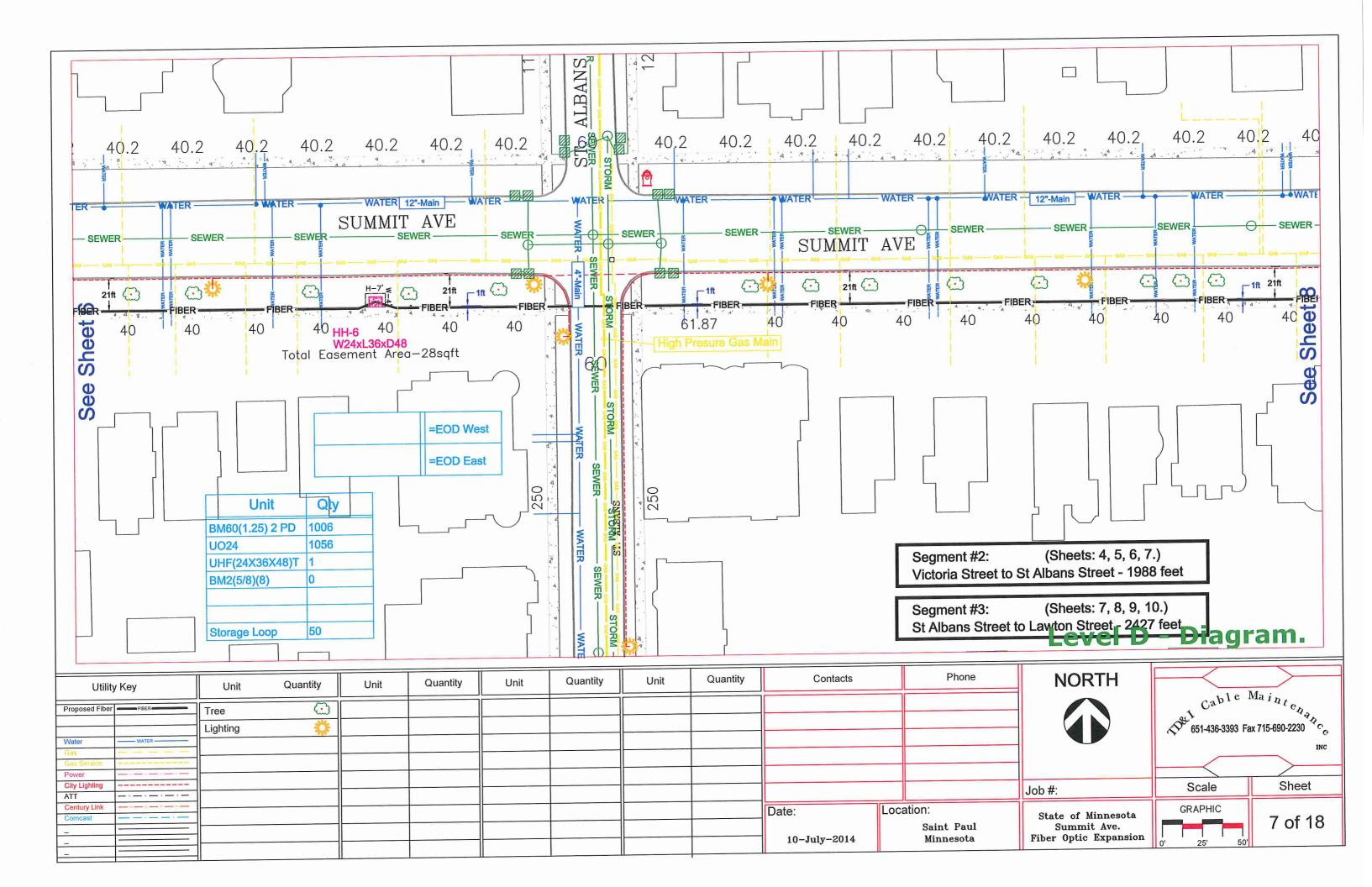


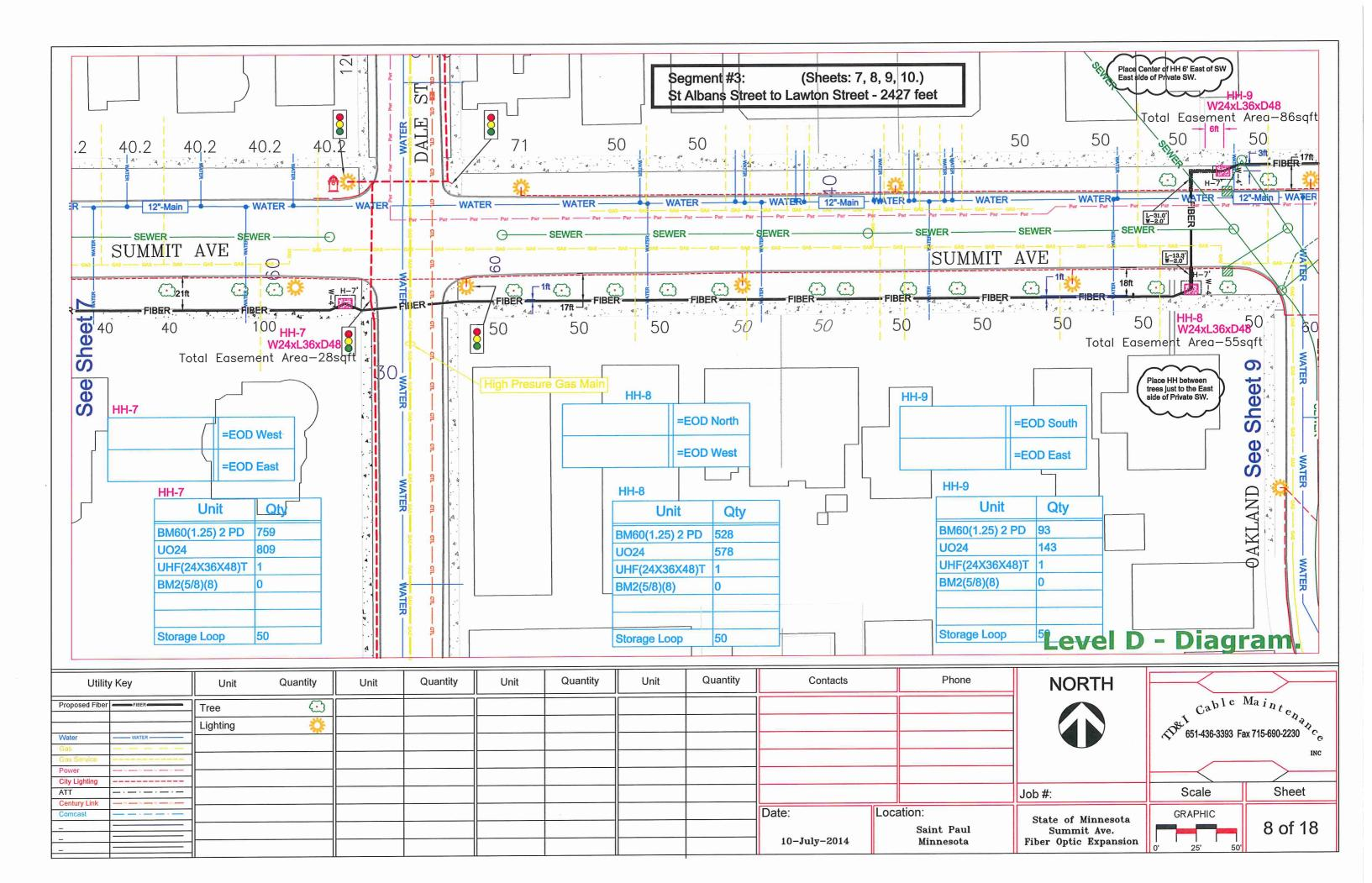


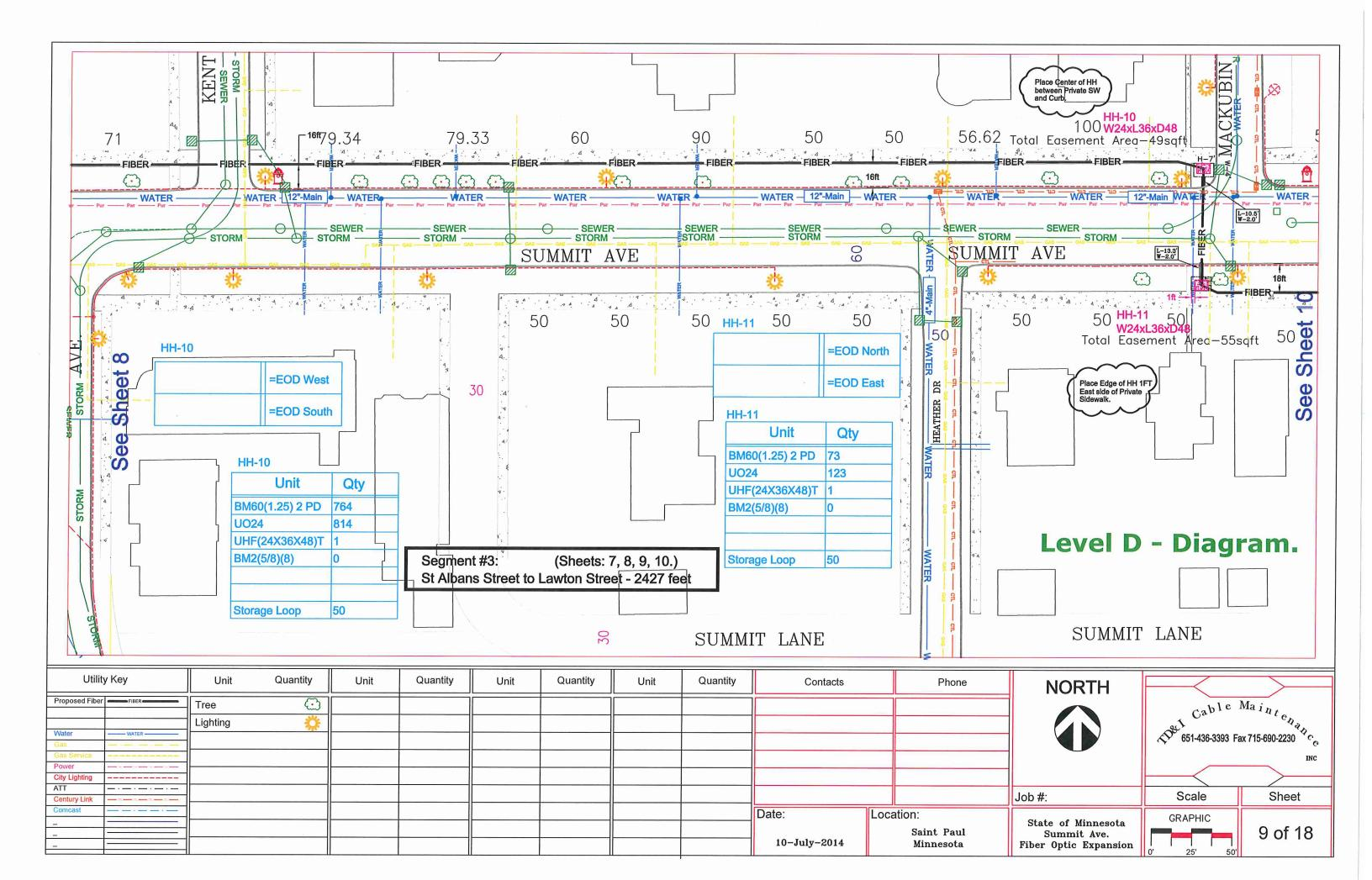


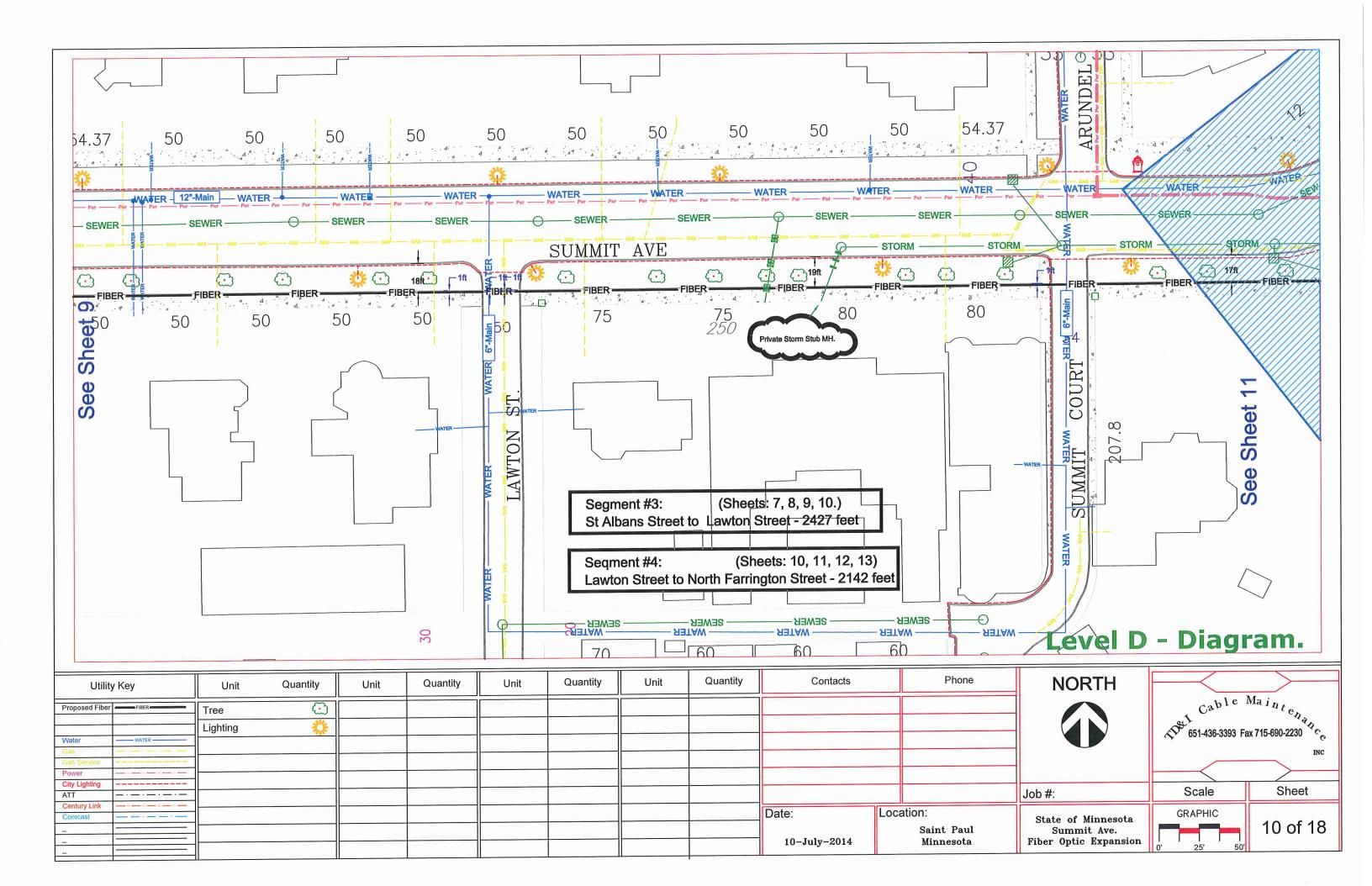


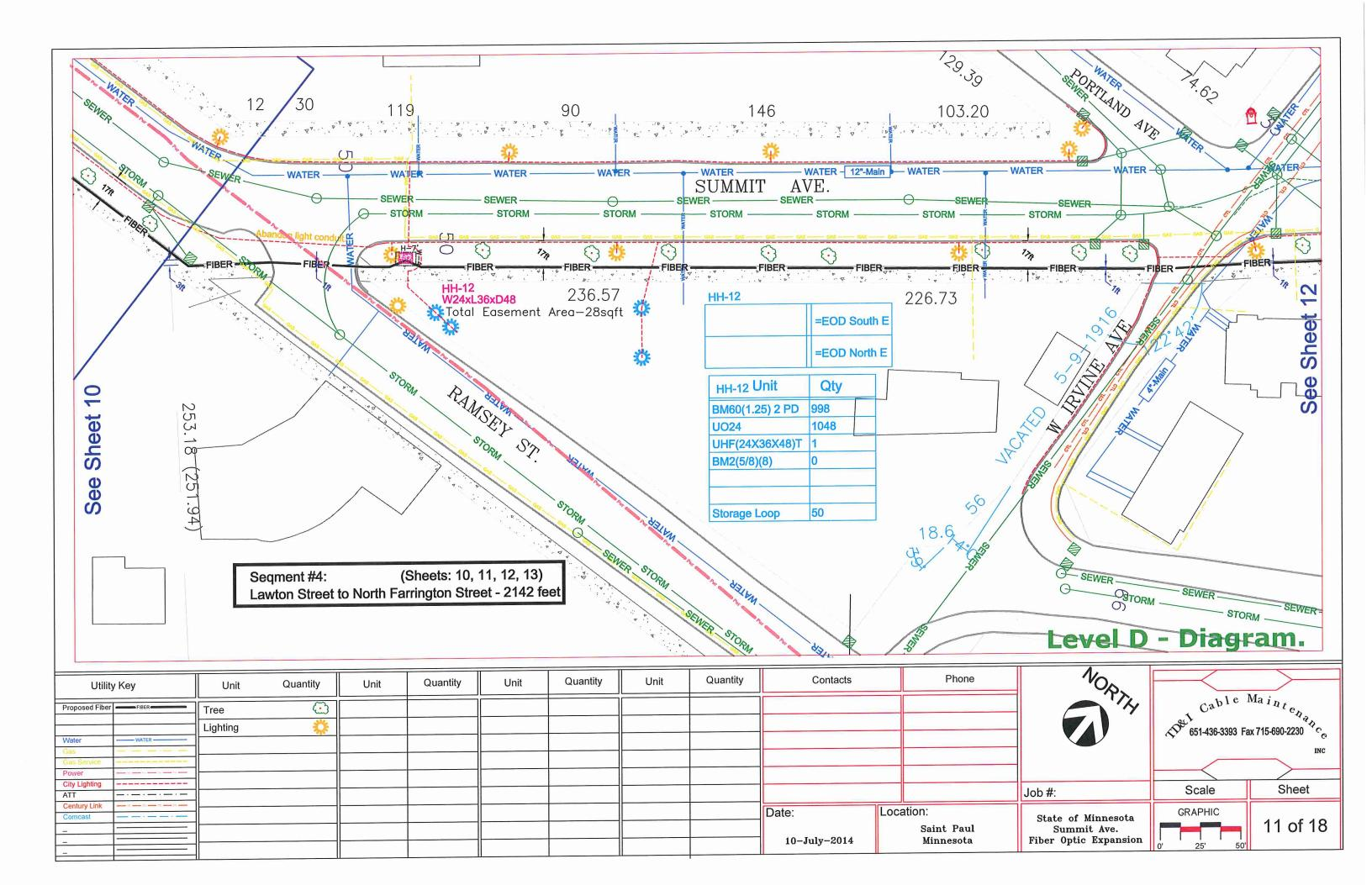


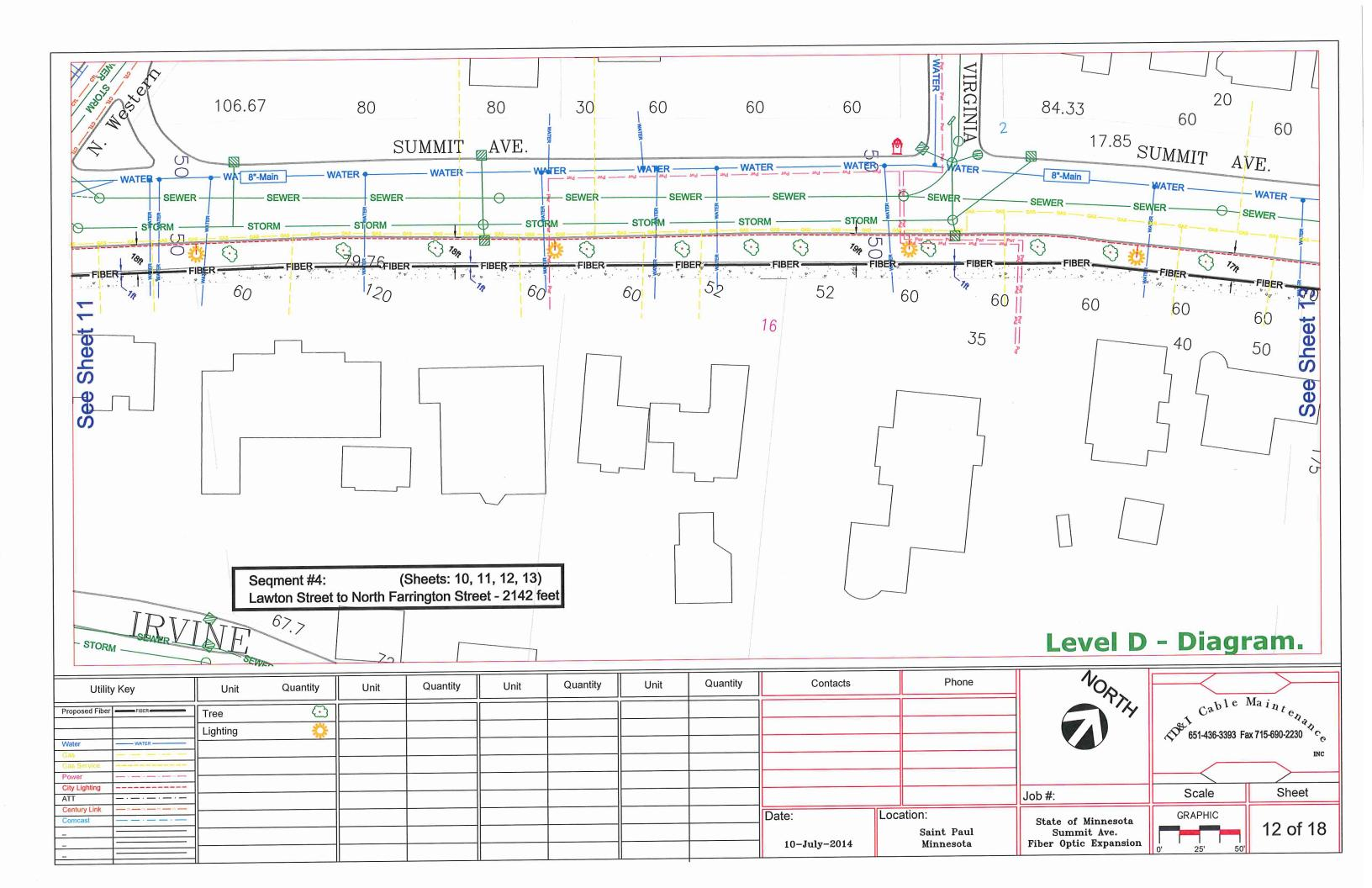


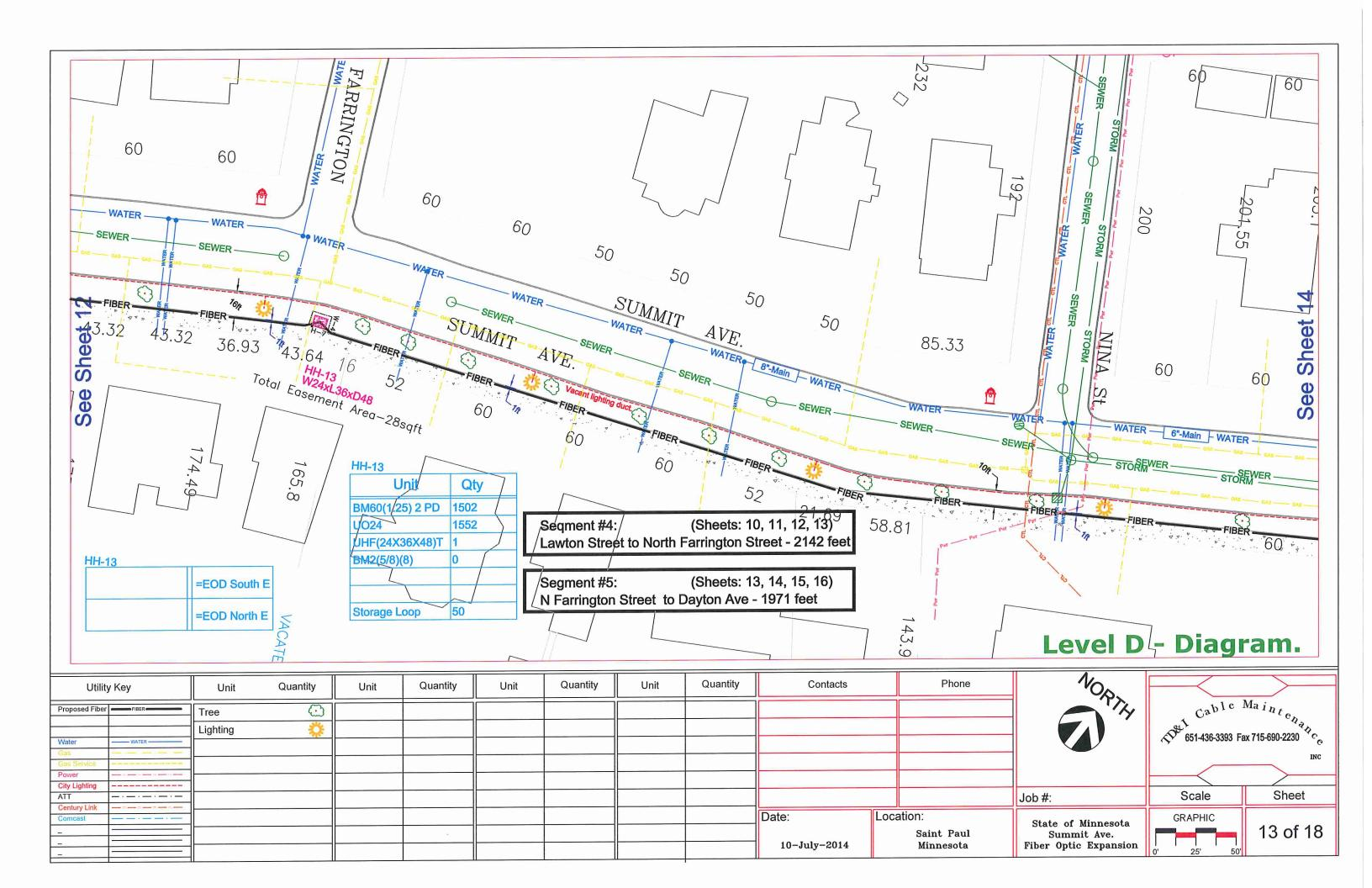


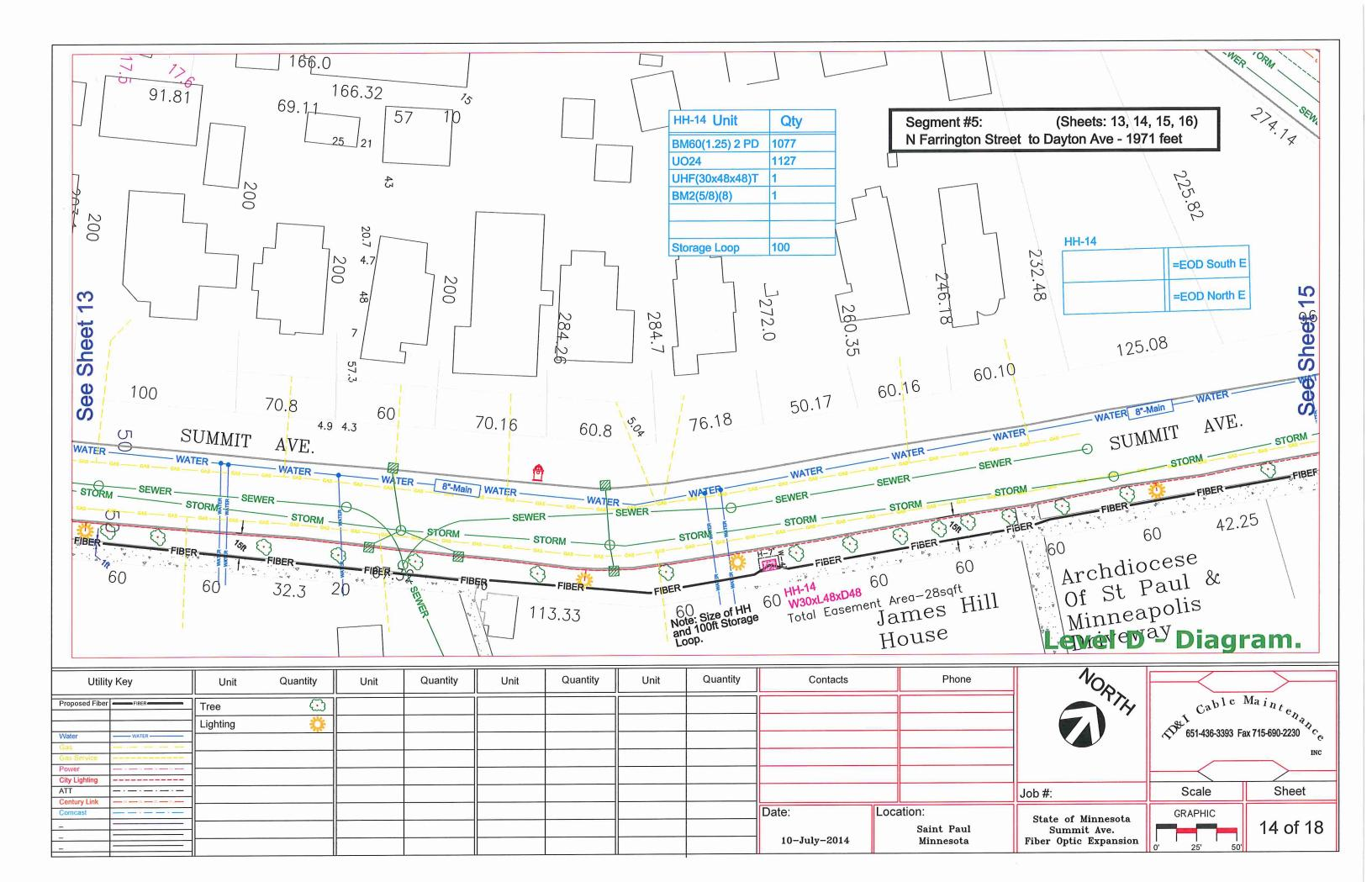


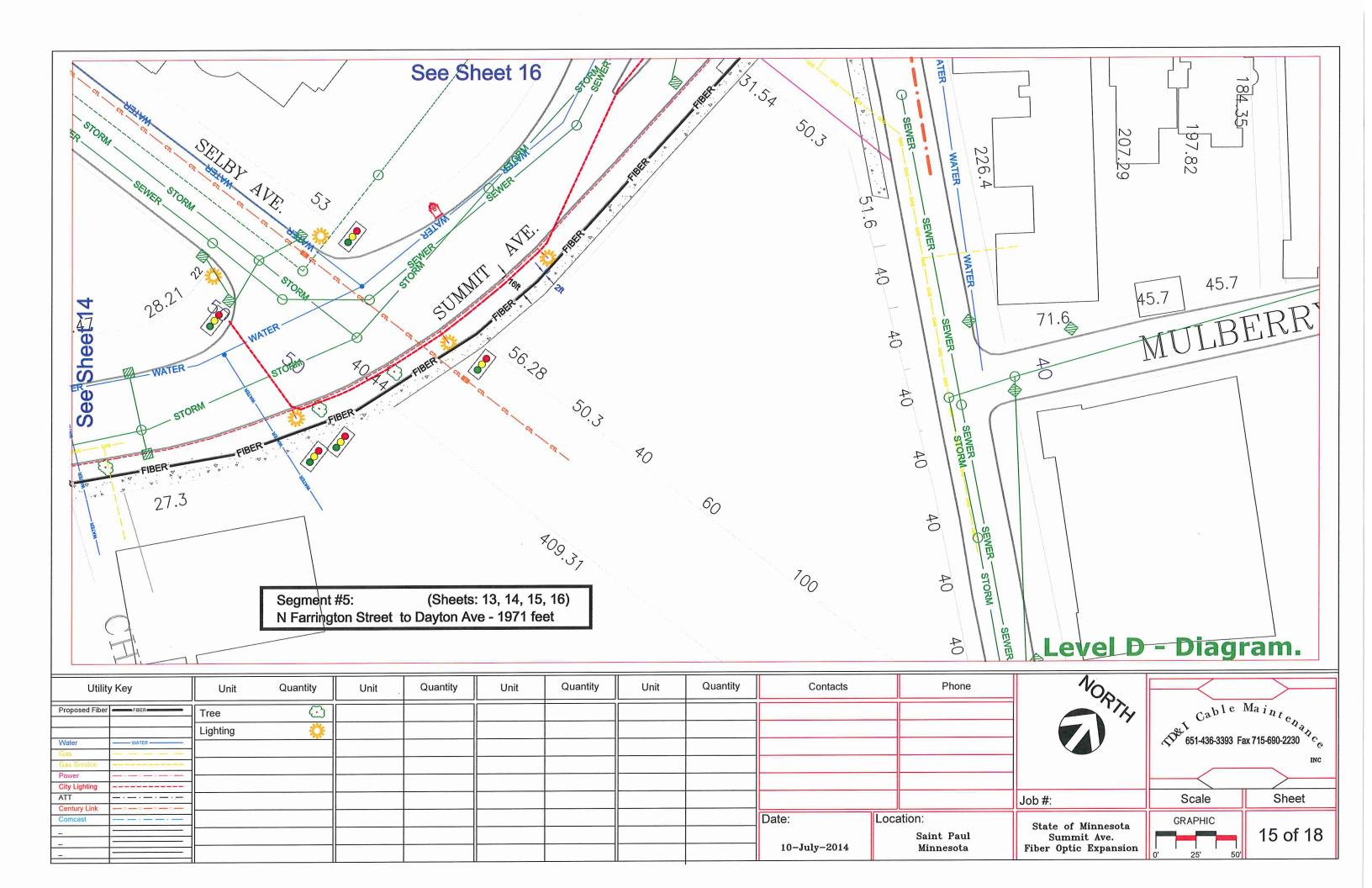


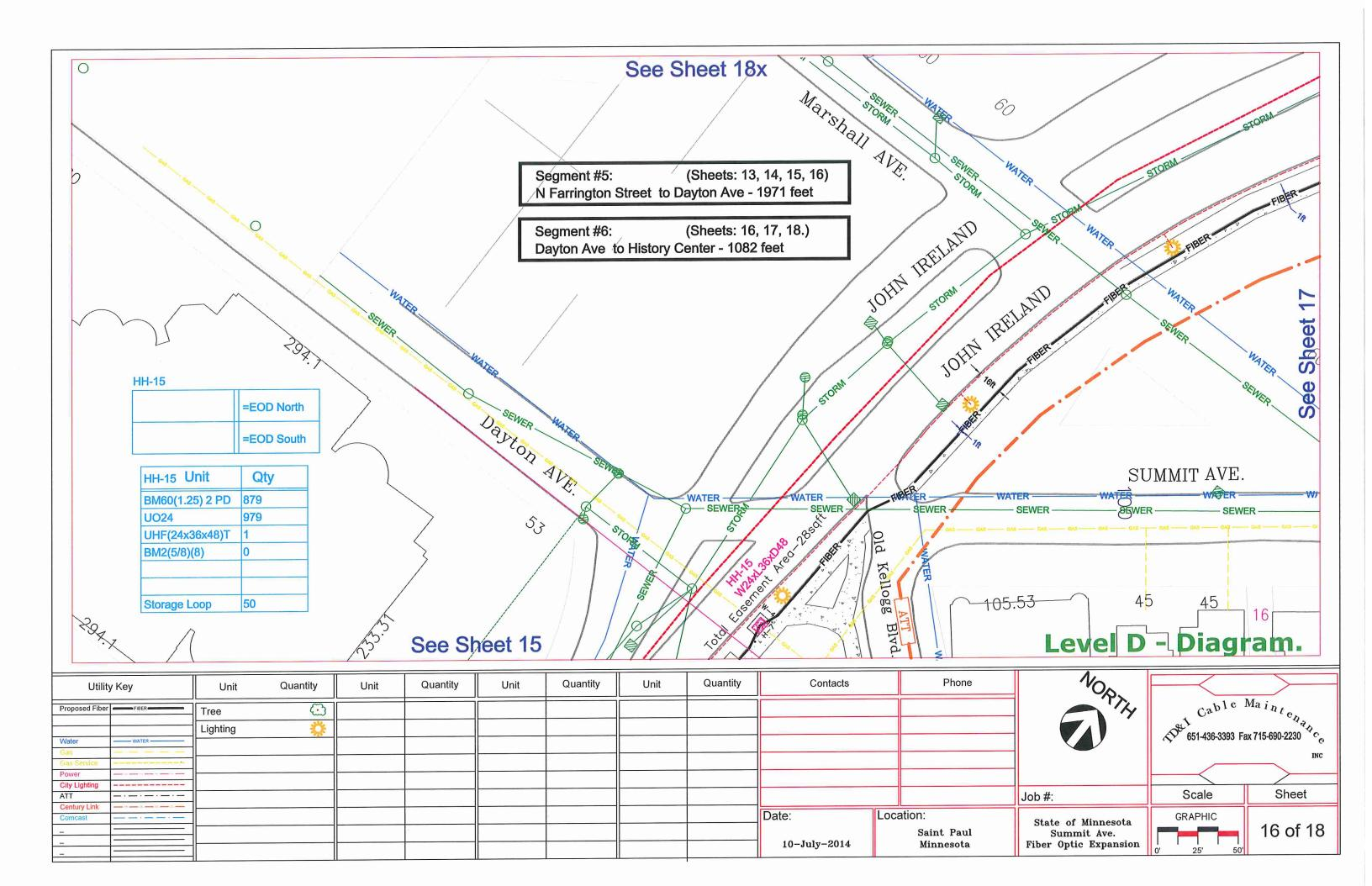


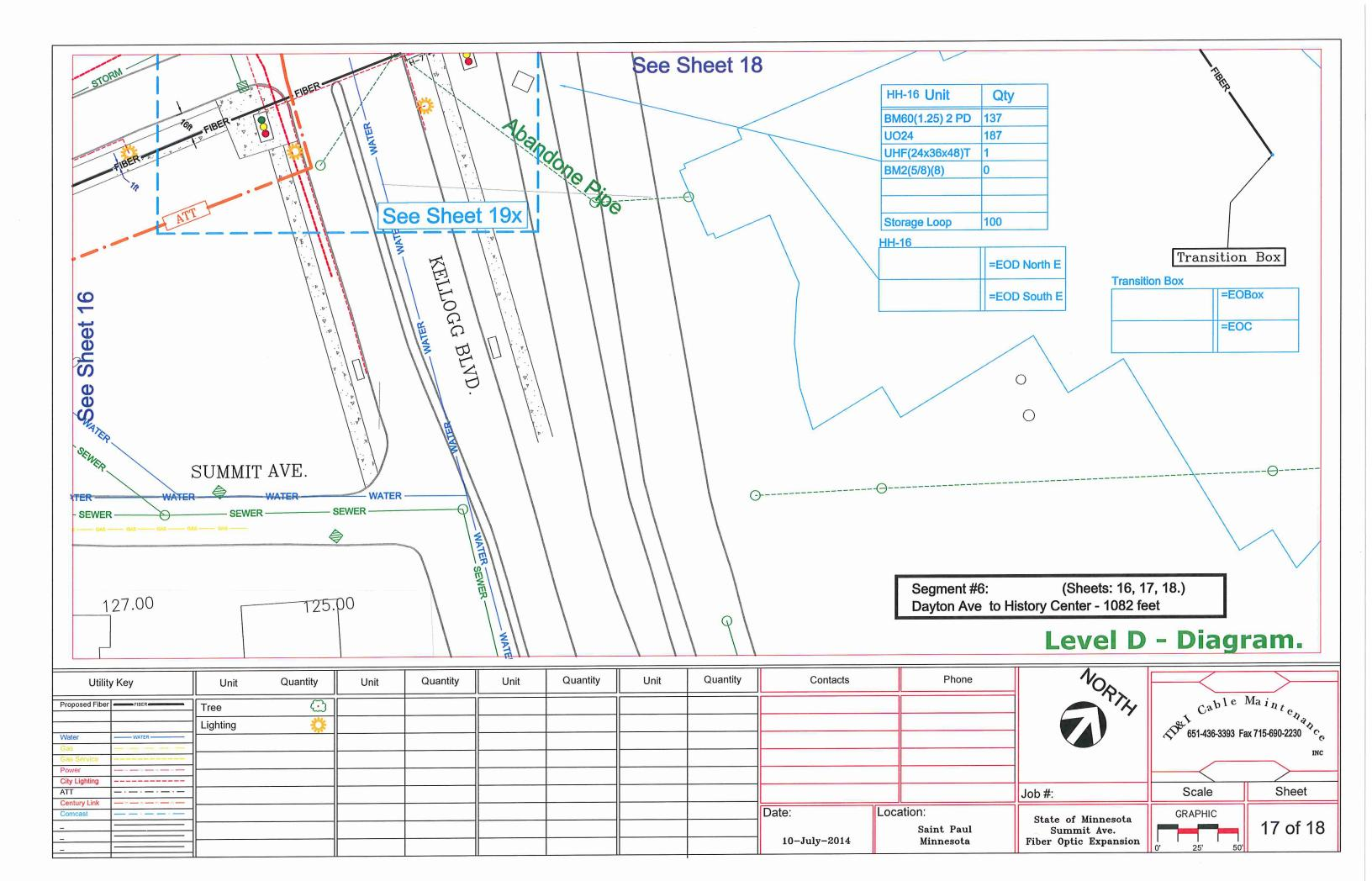


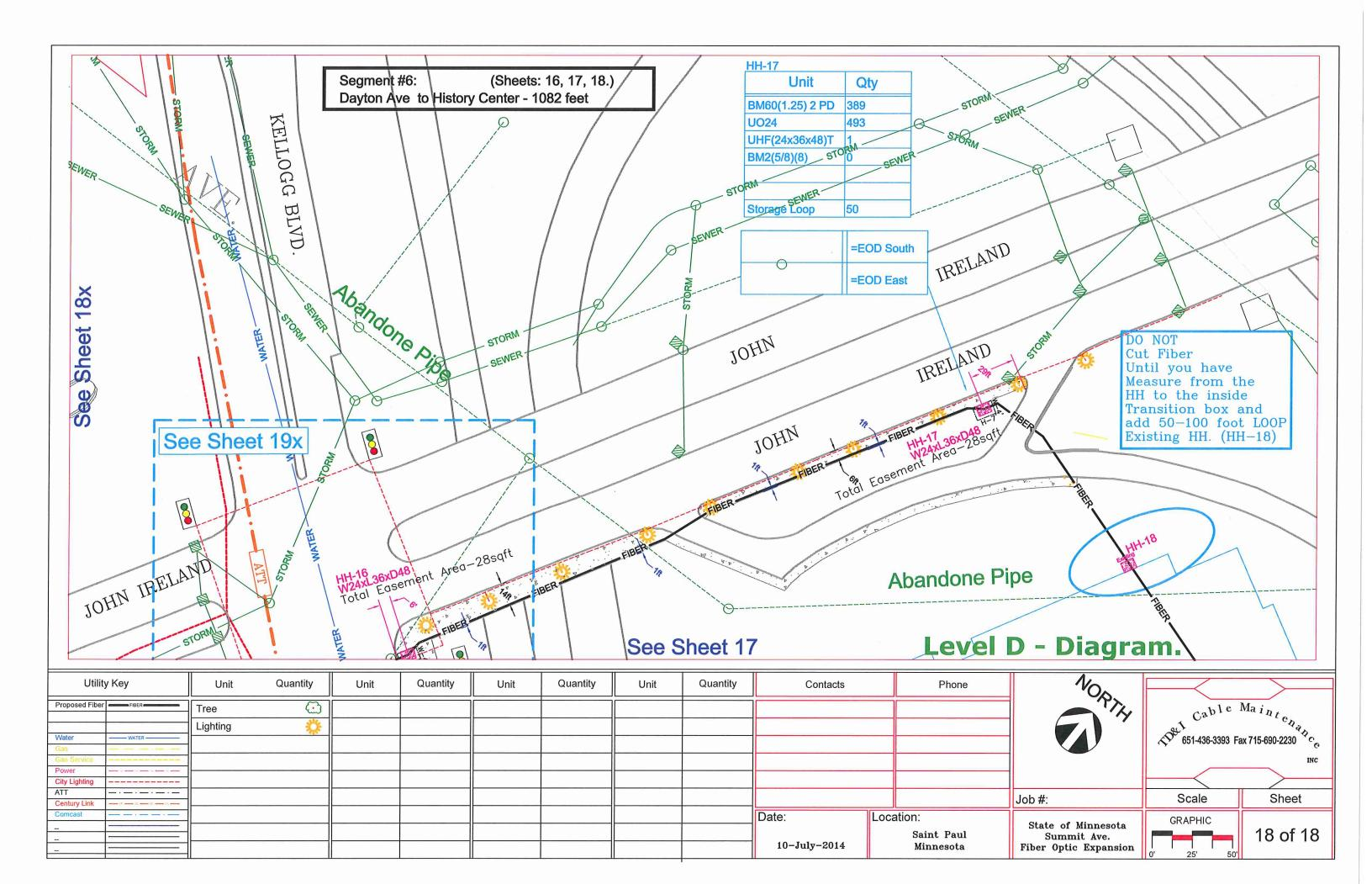


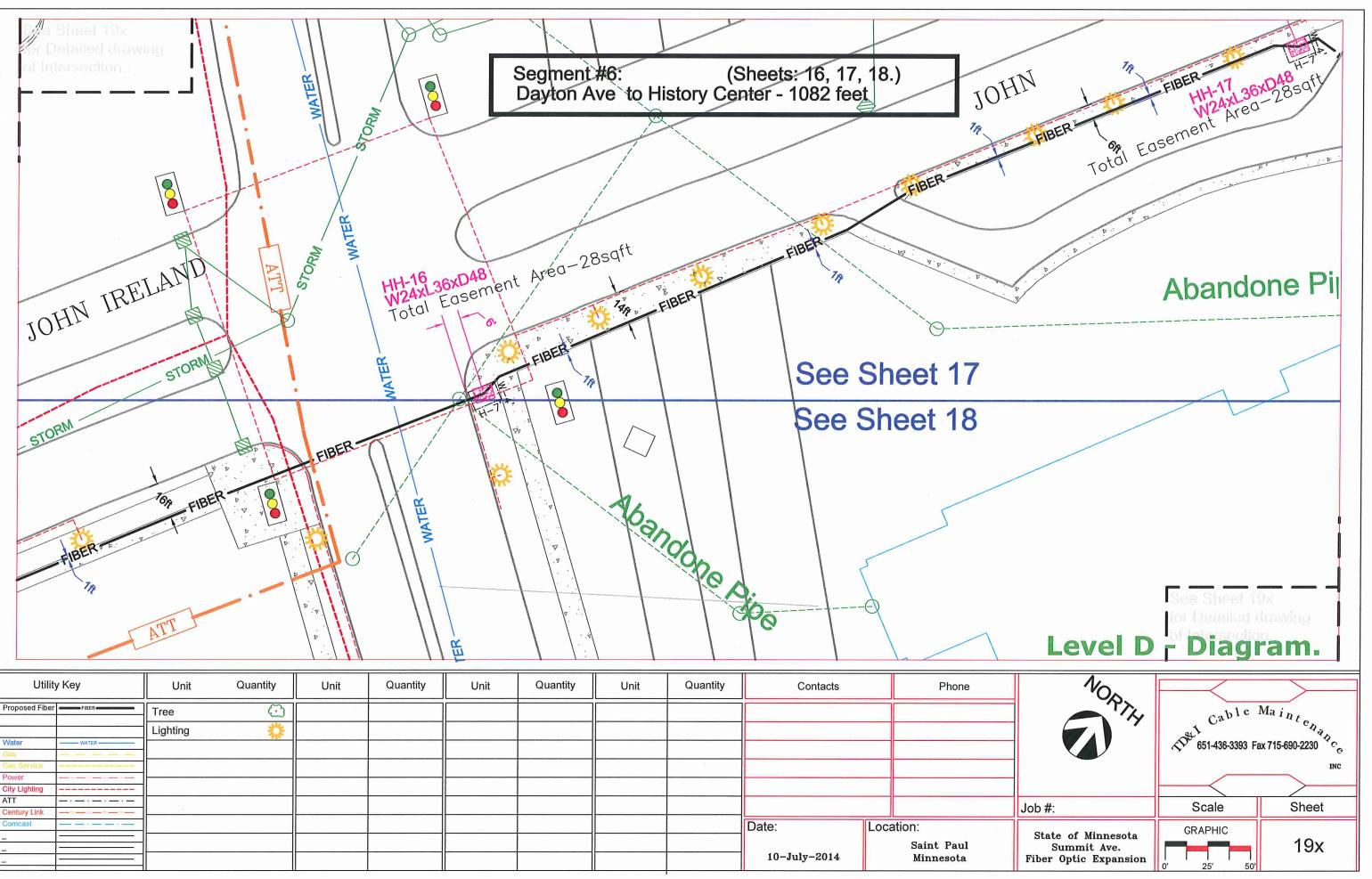












Utilit	y Key	Unit	Quantity	Unit	Quantity	Unit	Quantity	Unit	Quantity	Contacts	Phone
Proposed Fiber	FIBER	Tree	$\bigcirc$								
		Lighting	<b>\$</b>								
Water											
Gas											
Gas Service											
Power											
City Lighting										E	
ATT	_·-·-·										
Century Link	$-\sigma_1 - \sigma_2 - \sigma_3 - \sigma_4 - \sigma_5$	14									
Comcast										Date:	Location:
-											
_											Saint Paul
-										10-July-2014	Minnesota