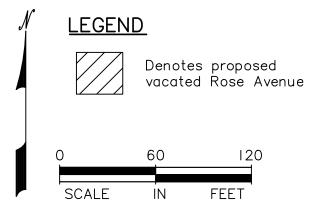
## Proposed Rose Avenue Vacation 28 29 25 26 22 23 24 20 21 19 SE CORNER BLOCK S LINE OF BLOCK I-BLOCK I 257.05 AREA=19.690 SQ. FT ROSE L = 6.03PAWE R=50.00 ×Ń88°57′22″E Δ=6°54′45" ADDITION WESTERLY LINE OF GREENBRIER STREET N LINE OF BLOCK 2 ST. 10 12 11 2



SHEET 2 OF 2 SHEETS

2009-154-A 682/43 T.029, R.22, S.29 2009154A002R3.dwg SFH/SMT

I hereby certify that this sketch, plan, or report was prepared by me or under my direct supervision and that I am a duly Licensed Land Surveyor under the laws of the State of Minnesota.

Dated this 26th day of April, 2013

SUNDE LAND SURVEYING, LLC.

S. Hanson, P.L.S. Minn. Lic. No. 15480

July 8, 2013 (Revise description) REVISED:

REVISED: September 19, 2013 (Per comments) September 23, 2013 (Per comments) REVISED:



9001 East Bloomington Freeway (35W) • Suite 118 Bloomington, Minnesota 55420-3435 952-881-2455 (Fax: 952-888-9526)

DARCEL

www.sunde.com

## Proposed Rose Avenue Vacation Description

That part of Rose Avenue dedicated in the plat of EVANS ADDITION TO THE CITY OF SAINT PAUL, according to the recorded plat thereof, Ramsey County, Minnesota, Iying westerly of Greenbrier Street and Iying easterly of a line described as commencing at the southeast corner of Block I, said EVANS ADDITION TO THE CITY OF SAINT PAUL; thence on an assumed bearing of South 88 degrees 57 minutes 22 seconds West along the south line of said Block I, a distance of 257.05 feet to the point of beginning of the line to be described; thence southwesterly a distance of 78.69 feet along a tangential curve concave to the southeast having a radius of 50.00 feet and a central angle of 90 degrees 10 minutes 26 seconds; thence South 00 degrees 56 minutes I3 seconds East, not tangent to said curve, a distance of 9.83 feet; thence southerly a distance of 6.03 feet along a tangential curve concave to the east having a radius of 50.00 feet and a central angle of 6 degrees 54 minutes 45 seconds to the north line of Block 2, said EVANS ADDITION TO THE CITY OF SAINT PAUL and said line there terminating.

I hereby certify that this sketch, plan, or report was prepared by me or under my direct supervision and that I am a duly Licensed Land Surveyor under the laws of the State of Minnesota.

Dated this 26th day of April, 2013

SUNDE LAND SURVEYING, LLC.

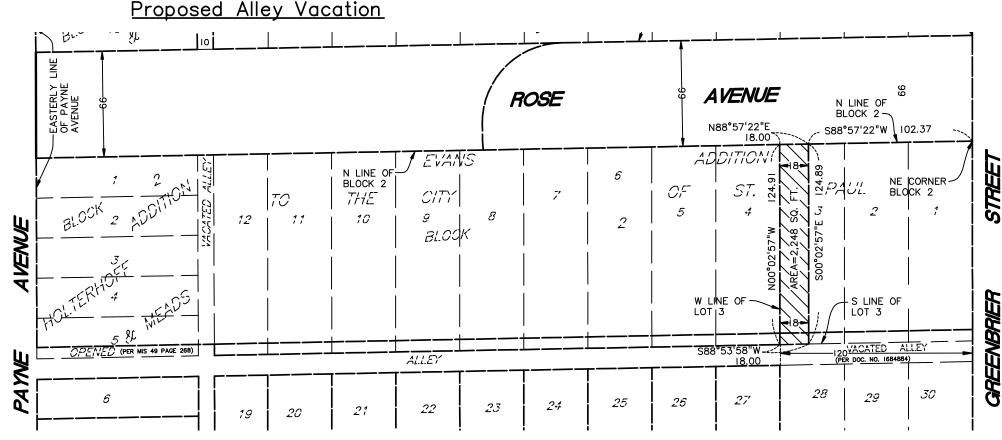
By: Mak & Hanson


Mark S. Hanson, P.L.S. Minn. Lic. No. 15480

REVISED: July 8, 2013 (Revise description)

REVISED: September 19, 2013 (Per comments) REVISED: September 23, 2013 (Per comments)







SHEET 2 OF 2 SHEETS 2009-154-A 682/43 T.029, R.22, S.29 2009154A002R3.dwg SFH/SMT I hereby certify that this sketch, plan, or report was prepared by me or under my direct supervision and that I am a duly Licensed Land Surveyor under the laws of the State of Minnesota.

Dated this 26th day of April, 2013

SUNDE LAND SURVEYING, LLC.

By: Mark S. Hanson, P.L.S. Minn. Lic. No. 15480

REVISED: July 8, 2013 (Revise description)

REVISED: September 19, 2013 (Per comments)

REVISED: September 23, 2013 (Per comments)



9001 East Bloomington Freeway (35W) • Suite 118 Bloomington, Minnesota 55420-3435 952-881-2455 (Fax: 952-888-9526)

www.sunde.com

## Proposed Alley Vacation Description

That part of the alley located over and across the westerly 18.00 feet of Lot 3, Block 2, EVANS ADDITION TO THE CITY OF SAINT PAUL, according to the recorded plat thereof, Ramsey County, Minnesota.

I hereby certify that this sketch, plan, or report was prepared by me or under my direct supervision and that I am a duly Licensed Land Surveyor under the laws of the State of Minnesota.

Dated this 26th day of April, 2013

SUNDE LAND SURVEYING, LLC.

By: //ak / /Yanson\_\_\_\_\_\_ Mark S. Hanson, P.L.S. Minn. Lic. No. 15480

REVISED: July 8, 2013 (Revise description)
REVISED: September 19, 2013 (Per comments)

REVISED: September 19, 2013 (Per comments)
REVISED: September 23, 2013 (Per comments)

