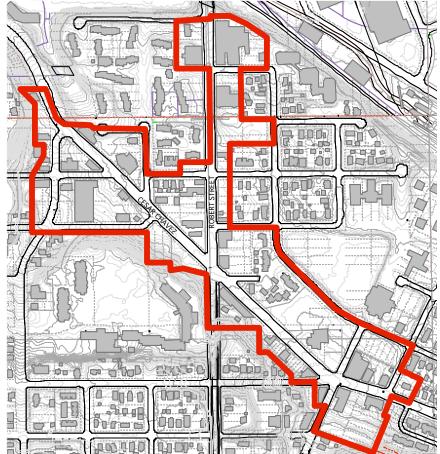


The District del Sol Small Area Plan Recommended by the Saint Paul Planning Commission on November 2, 2012 Adopted by the City Council

Contents	Credits	
Study Area 1 Purpose 3	Area Plan Task Force Members	Key Staff - City Planning and Economic Development-
Overall Vision 4	Monica Bryand Elena Gaarder	Kate Reilly, City Planner Lucy Thompson, Principal City Planner
Objectives and Strategies:	Jim Gilbert	Amy Spong, Heritage Preservation
Natural Landscape, Water Resources and Energy	Robert Mendez Ellen Miller	Commission
Efficiency5	Don Oberdorfer Karen Reid	Public Works- Mike Klassen
Land Use9	Tomas Silva, Jr.	Division Director of Transportation Planning
Commercial Vitality12	Roxanne Young	Monica Beeman
_ Public Realm and		Head of Traffic Engineering Group
Transportation14	Saint Paul Planning Commission	Parks-
Open Space19	Representative	Jody Martinez, ASLA
Community Development20	D. Marster	Manager - Design and Construction
Public Art 22	David Wickiser	
Historic Preservation24	Planning Consultants	
	Planning and Urban Design-	
Implementation26	Lunning Wende Associates, Inc.	West Side Community Organization Elena Gaarder, Executive Director
•	Planning and Transportation-	Lydia Nobello
Appendices: A: Current Zoning	Biko Associates	, Monica Bryand
711 0011 0111 2011118		Don Oberdorfer
Additional Documents	Market Research	Ellen Miller
Maxfield Research - A Market Analysis for	Maxfield Research	
Redevelopment Along Cesar Chavez Street in Saint Paul, Minnesota 2011		Cover photo
in Saint Paul, Minnesota 2011		Bing Maps
Biko Associates - Final Parking Analysis		
Findings 2011		

Study Area





District del Sol is the primary commercial district on Saint Paul's West Side. It is centered around the intersection of Robert and Cesar Chavez streets, and along Cesar Chavez to Ada on the east and Wabasha on the west. Best known for its annual Cinco de Mayo Fiesta and its colorful, active storefronts, District del Sol draws regional visitors to its restaurants and shops year around, as it also serves the daily needs of its adjacent residential neighborhood. Situated along the wooded upper bluff line, with excellent views of downtown and a fine collection of public art, its commercial streets offer unique appeal to pedestrians.



All Images Lunning Wende Associates

The commercial district benefits from its proximity to downtown Saint Paul, new development and parkland at Harriet Island, the Mississippi River, and the mature neighborhoods of the West Side. Once served by streecar lines like Robert, Concord, Fairfield, Dakota and Stryker, the area is now served by four Metro Transit bus lines, bike trails and nearby Highway 52, District del Sol is well-connected to the city and region. It will be further advantaged by the completion of Central Corridor light rail, commuter rail into downtown Saint Paul and the Robert Street commuter busway (currently under study).

District del Sol's adjacent neighborhoods benefit from the small town feel of the district and excellent transit connections throughout the metro area. The imprint of the streetcar is visible on the West Side, and neighborhoods feature complete sidewalks and houses with elegant front porches, with the majority of the housing being constructed in the 1880s and 1890s.

The desirability of the West Side neighborhood will likely lead to demand for a wider range of goods and services in the commercial district, with an increasing focus on daily shopping by nearby residents. This in turn, appeals to regional visitors.











All Images Lunning Wende Associates



Purpose of the Plan

Residents and businesses on the West Side have highlighted the Robert and Cesar Chavez intersection for revitalization since the initial vacancy of the Riverview Commercial Club building on the southeast corner of the intersection. Since the 1980s, area plans have highlighted Robert/Cesar Chavez as an opportunity intersection for cultivation of a pedestrian-friendly retail destination, providing amenities and services to area residents as well as employment opportunities and entertainment for the broader Metropolitan Area.

The 1999 Robert and Cesar Chavez Revitalization Program identified three nodes along what was then called Concord Street: an eastern node at State and Concord, a western node at Wabasha and Concord, and a central node at Robert and Concord. The 1999 plan also led to the branding of the commercial area as "District del Sol" – a reflection of the Corridor's concentration of Hispanic/Latino residents and business owners. As a component of the branding effort, Concord Street was re-named Cesar Chavez Street from Highway 52 to Wabasha, banners were installed along Cesar Chavez and Robert streets, and a series of branding improvements was made to reinforce the vibrancy and image of the brand within the business community. District del Sol is now a recognizable brand throughout the Twin Cities, particularly through the growing success of the Cinco de Mayo Fiesta as a regional celebration.

Since initial planning efforts, significant progress has been made at the eastern and western nodes of the District. La Clinica and the Paul and Sheila Wellstone Center have each rebuilt their facilities and significantly expanded their operations. In addition, Boca Chica Restaraunte and El Burrito Mercado have become regional draws broadly recognized as high-quality, unique retail and restaurant destinations. These large anchor businesses have stabilized the eastern and western nodes, and created a concentration of pedestrian and retail activity that brings West Side residents and visitors from throughout the metropolitan area into District del Sol.

Despite these successes, the central node of District del Sol has deteriorated. The now-demolished Riverview Commercial Club, Astor Theater and Kreager Vending buildings, comprising the southeast and southwest corners of the Robert / Cesar Chavez intersection, were significantly under-utilized as warehouse facilities or vacant buildings for the last two decades. By 2009, all three buildings were registered as Category III vacant buildings with significant code deficiencies. The three sites comprise two acres of land in the heart of District del Sol that are unused at the most travelled intersection on the West Side. Revitalization and adaptive reuse of structures at the central node provides an opportunity to connect the successful eastern and western nodes of District del Sol, and create a cohesive commercial district with an improved pedestrian environment. Revitalization is also an opportunity to showcase Saint Paul and District del Sol to commuters passing through the Robert / Cesar Chavez intersection.

Overall Vision

District del Sol is a vibrant destination characterized by colorful buildings, public art installations and activities, and a diverse variety of residents. Most markedly, the largest concentration of Hispanic and Latino residents in Saint Paul has historically lived within walking distance of the District, a tradition that continues to this day. Emerging as a new trend is a concentration of Somali, Cambodian and Hmong residents, who complement the diversity and immigrant history of the Corridor.

For the past decade, the central node of District del Sol at Robert and Cesar Chavez Streets has been seen by West Side community members as an opportunity for the creation of an urban village and transit hub. When implemented, revitalization of the intersection will build on the existing success in the east and west nodes by adding diversity to the current business mix and ensuring that all people within walking distance of the Corridor have access to basic daily needs. Affordable groceries serving a diverse demographic, laundry, and entertainment are high-priority future uses. The vision of District del Sol is a community where:



Lunning Wende Associates

the Natural Environment is protected and restored.

Land Use is consistent with a mixed-use, transit-oriented traditional neighborhood.

Commercial Vitality is measured by choice and variety.

the Public Realm and Transportation options support a thriving commercial district.

Open Space enriches daily life.

Community Development meets the wide range of resident and business needs.

Public Art is an integral element in expressing cultural values.

Historic Preservation is an integral element in sustaining community character.



Lunning Wende Associates

Natural Environment, Water Resources and Energy Efficiency

The community believes that it is District del Sol's natural environment that makes the area special. Nestled within the river valley, the commercial district, sitting on the mid-level plateau of the bluffs, is unique to the city and the region. The community also understands the importance of being part of the larger Mississippi River Valley and playing a role in natural resource conservation.

The bluffs have been both an asset and a deterrent to the neighborhood's development. On one hand, they are an iconic element of the community. On the other hand, the vertical separation between District del Sol and the Flats has constrained integration of the commercial district into the larger neighborhood. There are other significant challenges with the bluff landscape, including instability, erosion and non-native plant infestation.

District del Sol and the larger West Side neighborhood are served by the Lower Mississippi Watershed District. Since approximately fifty percent of the West Side's perimeter is adjacent to the Mississippi River, development of a stormwater management plan is a priority. This will allow the neighborhood and commercial district to develop programs to address stormwater and hydrological issues.

Energy efficiency is a priority issue for District del Sol. Being an established commercial district, with limited reinvestment over the years, there is a great potential to improve the performance of these buildings. In addition, the preservation and adaptive reuse of existing building stock are important environmental strategies.



Lunning Wende Associates



Lunning Wende Associates

Natural Environment Objectives

The community understands the unique setting of District del Sol and has identified several initiatives to complement and improve its connections to nature.

- Encourage public and private projects to protect and enhance the natural landscape within the context of redevelopment.
- Improve the street tree environment.
- Daylight streams where possible.
- Maintain and improve bluff stability.
- Implement the West Side Bluff Management Plan.

Natural Environment Objectives and Strategies

- NE1. Encourage public and private projects to protect and enhance the natural landscape within the context of redevelopment.
 - NE1.1 Identify elements of the natural landscape that are unique to District del Sol; ensure that they are incorporated into new development.
 - NE1.2 Plan redevelopment along the bluff edge in response to the natural topography and in such a way that the bluffs continue to be a defining feature.
- NE2. Improve the street tree environment.
 - NE 2.1 Inventory and map existing street tree conditions and identify sites for new plantings.
 - NE2.1 Ensure adequate watering, fertilization and space for existing trees.
 - NE2.2 Incorporate the City of Saint Paul's standard planting procedure for new street trees.

- NE3. Daylight streams where possible.
 - NE3.1 Identify and map historic water courses.
 - NE3.2 Research opportunities to daylight these water courses.
- NE4. Maintain and improve bluff stability.
 - NE4.1 Conduct a structural stability assessment of the bluffs.
 - NE4.2 Identify causes of erosion.
 - NE4.3 Inventory plant and animal species.
 - NE4.4 Work with bluff property owners to remove invasive plants and replant native species.
 - NE4.5 Research and explore strategies to improve bluff stability where needed.
- NE5. Implement the West Side Bluff Management Plan.

Water Resources Objectives

District del Sol is in the Lower Mississippi Watershed District (LMWD). While the requirements of the LMWD are not as strict as those of the Capitol Region Watershed District, better managing surface water and stormwater is a priority.

- Establish the stricter Capital Region Watershed District standards for new and infill development on the West Side.
- Develop a stormwater management plan for District del Sol.
- Establish a stormwater assistance program for business and property owners.

Water Resources Objectives and Strategies

- WR1. Analyze whether the Capital Region Watershed District standards for new and infill development are appropriate for the West Side.
 - WR1.1 If appropriate, recommend changes to standards for submittal to the LMWD.
- WR2. Develop a stormwater management plan for District del Sol.
 - WR2.1 Prepare a hydrology study to map the watershed and determine stormwater volumes.
 - WR2.2 Evaluate potential to incorporate stormwater/ surface water treatment into neighborhood parks or amenities.
- WR3. Establish a stormwater assistance program for business and property owners.
 - WR3.1 Develop pilot projects emphasizing the "greening" of parking lots such as; installation of raingardens, redesign of existing parking lots, and use of permeable paving.



Energy Efficiency Objectives

Commercial districts can be large users of gas, water and electric energy. Reusing existing building stock while improving and maintaining energy performance is an efficient use of resources. Objectives to increase their efficiency and reduce business overhead include:

- Establish a baseline energy use metric for the District.
- Expand solar energy use for commercial and residential structures.
- Establish an energy retrofit / conservation program.
- Establish an educational program for energy conservation.

Energy Efficiency Objectives and Strategies

- E1. Establish a baseline energy use metric for the District.
 - E1.1 Conduct a basic energy audit for commercial and residential structures in the District.
 - E1.2 Plot energy information in energy modeling software to serve as a baseline metric.
 - E1.3 Involve Energy Smart and other programs in audits of commercial buildings.
 - E1.4 Involve Neighborhood Energy Connection and other programs in audits of residential buildings.
- E2. Expand solar energy use for commercial and residential structures.
 - E2.1 Conduct structural and roof condition surveys to assess a building's capability to support additional rooftop loading.
 - E2.2 Contract with a solar supplier for a solar assessment.

- E3. Establish an energy retrofit / conservation program.
 - E3.1 Provide resources to residents and businesses on energy loans and rebates.
- E4. Establish an educational program for energy conservation.
 - E4.1 Educate residents and business owners on energy consumption.



Melanie Conner -Getty Images



Land Use

District del Sol recently engaged community members in a zoning study, resulting in the rezoning of the commercial district to T2 Traditional Neighborhood 2. T2 was determined to be the best fit for the District because it allows a mix of residential and commercial uses at heights and densities appropriate for a pedestrian friendly, transit-oriented corridor.

- Promote development that is compatible with an urban, mixed-use, transit-oriented commercial corridor.
- Prioritize retention of existing building stock over demolition.

Land Use Objectives and Strategies

- LU1. Promote development that is compatible with an urban, mixed-use, transit-oriented commercial corridor.
 - LU1.1 Encourage better utilization of land through a mix of uses, particularly near transit stops.
 - LU1.2 Concentrate businesses that provide goods and services to residents at the three commercial nodes.
 - LU1.3 Identify opportunity sites that could be assembled for redevelopment projects, while incorporating historic resources into new development.
 - LU1.4 Create a site assembly program to provide parcels of sufficient size to develop the types of projects identified in this plan.
 - LU1.5 Encourage the mixed-use redevelopment of properties on opportunity sites on Cesar Chavez and Robert streets, including housing, civic institutions, and destination businesses, including commercial offices.

- LU1.6 Encourage multi-story building heights with multiple uses throughout District del Sol.
- LU2. Prioritize retention of existing building stock over demolition.
 - LU2.1 Incorporate historic resources into new developments.
 - LU2.2 Conduct a condition survey of buildings along Cesar Chavez and Robert streets.
 - LU2.3 Realize the full economic potential of historic resources.



Lunning Wende Associates

Existing Land Use

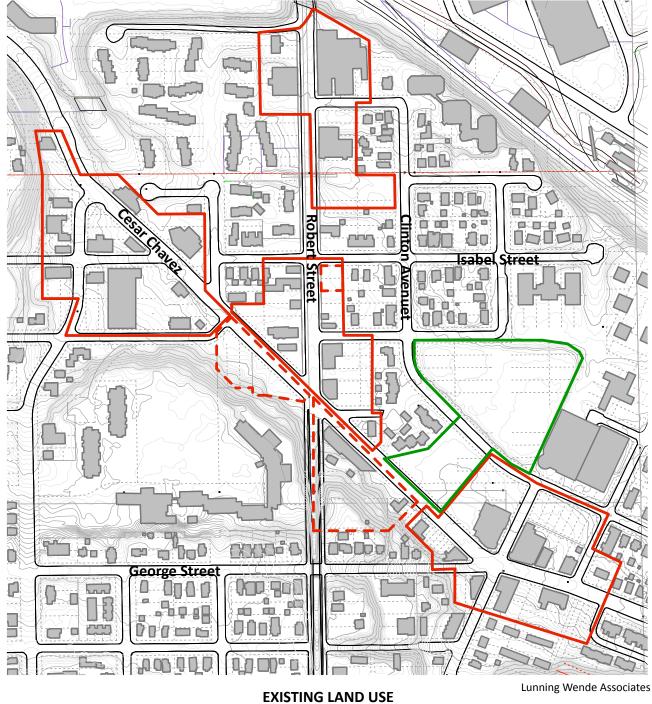
The current configuration indicates four areas of concentrated retail and commercial uses separated by residential uses. There is also Parque Castillo that fronts on Cesar Chavez Street and connects to a large recreational space to the northeast. In addition, there are three redevelopment sites which are strategically located in the vicinity of the Robert/Cesar Chavez intersection.

While the commercial nodes at Wabasha/Cesar Chavez and George/ Cesar Chavez intersections provide a lively pedestrian environment, the rest of the District offers little for the pedestrian.

Existing Commercial

Existing Park/Open Space

Redevelopment Sites

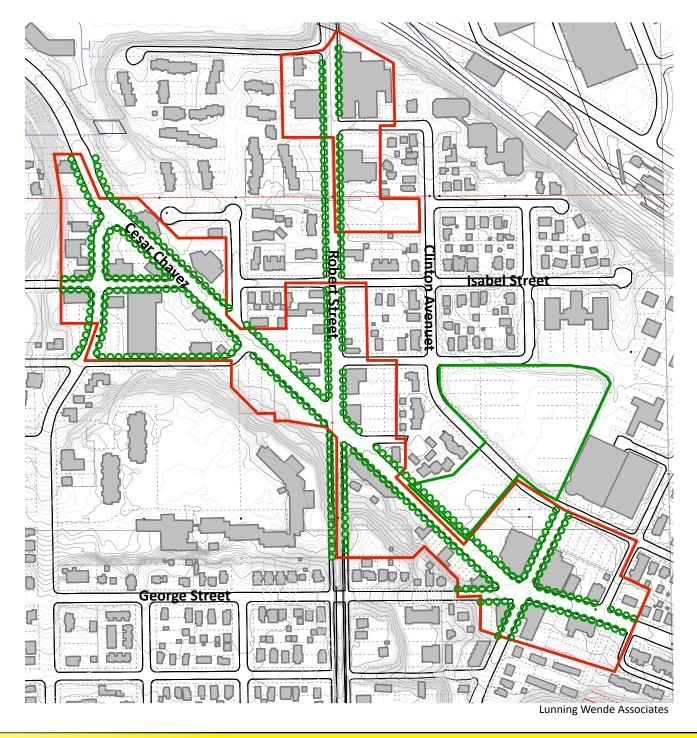


Proposed Land Use

The opportunity for District del Sol is to develop the three redevelopment sites to reinforce the continuity of the District as a whole. Mixed-use development offers a variety of uses for the first floor spaces while incorporating additional housing into the District's land use pattern. At the same time, these redevelopment sites provide infill structures to provide for a continuous pedestrian environment throughout the District.

Unified District del Sol

oooooo Improved Pedestrian Environment



Commercial Vitality

The District del Sol Plan boundaries are defined by the new T2 zoning district, which was adopted in 2010. Existing businesses are primarily small, independent retail operations. The ownership is approximately 50% Latino. The Latino influence has led to the revitalization of several buildings from early commercial brick storefronts to colorful stucco washes in vibrant colors. This vibrancy has been incorporated in subsequent streetscape, bus shelter, and public art projects, including murals. The Latino culture has also influenced the commercial district's branding and name, and has expanded to include other cultures such as Lebanese, Somali and Hmong communities. Commercial vitality objectives are:

- Support and retain the current business mix.
- Attract new businesses that complement the existing commercial mix.
- Create a strong business community.
- Continue to capitalize on neighborhood characteristics to create a strong identity and brand for the District.

Commercial Vitality Objectives and Strategies

CV1. Support and retain the current business mix.

CV1.1 Continue the façade improvement program, targeting destination, commercial and institutional uses; if possible, concentrate loans within single blocks to achieve a greater aesthetic and economic impact.

CV1.2 Create programs to decrease business operating costs through energy efficiency improvements, stormwater management projects, and waste reduction implementation.

CV1.3 Continue and expand the District del Sol Buy Local program to encourage business and consumer support of local businesses.



Lunning Wende Associates

- CV2. Attract new businesses that complement the existing commercial mix.
 - CV2.1 Attract businesses that will increase the diversity of neighborhood services available to neighborhood residents. See the related Maxfield Research document for a detailed market study of the District del Sol corridor.
 - CV2.2 Facilitate increased access to affordable food that responds to the preferences of the neighborhood's diverse residents.
- CV3. Create a strong business community.
 - CV3.1 Connect business owners with existing programs and partners that offer building and storefront improvement financing, energy efficiency programs and technical assistance.
 - CV3.2 Ensure that the business retention and improvement programs previously provided by the Riverview Economic Development Association continue under the Neighborhood Development Alliance.



- CV4. Continue to capitalize on neighborhood characteristics, including historic resources, to create a strong identity and brand for the District.
 - CV4.1 Promote District del Sol through a clear and visible branding strategy.
 - CV4.2 Maintain signage to identify District del Sol.
 - CV4.2.1 Refresh and expand the gateway installations in the western node (Wabasha/Cesar Chavez intersection) and at the Girl Scouts Bridge, and create new installations at the central (Robert/Cesar Chavez intersection) and eastern (Ada/Cesar Chavez intersection) nodes of the District.
 - CV4.3 Continue implementation of the District del Sol paint program and encourage utilization of vibrant colors that reinforce the District del Sol brand.
 - CV4.4 Explore updating the District del Sol brand to incorporate new businesses.
 - CV4.5 Co-market and co-brand with partners such as Smith Avenue, other neighborhood organizations, media outlets and "Visit Saint Paul."

Public Realm and Transportation

Over the years, efforts have been made to improve the pedestrian environment in the commercial district. These improvements have included pedestrian-scale lighting, decorative bus shelters, hanging planters, and artist-designed benches and trash cans. While most of these improvements have been made at the Wabasha and George Street nodes, the areas between, with vacant or under-utilized sites, are more challenging for the pedestrian. Public realm objectives are:

- Improve the pedestrian environment to make District del Sol a more inviting place to visit and do business.
- Connect the three commercial nodes.
- Incorporate planting and public art on buildings, in private open spaces, and in the public realm to reflect the culture of the District and celebrate its character.

Public Realm Objectives and Strategies

- PR1. Improve the pedestrian environment to make District del Sol a more inviting place to visit and do business.
 - PR1.1 Enhance the pedestrian bridge on Robert north of Cesar Chavez and the George Street bridge over Robert Street to create welcoming gateways.
 - PR1.2 Improve and strengthen pedestrian connections to the neighborhoods
- PR2. Connect the three commercial nodes.
 - PR2.1 Identify spaces that can be developed as plaza areas along Cesar Chavez Street.
 - PR2.2 Consider a new street design for Cesar Chavez Street that widens the pedestrian zone and eliminates the center turn lane where possible.
 - PR2.3 Incorporate public plaza areas into the redevelopment sites on the south side of Cesar Chavez Street.

- PR3. Incorporate planting and public art on buildings, in private open spaces, and in the public realm to reflect the culture of the District and celebrate its character.
 - PR3.1 Develop a program to work with business owners and private properties to encourage incorporation of plantings and/or public art.





Images by Lunning Wende Associates



Lunning Wende Associates

A series of pedestrian plazas could be developed throughout District del Sol as a method to improve the pedestrian environment and connect the four commercial/retail nodes together. These plazas could contain seating, native plants, pedestrian lighting and public art.

Potential plazas in orange

Transportation Objectives

In addition to improving the public realm for the pedestrian, adjustments and improvements are needed to accommodate and promote other transportation modes. Transportation objectives are:

- Eliminate confusion and increase safety for motorized vehicles and pedestrians at the Robert/Cesar Chavez intersection.
- Implement the Metropolitan Council's 2030 Transit Plan for Robert Street.
- Provide additional traffic calming strategies as traffic moves east/west through the District; enhance pedestrian mobility within the District.
- Provide an adequate supply of parking to meet demand within parameters defined by Traditional Neighborhood zoning.
- Accommodate bicycles throughout District del Sol.

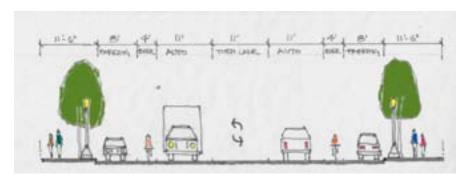
Transportation Objectives and Strategies

- T1. Eliminate confusion and increase safety for motorized vehicles and pedestrians at the Robert/Cesar Chavez intersection.
 - T1.1 Consider and test the viability of converting the northbound and southbound Robert Street frontage roads, between Cesar Chavez and George, to pedestrian walkways.
 - T1.2 Develop pedestrian plazas (landings) at the top and bottom of the pedestrian walkways --- on the northeast and northwest corners of the Robert/ George intersection and the southeast and southwest corners of the Robert/Cesar Chavez intersection.

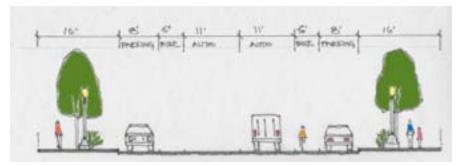


Lunning Wende Associates

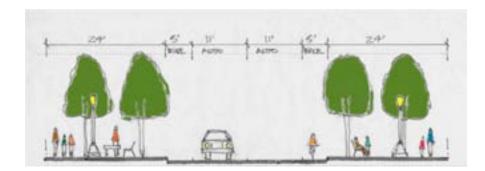
- T2. Implement the Metropolitan Council's 2030 Transit Plan for Robert Street.
 - T2.1 Develop a northbound Bus Rapid Transit (BRT) station and a southbound BRT station at the intersection of Robert/Cesar Chavez.
 - T2.2 Integrate the two BRT stations with adjacent land use.
- T3. Provide additional traffic calming strategies as traffic moves east/west through the District as opportunity and funding allow. Enhance pedestrian mobility within the District.
 - T3.1 Streets will continue to be designed utilizing current "Urban State Design Standards" as stated in the City of Saint Paul Comprehensive Plan.
 - T3.2 Explore and test with local businesses, the relocation of on-street parking and, if successful, seek funding to widen the boulevard to utilize this area for pedestrian and greening purposes.



Existing Street Section - 80' ROW - 11'6" Pedestrian Space



Possible Street Section - 16'0" Pedestrian Space



Possible Street Section at "bump-outs" - 24'0" Pedestrian Space
Images by Lunning Wende Associates

- T4. Provide an adequate supply of parking to meet demand within parameters defined by Traditional Neighborhood zoning.
 - T4.1 Encourage owners of parking lots to develop and implement a shared parking policy for the District.
 - T4.2 Promote timed parking limits along Cesar Chavez.
- T5. Accommodate bicycles throughout District del Sol.
 - T5.1 Complete the bicycle system of on-street bike lanes throughout the District.
 - T5.2 Encourage business owners to install bicycle racks, subject to review, approval, and permit by the Department of Public Works.
 - T5.3 Encourage business operators to have City of Saint Paul bicycle maps available for distribution to customers.





Images by Lunning Wende Associates



Open Space

District del Sol is fortunate to have a large park, Parque Castillo, fronting on Cesar Chavez Street. Parque Castillo has the opportunity to more fully contribute to the pedestrian environment along the corridor. Open space objectives are:

- Increase use of and access to Parque Castillo.
- Reflect community values of safety, respect for the natural environment and celebration of cultural diversity in parks and public space design.

Open Space Objectives and Strategies

OS1. Increase use of and access to Parque Castillo.

OS1.1 Provide additional recreation facilities at Parque Castillo, such as a splash pad, band shell, enhanced play area or community-maintained garden.

OS1.2 Connect Parque Castillo to the District del Sol commercial area with a plaza, fountain or seating space accessible to adults and seniors. Consider dedicated space for food carts or a concession stand to reinforce a commercial/retail presence along Cesar Chavez Street.

OS1.3 Coordinate the planning and design of improvements to El Rio Vista Park and Parque Castillo to create a seamless park experience.

OS2. Reflect community values of safety, respect for the natural environment and celebration of cultural diversity in parks and public space design.

OS2.1 For all infrastructure improvements, engage community members with a public artist to facilitate a unique design that represents community character.

OS2.2 Plant and maintain native, bird- and butterfly-friendly plantings.

OS2.3 Improve safety through installation of pedestrianscale, energy efficient lighting that meets Leadership in Energy and Environmental Design (LEED) standards for reducing light pollution.

OS2.4 Design parks and public spaces according to Crime Prevention Through Environmental Design (CPTED) principles, and ensure connectedness with transportation corridors.



Lunning Wende Associates



Community Development

District del Sol should contain a range of housing and commercial types, sizes, ownership options, and construction styles to reflect the West Side's current development profile and the City of St. Paul's housing policy. All sites along Cesar Chavez and Robert streets should be assessed as to the viability of introducing mixed-use development. Development should take advantage of transit investment. Housing units should address the needs of seniors, families and individuals. Commercial space should be flexible to allow for a variety of uses, including public space. This is critical in a constantly changing market environment. All buildings should follow sustainable building programs, such as LEED NC 3, Minnesota Green Star or Green Communities. If applicable, a combination of systems should be used to ensure that both commercial and residential units incorporate sustainable building techniques. The goal is to build quality, sustainable homes and commercial spaces that will provide lasting value to the West Side. The community development objectives are:

- Incorporate a diversity of housing options along the District del Sol mixed-use corridor.
- Incorporate a variety of office/retail/event space within each development to maintain market flexibility and ensure active use of ground-floor space.
- Develop the commercial sites along Robert Street to reflect the future development of the street as a major multi-model transit corridor.

Community Development Objectives and Strategies

- CD1. Incorporate a diversity of housing options along the District del Sol mixed-use corridor.
 - CD1.1 Develop rental housing options appropriate to a commercial corridor, incorporating a variety of options accessible to all income levels.
 - CD1.2 Create ownership housing adjacent to the Robert Street east frontage road.
- CD2. Incorporate a variety of office/retail/event space within each development to maintain market flexibility and ensure active use of ground-floor space.
 - CD2.1 Develop mixed-use designs (including housing) for properties located on the south side of Cesar Chavez Street and Robert Street.

CD2.2 Provide a range of commercial uses to facilitate a diverse and sustainable mix of start-up businesses, new locations for local and regional chains, and expansion opportunities for existing businesses.



Lunning Wende Associates

CD2.3 Develop key underutilized parcels and analyze underutilized buildings for adaptive reuse within the Robert and Cesar Chavez node to provide a connection between the eastern and western nodes of District del Sol.

CD2.4 Incorporate public/community space into new development as to ensure active use of ground-floor space.

CD3. Develop the commercial sites along Robert Street to reflect the future development of the street as a major multi-model transit corridor, while respecting the historic building stock.

CD3.1 Develop commercial and/or mixed-use buildings with designs and uses that complement public and bicycle transportation along this transit corridor.

CD3.2 Invest in existing or historic building stock.

CD3.3 Engage a public artist to work with community members on a unique design, for any development project, that celebrates the community's character; incorporate the design into new developments.





Images by Lunning Wende Associates

Public Art

Public art is a valuable component of the West Side neighborhood and is particularly concentrated along the District del Sol commercial corridor. There are over 35 murals, sculptures and streetscape enhancements that resulted from professional artists working with community groups. "Music and Movies" in Parque Castillo, programming at the Paul and Sheila Wellstone Center, and the Cinco de Mayo Fiesta are important sources for a broadly-accessible cultural experience and forum for community-building. These attractions draw visitors and customers to the commercial area, while also representing the residents and community members of the neighborhood. Public art objectives are:

- Utilize public infrastructure to infuse visual arts into the daily life of the community.
- Provide broad-based access to the arts through cultural events in parks and public spaces.

Public Art Objectives and Strategies

- PA1. Utilize public infrastructure to infuse visual arts into the daily life of the community.
 - PA 1.1 Utilize gateways into District del Sol as opportunities for place-making public art.
 - PA 1.2 Ensure that new public art installations have a sustainable lifespan of 10 years or more by utilizing best practices, professional artists and high-quality materials suitable to Minnesota's climate; ensure that maintenance budgets for public art installations are funded.
 - PA 1.3 Create an asset management plan and funding strategy for the rehabilitation of existing, high-quality, place-making public art installations.



Lunning Wende Associates

- PA 1.4 Reflect new immigrant experience and culture in new public art installations.
- PA 1.5 Explore community engagement opportunities with artists as a component of all infrastructure improvements.
- PA2. Provide broad-based access to the arts through cultural events in parks and public spaces.
 - PA2.1 Create an "Adopt an Event" program in District Del Sol where area institutions, associations, organizations and business/residents groups host and organize an arts/culture event during the year.
 - PA2.2 Engage artists and musicians in an annual art and music festival at Parque Castillo to showcase local artistic talent.
 - PA2.3 Create a public education program (or school curriculum) that uses District del Sol's murals to tell the story of the neighborhood its history, cultural traditions and triumphs.
 - PA2.4 Reflect new immigrant experience and culture in new public art performances.



Lunning Wende Associates



Historic Preservation

In many ways, the history of District del Sol is the history of the West Side and the neighborhood's relationship to downtown, the rest of Saint Paul and the Mississippi River. Bringing to light the relationship between the natural and built environment can communicate what makes the corridor distinctive and foster a deeper personal and shared attachment to this place. The neighborhoods, dating back to the 1880's and 1890's, have traditionally supported the services located along the commercial and streetcar corridors (Robert Street) which served the middle-class as well as new immigrant communities. By the 1920's a large number of Latino residents had settled on the West Side, as the Jewish population of the West Side moved into the Highland Park neighborhood. To preserve this architectural and cultural history, the district's historic resources should be surveyed, designated, planned for and utilized. Historic Preservation objectives are:

- Work with a consortium of neighborhood organizations and individuals to address the design of infill construction within the established neighborhood character.
- Survey historic resources in District del Sol, including buildings, structures, artwork, and landscapes; pursue local and/or National designation of those resources meeting applicable criteria.
- Partner with the city, neighborhood organizations and private parties to support commercial and residential redevelopment that responds to the natural character and established development patterns of the district.
- Develop public educational programs on the historic relationships of District del Sol's natural landscape and built environment.

Historic Preservation Objectives and Strategies

- HP1. Work with a consortium of neighborhood organizations and individuals to address design of infill construction as it relates to the neighborhood character.
- HP2. Survey historic resources in District del Sol, including buildings, structures, artwork, and landscapes; pursue local and/or National designation of those resources meeting applicable criteria.
 - HP2.1 Utilize Saint Paul Historic Context Studies: 2001 Neighborhood Commercial Centers, 2001 Transportation Corridors, 2001 Religious Buildings and 2011 Neighborhoods at the Edge of the Walking City.
 - HP2.2 Conduct Phase I and II Cultural Resource Surveys of the district, to update the 1983 Historic Sites Survey.
 - HP2.3 Pursue local and/or National designation of historic resources meeting applicable criteria



Lunning Wende Associates

- HP2.4 Refine the District del Sol Design Guidelines to include any identified historic resources and the historic landscape.
- HP3. Partner with the city, neighborhood organizations and private parties to support commercial and residential redevelopment that responds to the natural character and established development patterns of the district.
 - HP3.1 Maintain and restore the historic fabric of existing commercial buildings, while celebrating the unique attributes of District del Sol's diverse culture.
 - HP3.2 Reinforce the historic pattern and scale of building facades along the commercial corridors in new construction.
 - HP3.3 Rehabilitate historic resources as a catalyst for additional development in adjacent areas.
 - HP3.4 Integrate historic resources into new development to strengthen a sense of place and provide a link between old and new.

- HP4. Develop public educational programs on the historic relationships between District del Sol's natural landscape and built environment.
 - HP4.1 Encourage an interpretative marker program with regard to the natural, cultural and developmental history of the neighborhood.
 - HP4.2 Work with local historians to conduct neighborhood history tours.



Lunning Wende Associates



Lunning Wende Associates

Natura	Natural Landscape, Water Resources and Energy Efficiency Strategies			
#	Strategy Summary	Participating Parties	Time Frame for Implementation	
NE1.1	Identify elements of the natural landscape that are unique to District del Sol; ensure that they are incorporated into new development	Public Works, Parks, WSCO, NeDA, Department of Safety and Inspections (via site plan review),	On-going	
NE1.2	Plan redevelopment along bluff edge in response to the natural topography and in such a way that the bluffs continue to be a defining feature	Department of Safety and Inspections (via site plan review), WSCO, NeDA	On-going	
NE2.1	Inventory and map existing street tree conditions and identify sites for new plantings	WSCO, Parks	Short-term	
NE2.2	Ensure adequate watering, fertilization and space of existing trees	Parks, WSCO, Private Property Owners	On-going	
NE2.3	Incorporate the City of Saint Paul's standard planting procedure for new street trees	Public Works, Parks	On-going	
NE3.1	Identify and map historic water courses	WSCO, Lower Mississippi Watershed District	Mid-term	
NE3.2	Research opportunities to daylight these water courses	WSCO, Lower Mississippi Watershed District	On-going	

Note: PED=Saint Paul Planning and Economic Development, DSI=Department of Safety and Inspections NeDA=Neighborhood Development Alliance, WSCO=West Side Community Organization

Short-term: 1 to 3 Years Mid-term; 3 to 7 Years Long-term; 7 to 15 Years

Natural	Natural Landscape, Water Resources and Energy Efficiency Strategies			
#	Strategy Summary	Participating Parties	Time Frame for Implementation	
NE4.1	Conduct structural stability assessment of the bluffs	Bluff Task Force	Short-term	
NE4.2	Identify causes of erosion	Bluff Task Force	Short-term	
NE4.3	Inventory plant and animal species	Parks, Bluff Task Force	Mid-term	
NE4.4	Work with bluff property owners to remove invasive plants and replant native species	WSCO, Bluff Task Force	On-going	
NE4.5	Research and explore strategies to improve bluff stability where needed.	WSCO, Bluff Task Force	On-going	
WR1.1	Recommend changes to standards for submittal to the Lower Mississippi Watershed District	WSCO	Short-term	
WR2.1	Prepare a hydrology study to map the watershed and determine stormwater volumes	Public Works, Lower Mississippi Watershed District	Short-term	
WR2.2	Evaluate potential to incorporate stormwater/surface water treatment into neighborhood parks or amenities	Public Works, Parks, WSCO	On-going	
WR3.1	Develop pilot projects emphasizing the "greening" of parking lots such as; installation of rain gardens, redesign of existing parking lots, and use of permeable paving	NeDA, WSCO, Public Works, Parks, Businesses	Short-term	

Note: PED=Saint Paul Planning and Economic Development, DSI=Department of Safety and Inspections NeDA=Neighborhood Development Alliance, WSCO=West Side Community Organization

Short-term: 1 to 3 Years Mid-term; 3 to 7 Years Long-term; 7 to 15 Years



Lunning Wende Associates

Natural	Natural Landscape, Water Resources and Energy Efficiency Strategies			
#	Strategy Summary	Participating Parties	Time Frame for Implementation	
E1.1	Conduct a basic energy audit for commercial and residential structures in the District	NEC, Energy Smart, Energy Cents	Short-term	
E1.2	Plot energy information in energy modeling software to serve as a baseline metric	NEC	Short-term	
E1.3	Involve Energy Smart and other programs in audits of commercial buildings	Energy Smart, Others	Short-term	
E1.4	Involve Neighborhood Energy Connection and other programs in audits of residential buildings	NEC, Others	Short-term	
E2.1	Conduct structural and roof condition surveys to assess a building's capacity to support additional rooftop loading	Private Property Owners	On-going	
E2.2	Contract with a solar supplier for a solar assessment	WSCO, NeDA	On-going	
E3.1	Provide resources to residents and businesses on energy loans and rebates	U.S. Department of Energy, Minnesota Chamber of Commerce, Xcel Energy	On-going	
E4.1	Educate residents and business owners on energy consumption	WSCO, NeDA, NEC, Energy Smart, Energy Cents	On-going	

Note: PED=Saint Paul Planning and Economic Development, DSI=Department of Safety and Inspections NeDA=Neighborhood Development Alliance, WSCO=West Side Community Organization

Short-term: 1 to 3 Years Mid-term; 3 to 7 Years Long-term; 7 to 15 Years

Land (Land Use Strategies			
#	Strategy Summary	Participating Parties	Time Frame for Implementation	
LU1.1	Encourage better utilization of land through a mix of uses, particularly near transit stops	PED, NeDA, Private Developers, WSCO	On-going	
LU1.2	Concentrate businesses that provide goods and services to residents at the three commercial nodes	NeDA, Private Developers, WSCO	On-going	
LU1.3	Identify opportunity sites that could be assembled for redevelopment projects	PED, NeDA, WSCO	Short-term	
LU1.4	Create a site assembly program to provide parcels of sufficient size to develop the types of projects identified in this plan	PED or HRA	Short-term	
LU1.5	Encourage mixed-use redevelopment of properties on opportunity sites on Cesar Chavez and Robert streets, including housing, civic institutions, and destination businesses, including commercial offices	PED, NeDA, WSCO	On-going	
LU1.6	Encourage multi-story building heights with multi-uses throughout District del Sol	PED, WSCO, NeDA	On-going	
LU2.1	Incorporate historic resources into new developments	PED, Private Developers, NeDA, WSCO	On-going	
LU2.2	Conduct a condition survey of buildings on Cesar Chavez and Robert streets	NeDA, WSCO	Short-term	
LU2.3	Realize the full economic potential of historic resources	PED, NeDA, WSCO	On-going	

Note: PED=Saint Paul Planning and Economic Development, DSI=Department of Safety and Inspections NeDA=Neighborhood Development Alliance, WSCO=West Side Community Organization

Short-term: 1 to 3 Years Mid-term; 3 to 7 Years Long-term; 7 to 15 Years

Commo	Commercial Vitality Strategies			
#	Strategy Summary	Participating Parties	Time Frame for Implementation	
CV1.1	Continue facade improvement program, targeting destination, commercial and institutional uses; if possible, concentrate loans within single blocks to achieve a greater aesthetic and economic impact	PED, NeDA	On-going	
CV1.2	Create programs to decrease business operating costs through energy efficiency improvements, stormwater management practices and wastewater reduction implementation	NeDA, Minnesota Chamber of Commerce, Saint Paul Port Authority, Lower Mississippi Watershed District	On-going	
CV1.3	Continue and expand the District del Sol Buy Local program to encourage business and consumer support of local businesses	NeDA, WSCO	On-going	
CV2.1	Attract businesses that will increase the diversity of neighborhood services available to neighborhood residents	NeDA, WSCO, PED	On-going	
CV2.2	Facilitate increased access to affordable food that responds to the preferences of the neighborhood's diverse residents	NeDA, WSCO, Youth Farm and Market Project, Local Businesses	On-going	
CV3.1	Connect business owners with existing programs and partners that offer building and storefront improvement financing, energy efficiency programs and technical assistance	NeDA, WSCO, MEDA, NDC, MCCD, PED, Saint Paul Chamber of Commerce	On-going	
CV3.2	Ensure that the business retention and improvement programs previously provided by the Riverview Economic Development Association continue under the Neighborhood Development Alliance	NeDA, WSCO	On-going	

Note: PED=Saint Paul Planning and Economic Development, DSI=Department of Safety and Inspections NeDA=Neighborhood Development Alliance, WSCO=West Side Community Organization

Short-term: 1 to 3 Years Mid-term; 3 to 7 Years Long-term; 7 to 15 Years



Lunning Wende Associates

Comme	Commercial Vitality Strategies				
#	Strategy Summary	Participating Parties	Time Frame for Implementation		
CV4.1	Promote District del Sol through a clear and visible branding strategy	NeDA, WSCO	On-going		
CV4.2	Maintain signage to identify District del Sol	NeDA	On-going		
CV4.2.1	Refresh and expand the gateway installations in the western node (Wabasha/Cesar Chavez intersection) and at the Girl Scouts Bridge, and create new installations at the central (Robert/Cesar Chavez intersection) and eastern (Ada/Cesar Chavez intersection) nodes of the District	NeDA, WSCO	Short-term		
CV4.3	Continue implementation of the District del Sol paint program and encourage utilization of vibrant colors that reinforce the District del Sol brand	NeDA, WSCO	On-going		
CV4.4	Explore updating the District del Sol brand to incorporate new businesses	NeDA, WSCO	Short-term		
CV4.5	Co-market and co-brand with partners such as Smith Avenue, other neighborhood organizations, media outlets and "Visit Saint Paul"	NeDA, Smith Avenue Businesses, WSCO	On-going		

Note: PED=Saint Paul Planning and Economic Development, DSI=Department of Safety and Inspections NeDA=Neighborhood Development Alliance, WSCO=West Side Community Organization

Short-term: 1 to 3 Years Mid-term; 3 to 7 Years Long-term; 7 to 15 Years



Lunning Wende Associates

Public	Public Realm and Transportation Strategies			
#	Strategy Summary	Participating Parties	Time Frame for Implementation	
PR1.1	Enhance the pedestrian bridge on Robert north of Cesar Chavez and the George Street bridge over Robert Street to create welcoming gateways	Public Works, WSCO	Long-term	
PR1.2	Improve and strengthen pedestrian connections to the neighborhoods	WSCO, Public Works	On-going	
PR2.1	Identify spaces that can be developed as plaza areas along Cesar Chavez	NeDA, WSCO	Short-term	
PR2.2	Consider new street design for Cesar Chavez Street that widens the pedestrian zone and eliminates the center turn lane where possible	Public Works, Parks, NeDA, WSCO	Short-term	
PR2.3	Incorporate public plaza areas into the redevelopment sites on the south side of Cesar Chavez Street	Public Works, Parks, NeDA, Private Developers	Mid-term	
PR3.1	Develop a program to work with business owners and private properties to encourage incorporation of plantings and/or public art	WSCO, NeDA	On-going	

Note: PED=Saint Paul Planning and Economic Development, DSI=Department of Safety and Inspections NeDA=Neighborhood Development Alliance, WSCO=West Side Community Organization

Short-term: 1 to 3 Years Mid-term; 3 to 7 Years Long-term; 7 to 15 Years

Public	Public Realm and Transportation Strategies			
#	Strategy Summary	Participating Parties	Time Frame for Implementation	
T1.1	Consider and test viability of converting the northbound and southbound Robert Street frontage roads, between Cesar Chavez and George to pedestrian walkways	Public Works, NeDA, WSCO	Long-term	
T1.2	Develop pedestrian plazas at the top and bottom of the pedestrian walkways - on the northeast and northwest corners of Robert/George intersection and the south east and southwest corners of the Robert/Cesar Chavez intersection	Public Works, NeDA, WSCO	Long-term	
T2.1	Develop a northbound Bus Rapid Transit (BRT) station and a southbound BRT station at the intersection of Robert/Cesar Chavez	Public Works, Metropolitan Council, Ramsey County	Long-term	
T2.2	Integrate the two BRT stations with adjacent land use	PED, Public Works, Metropolitan Council, Ramsey County	Long-term	
T3.1	Streets will continue to be designed utilizing current "Urban State Design Standards" as stated in the City's Comprehensive Plan	Public Works	Long-term	
T3.2	Explore and test with local businesses, the relocation of on-street parking and, if successful, seek funding to widen the boulevard to utilize this area for pedestrian and greening purposes	City and Businesses	Long-term	

Note: PED=Saint Paul Planning and Economic Development, DSI=Department of Safety and Inspections NeDA=Neighborhood Development Alliance, WSCO=West Side Community Organization

Short-term: 1 to 3 Years Mid-term; 3 to 7 Years Long-term; 7 to 15 Years



Lunning Wende Associates

Public	Public Realm and Transportation Strategies			
#	Strategy Summary	Participating Parties	Time Frame for Implementation	
T4.1	Encourage owners of parking lots to develop and implement a shared parking policy for the District	NeDA, WSCO, Businesses, PED	On-going	
T4.2	Promote timed parking limits along Cesar Chavez	Businesses, Public Works, NeDA, WSCO	Long-term	
T5.1	Complete the bicycle system of on-street bike lanes throughout the District	NeDA, Neighborhood House, WSCO, Public Works	Long-term	
T5.2	Encourage business owners to install bike racks, subject to review, approval and permit by the Department of Public Works	Public Works, NeDA, Neighborhood House, WSCO, Saint Paul Smart Trips	On-going	
T5.3	Encourage business owners to have City of Saint Paul bike maps available for distribution to customers	NeDA, WSCO, Saint Paul Smart Trips	On-going	

Note: PED=Saint Paul Planning and Economic Development, DSI=Department of Safety and Inspections NeDA=Neighborhood Development Alliance, WSCO=West Side Community Organization

Short-term: 1 to 3 Years Mid-term; 3 to 7 Years Long-term; 7 to 15 Years

Open S	Open Space Strategies			
#	Strategy Summary	Participating Parties	Time Frame for Implementation	
OS1.1	Provide additional recreation facilities at Parque Castillo, such as splash pad, band shell, enhanced play area or community-maintained garden	Parks, WSCO	Short-term	
OS1.2	Connect Parque Castillo to the District del Sol commercial area with a plaza, fountain, or accessible seating space. Consider dedicated space for food carts or a concession stand to reinforce a commercial/retail presence along Cesar Chavez Street	NeDA, Parks, WSCO	Short-term	
OS1.3	Coordinate the planning and design of improvements to El Rio Vista Park and Parque Castillo to create a seamless park experience	Neighborhood House, Parks, WSCO	Short-term	
OS2.1	For all infrastructure improvements, engage community members with a public artist to facilitate a unique design that represents community character	Parks, WSCO, Neighborhood House, Youth Farm and Market Project	On-going	
OS2.2	Plant and maintain native, bird- and butterfly-friendly plantings	Garden Clubs, Parks, Businesses	On-going	
OS2.3	Improve safety through installation of pedestrian-scale, energy efficient lighting that meets Leadership in Energy and Environmental Design (LEED) standards for reducing light pollution	Parks, Businesses, PED	On-going	
OS2.4	Design parks and public spaces according to Crime Prevention Through Environmental Design (CPTED) principals, and ensure connectedness with transportation corridors	Parks, Businesses, PED	On-going	

Note: PED=Saint Paul Planning and Economic Development, DSI=Department of Safety and Inspections NeDA=Neighborhood Development Alliance, WSCO=West Side Community Organization

Short-term: 1 to 3 Years Mid-term; 3 to 7 Years Long-term; 7 to 15 Years

Comm	Community Development Strategies			
#	Strategy Summary	Participating Parties	Time Frame for Implementation	
CD1.1	Develop rental housing options to a commercial corridor, incorporating a variety of options accessible to all income levels	NeDA, Non-Profit and Private Developers, PED/ HRA	On-going	
CD1.2	Create ownership housing adjacent to Robert Street east frontage road	NeDA, Non-profit and Private Developers, PED/ HRA	Mid-term	
CD2.1	Develop mixed-use designs (including housing) for properties located on the south side of Cesar Chavez Street and Robert Street	NeDA, Non-profit and Private Developers, PED/ HRA	Short-term	
CD2.2	Provide a range commercial uses to facilitate a diverse and sustainable mix of start-up businesses,new locations for local and regional chains, and expansion opportunities for existing businesses	PED, WSCO, NeDA, Non-Profit and Private Developers	On-going	
CD2.3	Develop key underutilized parcels within the Robert and Cesar Chavez node to provide a connection between the eastern and western nodes of District del Sol	NeDA, Non-profit and Private Developers, PED/ HRA	Short-term	
CD2.4	Incorporate public/community space into new development as a strategy to insure an active use of ground floor space	NeDA, Non-profit and Private Developers, PED/ HRA	Short-term	
CD3.1	Develop commercial and/or mixed-use buildings with designs and uses that complement public and bicycle transportation along this transit corridor	NeDA, Non-profit and Private Developers, PED/ HRA	Short-term	
CD3.2	Invest in existing or historic building stock	NeDA, Non-profit and Private developers	On-going	
CD3.3	Engage a public artist to work with community members on a unique design, for any development project, that celebrates the community's character; incorporate the design into new developments	WSCO, Youth Farm and Market Project, Neighborhood House	On-going	

Note: PED=Saint Paul Planning and Economic Development, DSI=Department of Safety and Inspections NeDA=Neighborhood Development Alliance, WSCO=West Side Community Organization

Short-term: 1 to 3 Years Mid-term; 3 to 7 Years Long-term; 7 to 15 Years

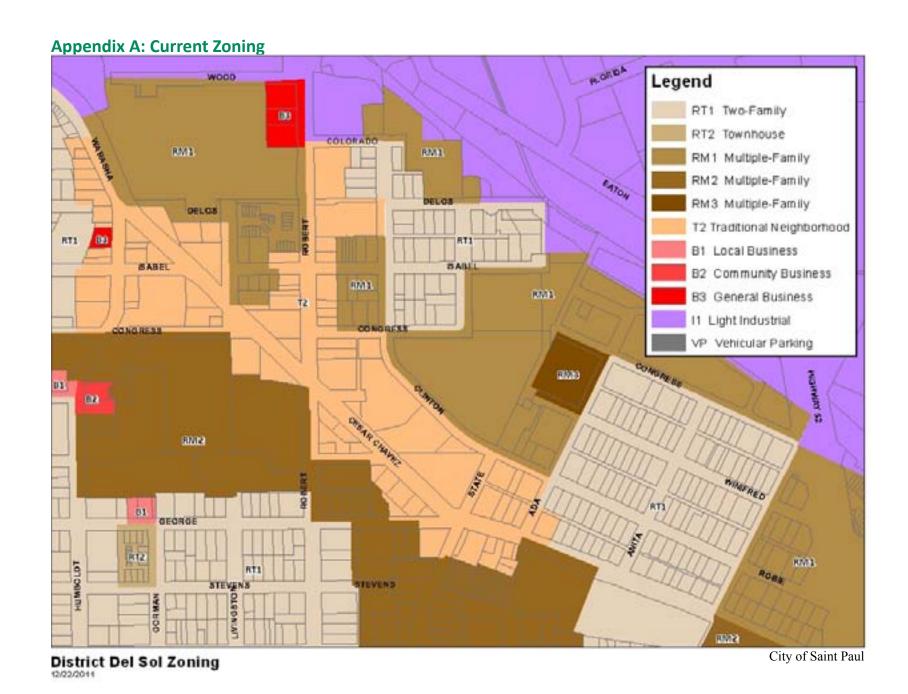
Public	Public Art Strategies				
#	Strategy Summary	Participating Parties	Time Frame for Implementation		
PA1.1	Utilize gateways into District del Sol as opportunities for place-making public art	WSCO, NeDA	On-going		
PA1.2	Ensure that new public art installations have a sustainable lifespan of 10 years or more by utilizing best practices, professional artists and high-quality materials suitable to Minnesota's climate; ensure that maintenance budgets for public art installations are funded	WSCO, Public Works, Parks	On-going		
PA1.3	Create an asset management plan and funding strategy for the rehabilitation of existing, high-quality, placemaking public art installations	WSCO, Public Works, Parks	On-going		
PA1.4	Engage new immigrant culture in public art installations	WSCO, NeDA	On-going		
PA1.5	Explore community engagement opportunities with artists as a component of all major infrastructure improvements	Public Works, Parks, NeDA	On-going		
PA2.1	Create an "Adopt an Event" program in District del Sol where area institutions, associations, organizations and business/resident groups host and organize an arts/cultural event during the year	NeDA, WSCO	On-going		
PA2.2	Engage artists and musicians in an annual art and music festival at Parque Castillo to showcase local talent	NeDA, WSCO	On-going		
PA2.3	Create a public education program that uses District del Sol's murals to tell the story of the neighborhood - its history, cultural traditions and triumphs	West Side Schools, NeDA, WSCO, After School Programs	On-going		
PA2.4	Engage new immigrant culture in public art performances	WSCO, NeDA	On-going		

Note: PED=Saint Paul Planning and Economic Development, DSI=Department of Safety and Inspections
NeDA=Neighborhood Development Alliance, WSCO=West Side Community Organization
Short-term: 1 to 3 Years Mid-term; 3 to 7 Years Long-term; 7 to 15 Years

Histori	Historic Preservation Strategies				
#	Strategy Summary	Participating Parties	Time Frame for Implementation		
HP1.1	Address design of infill construction as it relates to the neighborhood character	WSCO, Historic Saint Paul	Short-term		
HP2.1	Utilize Saint Paul Historic Context Studies: 2001 Neighborhood Commercial Centers, 2001 Transportation Corridors, 2001 Religious Buildings and 2011 Neighborhoods at the Edge of the Walking City.	WSCO, NeDA	Short-term		
HP2.2	Conduct Phase I and II Cultural Resource Surveys of the district, to update the 1983 Historic Sites Survey.	WSCO, Ramsey County, HPC	Short-term		
HP2.3	Pursue local and/or National designation of historic resources meeting the applicable criteria.	WSCO, Historic Saint Paul, NeDA, HPC	Short-term		
HP2.4	Refine District del Sol guidelines to include any identified historic resources and the historic landscape	WSCO, NeDA, PED	Short-term		
HP3.1	Maintain and restore the historic fabric of existing commercial buildings, while celebrating the unique attributes of District del Sol's diverse cultures	WSCO, NeDA, Historic St. Paul	On-going		
HP3.2	Reinforce the historic pattern and scale of building facades along the commercial corridors in new construction	WSCO, NeDA, Historic St. Paul	On-going		
HP3.3	Rehabilitate historic resources as a catalyst for additional development in adjacent areas.	WSCO, NeDA, Developers	On-going		
HP3.4	Integrate historic resources to strengthen a sense of place and provide a link between old and new	WSCO	On-going		
HP4.1	Encourage an interpretive marker program with regard to the natural, cultural and developmental history of the neighborhood	WSCO	On-going		

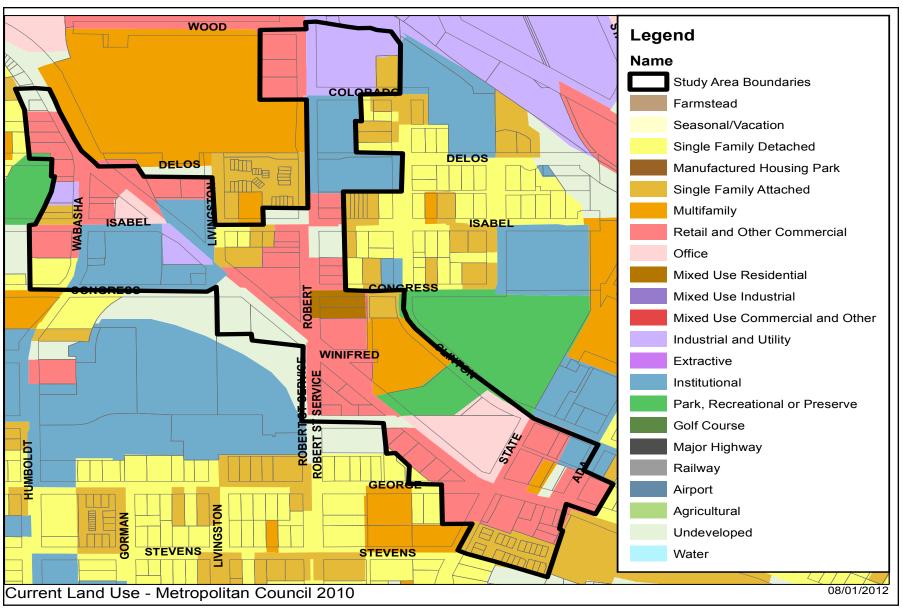
Note: PED=Saint Paul Planning and Economic Development, DSI=Department of Safety and Inspections NeDA=Neighborhood Development Alliance, WSCO=West Side Community Organization

Short-term: 1 to 3 Years Mid-term; 3 to 7 Years Long-term; 7 to 15 Years



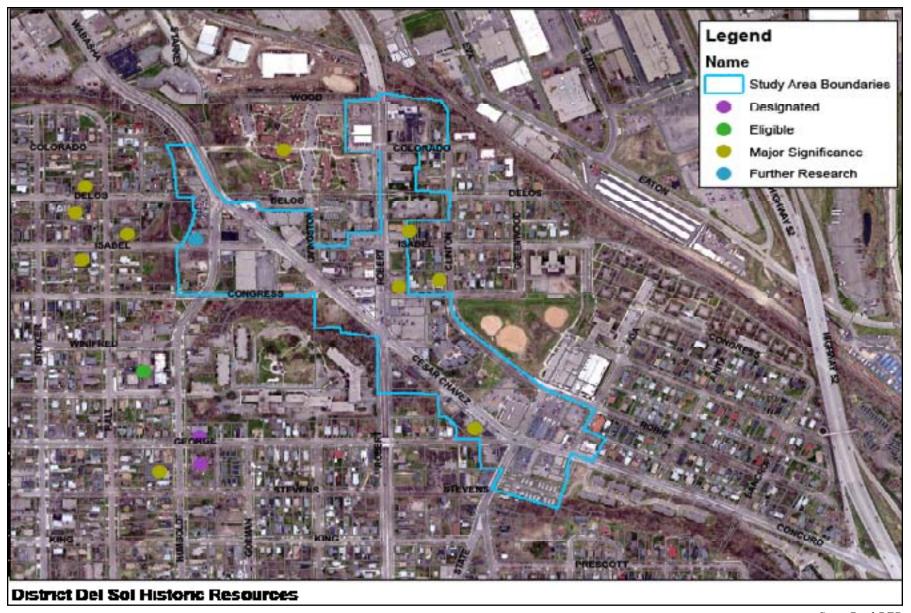
District del Sol

Appendix B: Land Use



Saint Paul PED

Appendix C: HIstoric Resources



Saint Paul PED