<u>Exhibit A</u>

Ordinance Permit 20220010215

Exhibit H

Form of Public Infrastructure Conveyance

PUBLIC INFRASTRUCTURE CONVEYANCE

ORDINANCE PERMIT #20230010215

This Public Infrastructure Conveyance Agreement ("<u>Agreement</u>") is made and entered into effective _February 3, 2022, by and between PROJECT PAUL, LLC, a Delaware limited liability company ("<u>Developer</u>"), and CITY OF SAINT PAUL, MINNESOTA, a municipal corporation existing under the laws of the State of Minnesota ("<u>City</u>").

NOW, THEREFORE, in consideration of the mutual obligations of the parties hereto, each of them does hereby covenant and agree as follows:

1. <u>Notification</u>. The Developer has delivered to the City a duly executed Certificate of Completion and, thereafter, the City has determined that the applicable components of the Public Infrastructure as described in <u>Exhibit A</u> hereto (the "<u>Infrastructure</u>") appear to have been constructed in accordance with the approved plans and specifications and the preliminary and final plat and has so notified the Developer in writing. As a result, via this Agreement, the Developer is conveying the Property to the City in accordance with the Site Improvement Performance Agreement, dated December 19, 2019. The acceptance of the Infrastructure does not take effect until the Saint Paul City Council accepts the Infrastructure via Resolution.

2. <u>Representations</u>. The Developer hereby represents, certifies, and promises to the City the following:

- (a) With respect to the Property, Developer has complied with the provision of the Redevelopment Agreement, dated December 19, 2019, including that the Property conveyed to the City in this Agreement is completely constructed, constructed in compliance with all applicable Standards as described in the St. Paul Department of Public Works' Construction of Infrastructure by Private Developers Policy, is free of defects, and is free and clear of any encumbrances or liens.
- (b) A final walk-through inspection with appropriate City staff has been completed and any required corrective work (written punch list) determined through said walk-through or as determined under the normal and ordinary course of on-site observations by City staff or those hired by the City to complete such observations, has been completed.
- (c) The following documents respecting the Property are complete, accurate, and have been filed with the appropriate department(s) of the City of Saint Paul:
 - (i) Original, reproducible As-Built Plans acceptable to the Department of Public Works, City of Saint Paul are on file with said Department.
 - (ii) Certificate of Completion signed by Engineer of Record who is a licensed Professional Engineer with the State of Minnesota per Minnesota State Statute 326.

- (iii) For sewer systems, video records of televised inspections of sewer mains have been submitted by permittee and approved by Sewer Utility staff.
- (iv) For sewer systems, sewer connection permit information on file with Public Works.
- (v) Operation and Maintenance plans.
- (vi) All other permit requirements as set forth in the Ford site ordinance permit policy.
- (d) Developer has undertaken any and all necessary actions to assign warranties it owns or possesses on or with the Property to the City.
- (e) Developer will duly execute and deliver any other documents as may be reasonably and customarily required in connection with the transfer of the Property to the City.

3. <u>Conveyance</u>. The Developer hereby dedicates, conveys and assigns in good title to the City of Saint Paul, together with all hereditaments and appurtenances all rights, entitlements, benefits, permits, approvals, and licenses that pertain to, with, or in the Property in its entirety, without reservation or exception, together with all warrantees, free and clear of any mortgage, pledge, hypothecation, encumbrance, lease, license, lien or others security interest. If necessary, Developer shall execute a recordable Warranty Deed to be recorded with the Ramsey County Registrar's Office.

IN WITNESS WHEREOF, the City and Developer have caused this Agreement to be duly executed in their names and on their behalf, all on or as of the date first above written.

PROJECT PAUL, LLC, a Delaware limited liability company

By: Ryan Companies US, Inc., a Minnesota corporation, its Sole Member

MICHALSU Name:

STATE OF NUMPESOTA COUNTY OF Hennepin) ss.

The foregoing instrument, was acknowledged before me this day of <u>OCTO bev</u>, 2023, by <u>MILLEN MERICE</u> of Ryan Companies US, Inc., a Minnesota corporation, the Sole Member of Project Paul, LLC, a Delaware limited liability company, on behalf of the limited liability company.

Notary Public

Notary Fublic

[Exhibit N to Site Improvement Performance Agreement (I

CHERYL R. SCHMITT Notary Public-Minnesota My Commission Expires Jan 31, 2026

4823-2234-0252\9

<u>Exhibit G</u>

Form of Completion Certificate



CITY OF SAINT PAUL DEPARTMENT OF PUBLIC WORKS Certificate of Compliance

I hereby certify that work completed under this Ordinance Permit and materials provided for installation conform to the appropriate specifications and provisions of and the Department of Public Works, City of Saint Paul, Minnesota, Standard Supplemental Specifications for Construction of Public Infrastructure by Private Developers Policy, as amended, and that I am a duly Licensed Professional Engineer under the laws of the State of Minnesota.

 Concrete Sidewalks and Bituminous Bike Paths

 Project Description

 20230010215

 Permit Number

 Jan Menhan

 44614

 12/07/2023

 (Signature and License No.)

 Date

 Kimley-Horn and Associates Inc.

 Organization (Print)

1/2012

SAINT PAUL	
~~~~	
The Most Livable	

CITY OF ST PAUL Department of Public Works 25 West 4th Street 1500 City Hall Annex Saint Paul, MN 55102

# ORDINANCE PERMIT

OFFICE USE ONLY

Application Date SPR File #____ Permit No.

Application No.

Type of Permit (select one only):

□Base Roadway

□Bridge □Retaining Wall Roadway SidewalksRoadway TrafficSanitary Drop Shaft

□ Sanitary Sewer Collection System □ Storm Sewer Collection System □ Storm Sewer Treatment System

Phase:	Location (Street On, From/To	Location (Street On, From/To, and Adjacent Lots/Blocks):			
<b>Description of Work:</b> [Include the incorporated by reference.]	he description provided in the per	rmit application and all subsequent amen	dments or revisions, which are hereby		
Applicant Contact Person:	Contact Person Title:	Contact Person Telephone:	Contact Person Email:		
rippireune contact i croom					
Bond Co.:		Bond Amount:	Bond No.:		
Insurance Co.:		Insurance Certificate No.:	Insurance Certificate No.:		
Permit Conditions:					

This permit is issued with the stipulation that the work of the permittee and related agents, employees and contractors shall conform in all respects to the Redevelopment Agreement (including all Legal Requirements as defined by Article 1), the City of Saint Paul Department of Public Works Ordinance Permit Process Document, and the Department of Public Works List of Applicable Standards & Specifications. The permit shall be available for display at the site referred to herein and shown to any Police Officer or Inspector upon demand and does not authorize or allow for interference with the work of any Contract made or to be made with the City of Saint Paul.

# THIS PERMIT MAY BE REVOKED AT ANY TIME BY THE DIRECTOR OF PUBLIC WORKS

A PERMIT FOR THE ABOVE DESCRIBED CONSTRUCTION IS AUTHORIZED BY:				
<u>David Kuebler</u> Signature	Title	Date		
Printed Name				

## PERMIT NUMBER_____

## ITEMS TO BE COMPLETED PRIOR TO ACCEPTANCE OF INFRASTRUCTURE AND RELEASE OF PERMIT

Prior to acceptance of any infrastructure and release of City permits, the following items must be completed to the satisfaction of the City:

X Corrective (punch list) work completed;

I Original reproducible CAD and PDF as-built plans, signed by the Engineer of Record, provided to Public Works; Submittal of final copies of Metropolitan Council Environmental Services and MN Pollution Control Agency Permits (Sewer Extension, SAC Determination, etc.);

x Full compliance with project Quality Management Plan or other document(s) governing quality management and quality assurance;

Documentation of compliance with all applicable City and non-City permit requirements, including, but not limited to: City Public Works Right-of-Way Office, Minnesota Pollution Control Agency, Capitol Region Watershed District, and National Pollution Discharge Elimination System permit requirements;

☑ Documentation of roadway materials at compaction of grading and base, plant mix design report, strength;

NA D Video of all sanitary sewer mains and laterals, storm sewer mains and laterals, and any structural BMP's (pipe galleries, draintile, sediment control structures, weir structures, etc.) installed under any permit, provided to the Public Works Sewer Division;

NA D Sewer Permit drawings for paving connections or stubs installed to service vertical development provided to Public Works, in addition to Private Service Lateral Permit Drawings;

NA Documentation of Public Works notified for signal and lighting inspection of pole field layouts (staking), conduits and foundations installed, poles and wiring installed, and head positioning and phasing/detection verification (signals only);

NA For infrastructure within parks: Documentation that Parks Department has been notified of completion status;

X All applicable operation and maintenance manuals provided to Public Works; and

☑ Certificate of Compliance signed and submitted to City by Engineer of Record.

RELEASE OF PERMIT:			
Permit No	Council Res. No		Permit Date
Release Authorized by		Title	

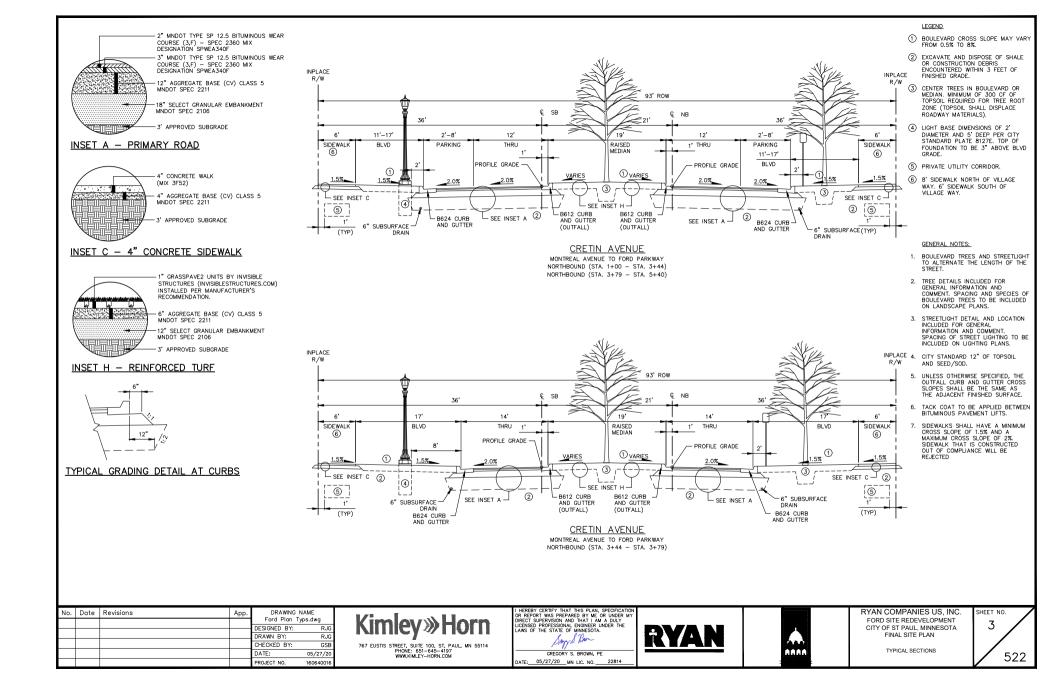
together with the concepts and designs presented herein, as an instrument of service, is intended only for the specific purpose and client

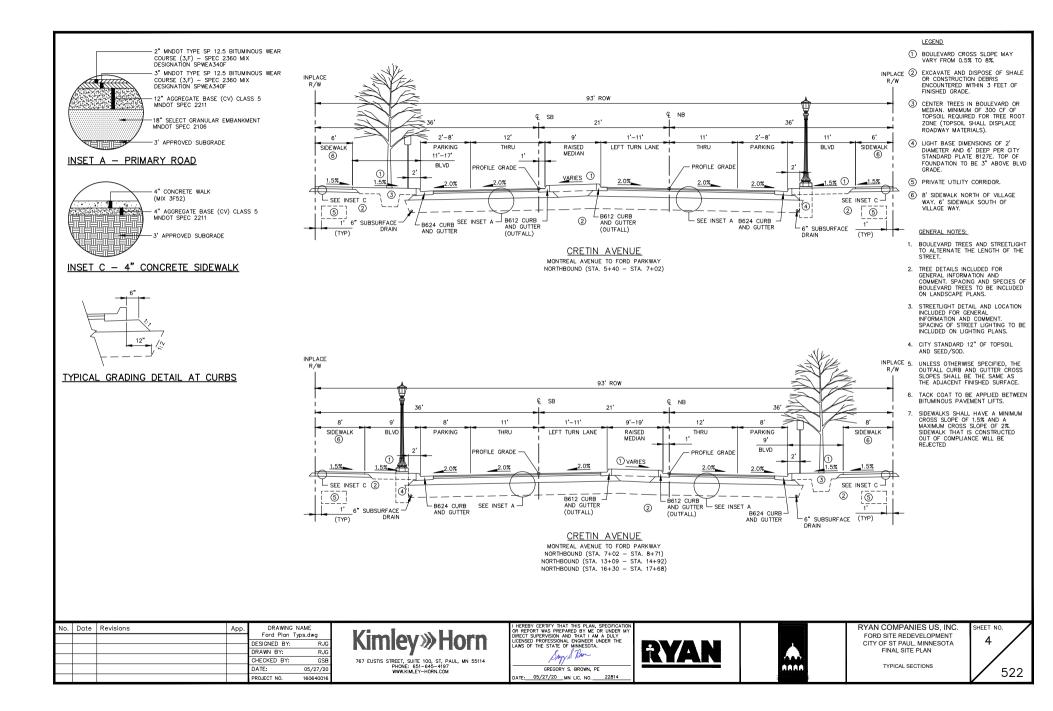


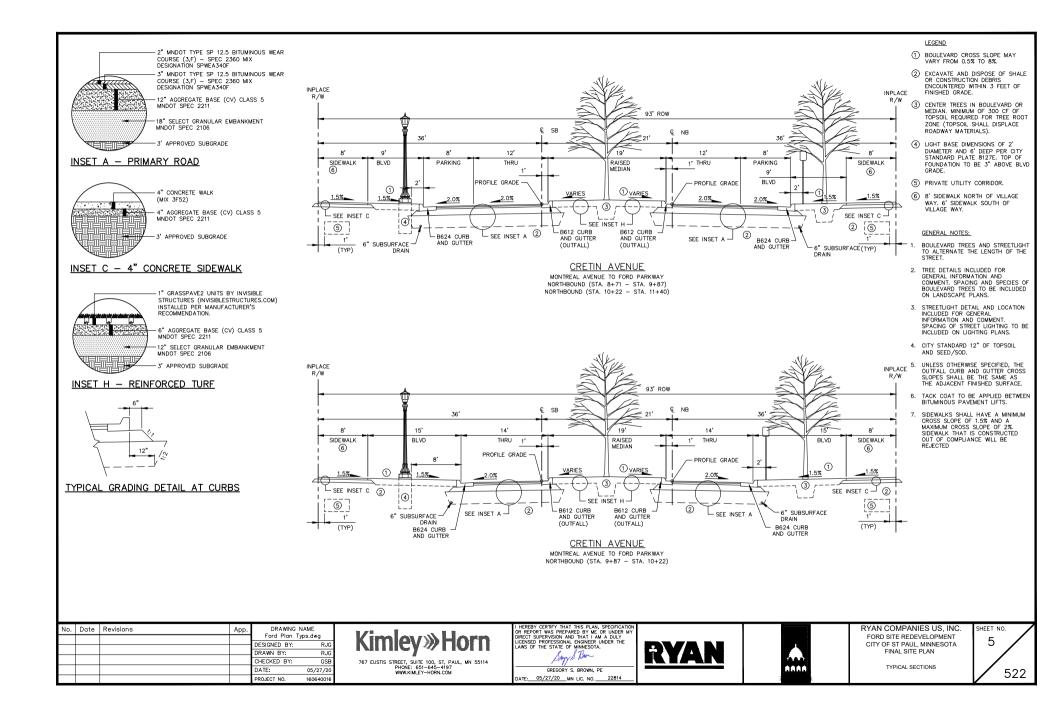
to Kimley-Horn and Associates,

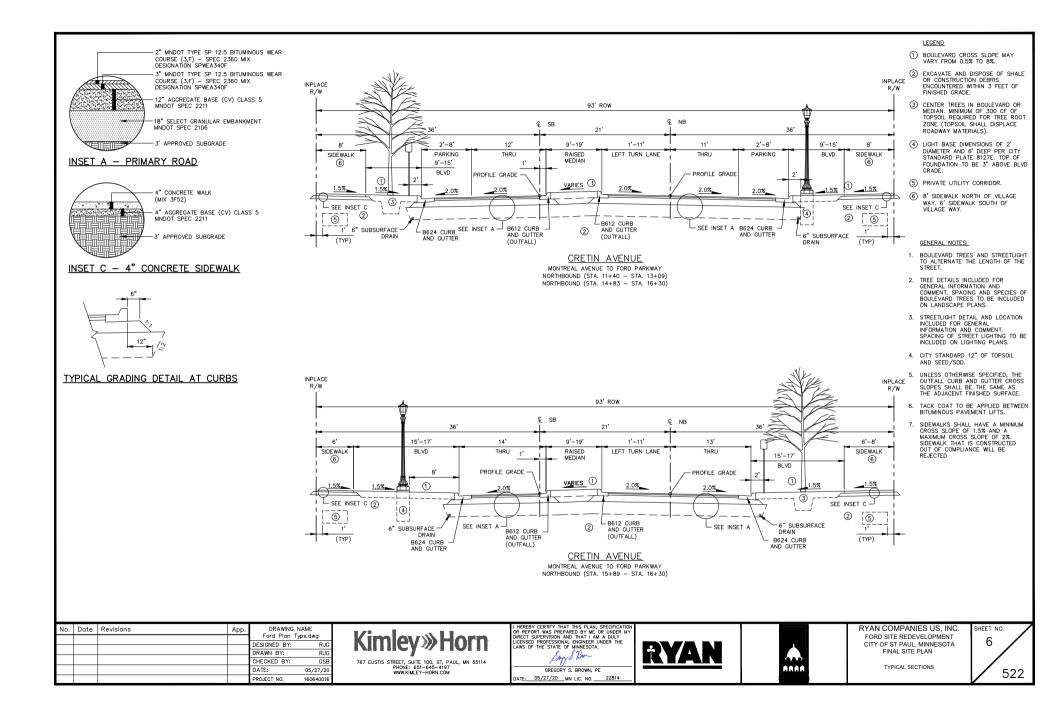
and adaptation by Kimley-Horn and Associates,

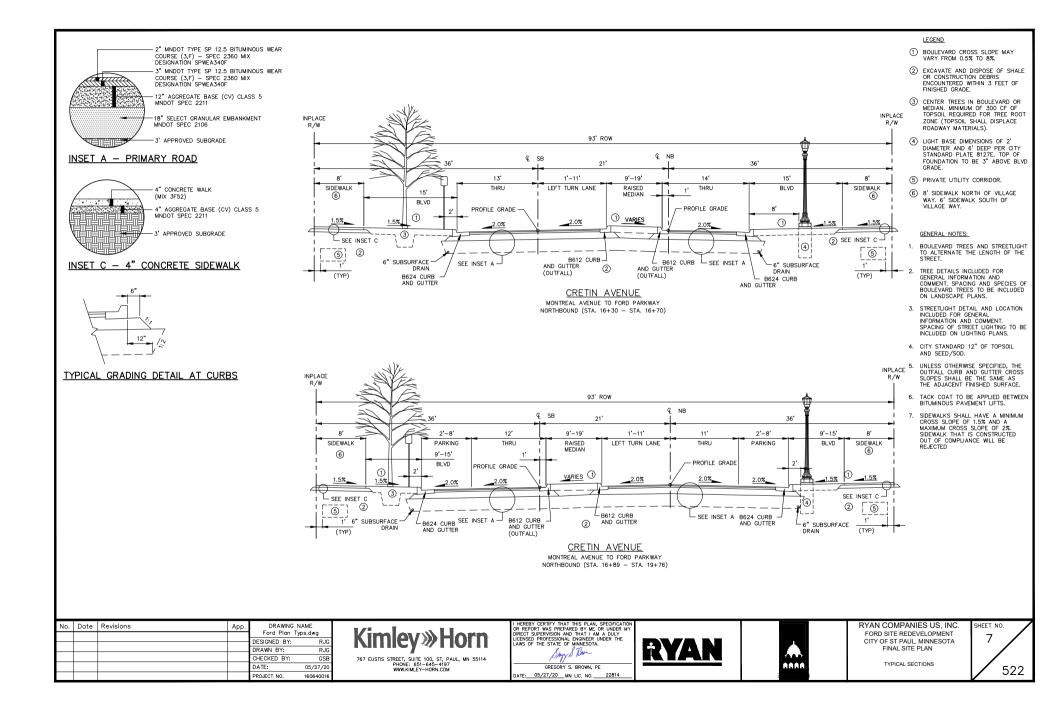


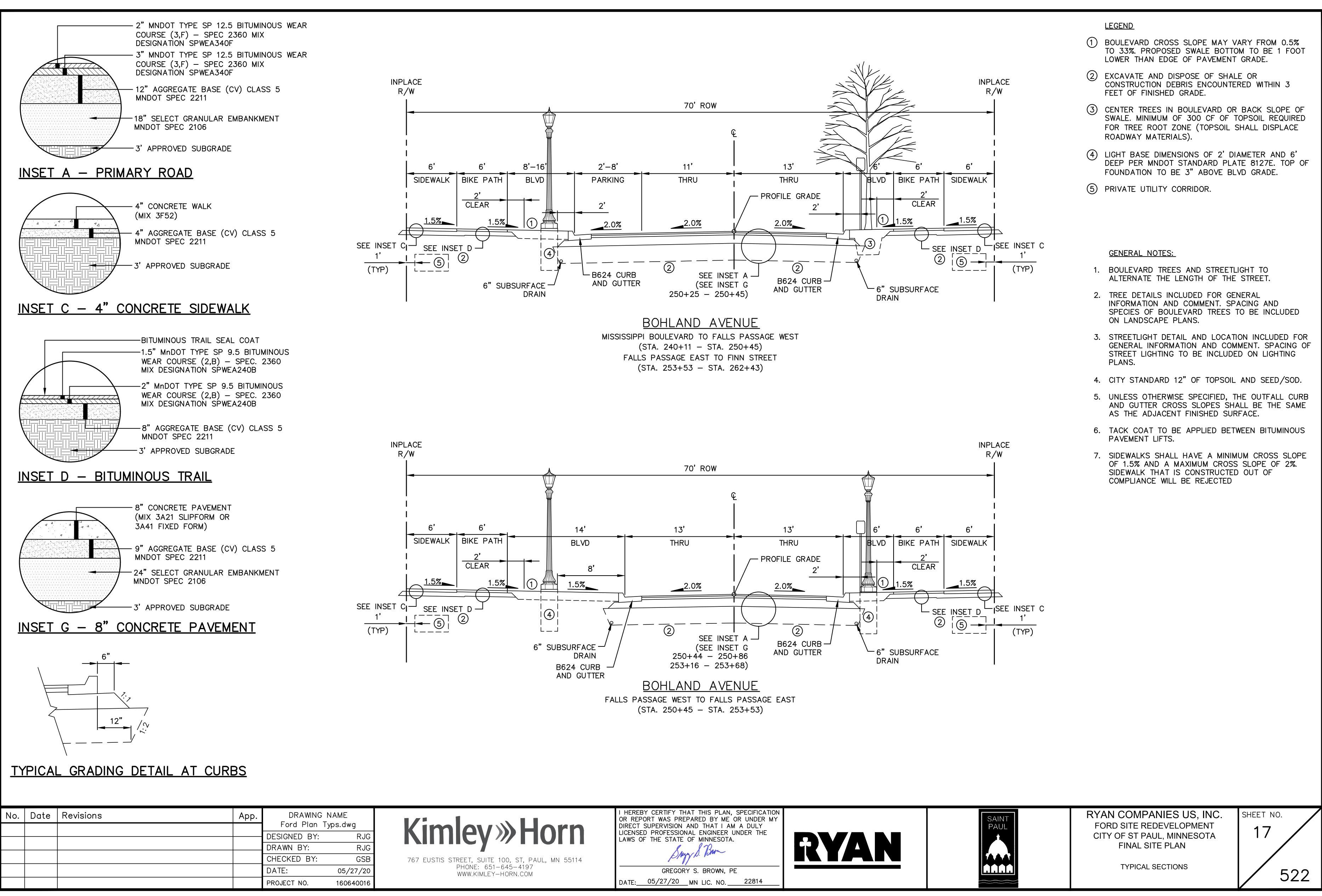


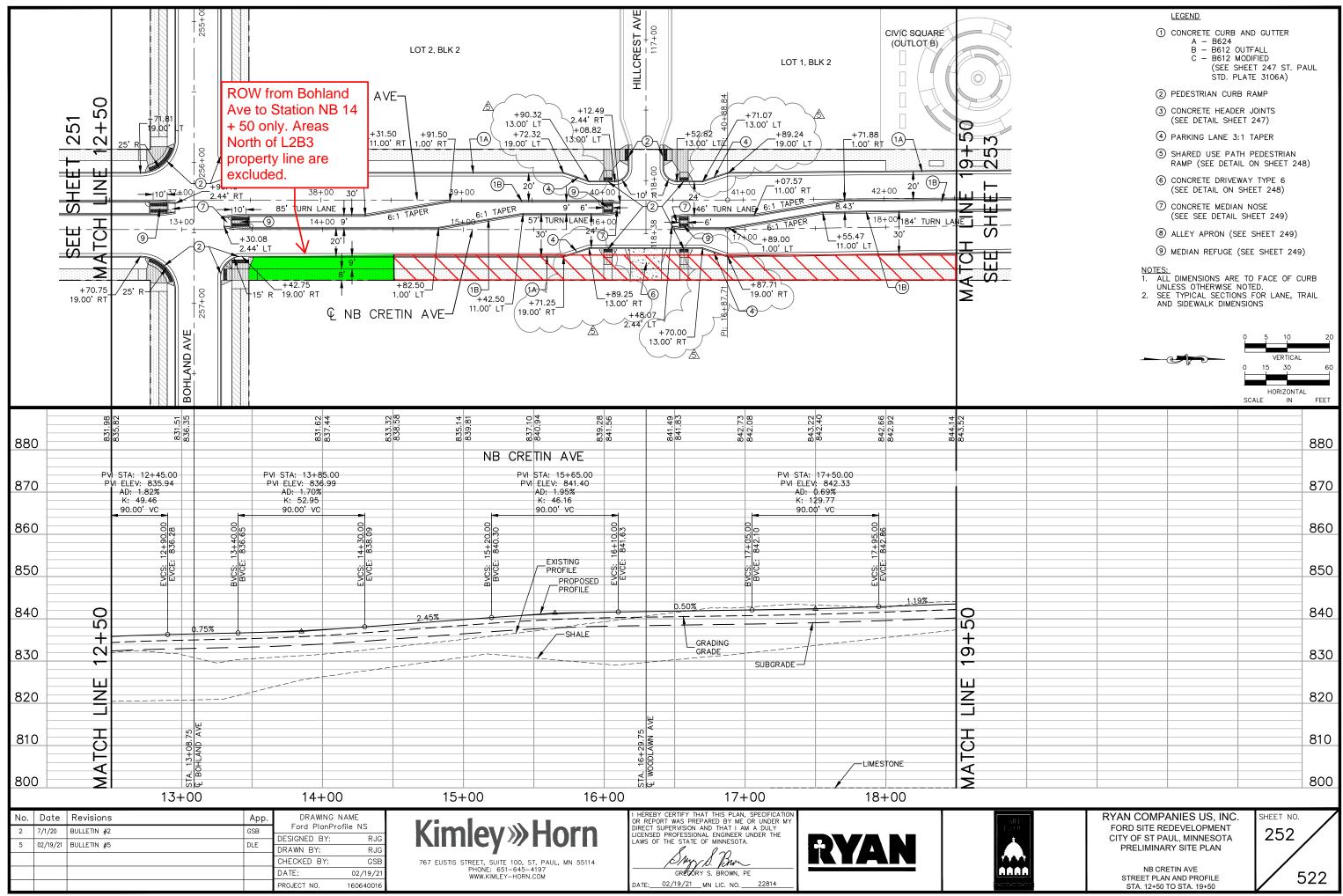












	LEGEND
	<ul> <li>① CONCRETE CURB AND GUTTER</li> <li>A - B624</li> <li>B - B612 OUTFALL</li> <li>C - B612 MODIFIED</li> <li>(SEE SHEET 247 ST. PAUL STD. PLATE 3106A)</li> </ul>
	2 PEDESTRIAN CURB RAMP
	(3) CONCRETE HEADER JOINTS (SEE DETAIL SHEET 247)
M	(4) PARKING LANE 3:1 TAPER
20	(5) SHARED USE PATH PEDESTRIAN RAMP (SEE DETAIL ON SHEET 248)
⊢  -	(6) CONCRETE DRIVEWAY TYPE 6 (SEE DETAIL ON SHEET 248)
	<ul> <li>CONCRETE MEDIAN NOSE</li> <li>(SEE SEE DETAIL SHEET 249)</li> </ul>
<u>ਨ</u> _	(8) ALLEY APRON (SEE SHEET 249)
<del>1.1-</del>	(9) MEDIAN REFUGE (SEE SHEET 249)
S	NOTES: 1. ALL DIMENSIONS ARE TO FACE OF CURB UNLESS OTHERWISE NOTED. 2. SEE TYPICAL SECTIONS FOR LANE, TRAIL AND SIDEWALK DIMENSIONS
	VERTICAL 0 15 30 60 HORIZONTAL SCALE IN FEET
	880

		000
		880
		070
		870
		000
		860
		050
		850
	 	 040
		 840
		 830
		 030
		 820
		 020
		 810
		 010
 		 800
		000

