KNOW ALL PERSONS BY THESE PRESENTS: That Project Paul, LLC, a Delaware limited liability company, owner of the following described property situated in the City of Saint Paul, County of Ramsey, State of Minnesota:

Lots 1 and 2, Block 2, Ford, according to the recorded plat thereof, Ramsey County, Minnesota.

Has caused the same to be surveyed and platted as NORTHERN HIGHLAND BRIDGE.

In witness whereof said Project Paul, LLC, a Delaware limited liability company, has caused these presents to be signed by its proper officer this ______ day of ______, 20____.

Signed: Project Paul, LLC, a Delaware limited liability company

By _____ Name, Title

STATE OF MINNESOTA COUNTY OF

The foregoing instrument was acknowledged before me this _____ day of _____ of Project Paul, LLC, a Delaware limited liability company, on behalf of the company.

Notary Public, My Commission Expires County, Minnesota

I, Mathew J. Welinski, Professional Land Surveyor, do hereby certify that I have surveyed or directly supervised the survey of the property described on this plat; prepared this plat or directly supervised the preparation of this plat; that this plat is a correct representation of the boundary survey; that all mathematical data and labels are correctly designated on this plat; that all monuments depicted on this plat have been correctly set; that all water boundaries and wet lands, as defined in Minnesota Statutes, Section 505.01, Subd. 3, as of the date of the surveyor's certification are shown and labeled on this plat; and all public ways are shown and labeled on this plat.

Dated this ______ day of ______, 20___.

(Signature)

Mathew J. Welinski, Professional Land Surveyor Minnesota License No. 53596

STATE OF MINNESOTA COUNTY OF

The foregoing Surveyor's Certificate was acknowledged before me this _____ day of ____ Surveyor.

(Signature) Notary Public, _ County, Minnesota

My Commission Expires

NORTHERN HIGHLAND BRIDGE

__, 20__, by _____, _____

_, 20__, by Mathew J. Welinski, a Professional Land

(Name Printed)

(Name Printed)

CITY COUNCIL **City of Saint Paul**

I do hereby certify that on the _____ day of ____ Minnesota Statutes, Section 505.03, Subd. 2, have been fulfilled.

City Clerk

PROPERTY TAX, RECORDS AND ELECTION SERVICES DEPARTMENT

Pursuant to Minnesota Statutes, Section 505.021, Subd. 9, taxes payable in the year _____ on the land hereinbefore described have been paid. Also, pursuant to Minnesota Statutes, Section 272.12, there are no delinquent taxes and transfer entered this _____ day of _____, 20___.

, Ramsey County Auditor/Treasurer , Deputy By

COUNTY SURVEYOR

Pursuant to MN Statutes, Section 383A.42 this plat is approved this _____ __ day of _____

Daniel D. Baar, L.S. Ramsey County Surveyor

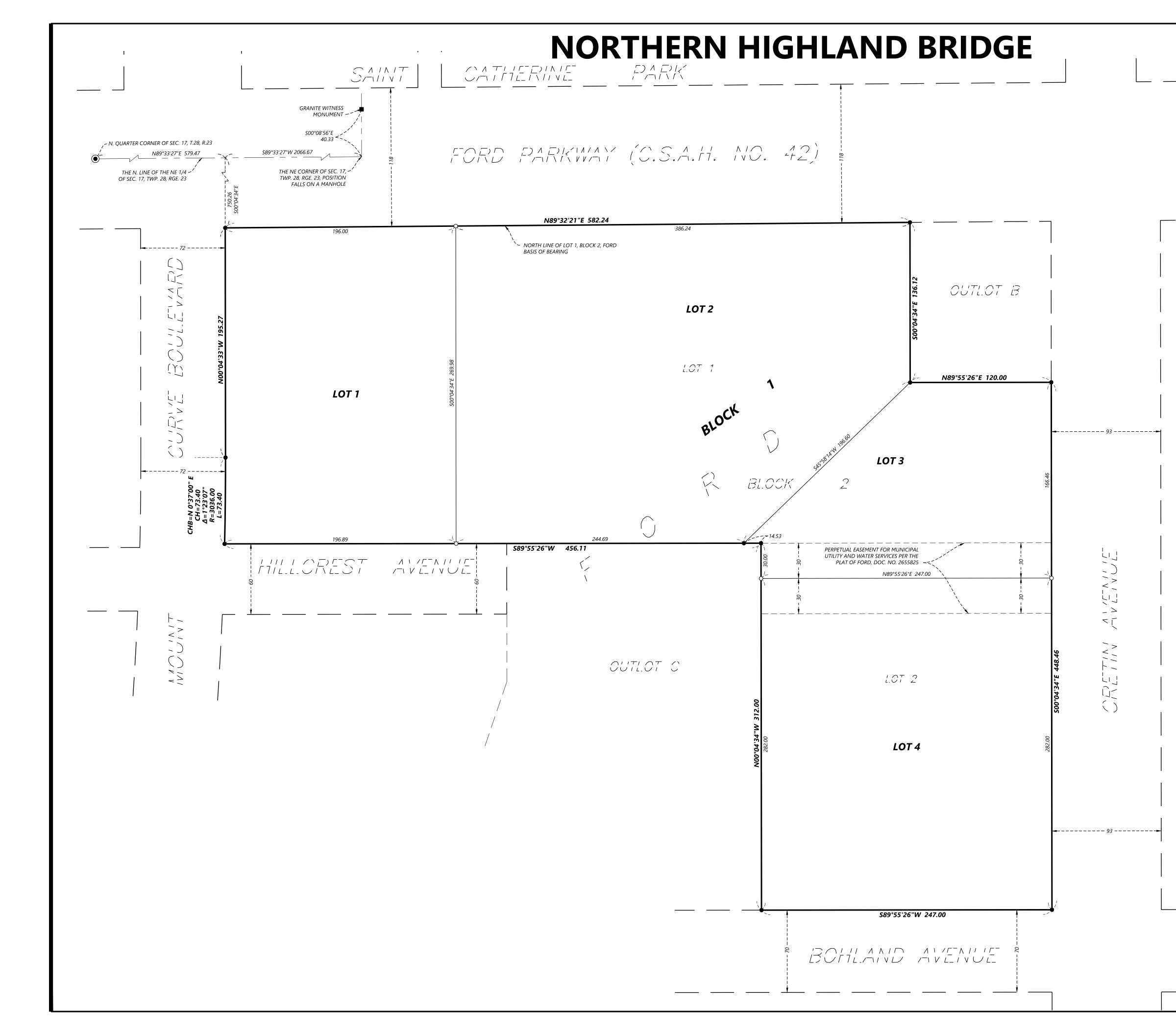
REGISTRAR OF TITLES, County of Ramsey, State of Minnesota I hereby certify that this plat of NORTHERN HIGHLAND BRIDGE was filed in the office of the Registrar of Titles for public record on this _____ day of _____ 20___, at ______ o'clock ____.M., and was duly filed in Book _______ of Plats, Pages ____ and ____, as Document Number ____

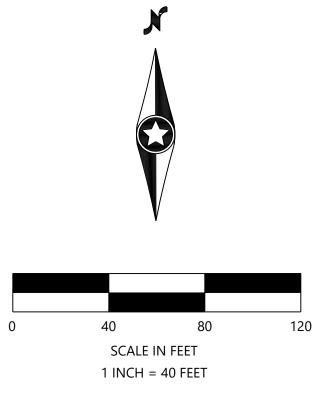
Deputy Registrar of Titles

__, 20__, the City Council of the City of Saint Paul, Minnesota, approved this plat. Also, the conditions of

, 20



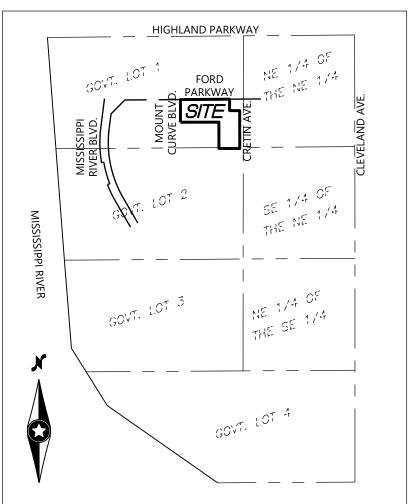




THE NORTH LINE OF LOT 1, BLOCK 2, FORD, IS ASSUMED TO BEAR N89°32'21"E

- O SET 1/2 INCH BY 14 INCH IRON PIPE WITH CAP NO. 53596
- FOUND MONUMENT, 1/2 INCH REBAR WITH CAP #45873





SECTION 17, TOWNSHIP 28, RANGE 23

