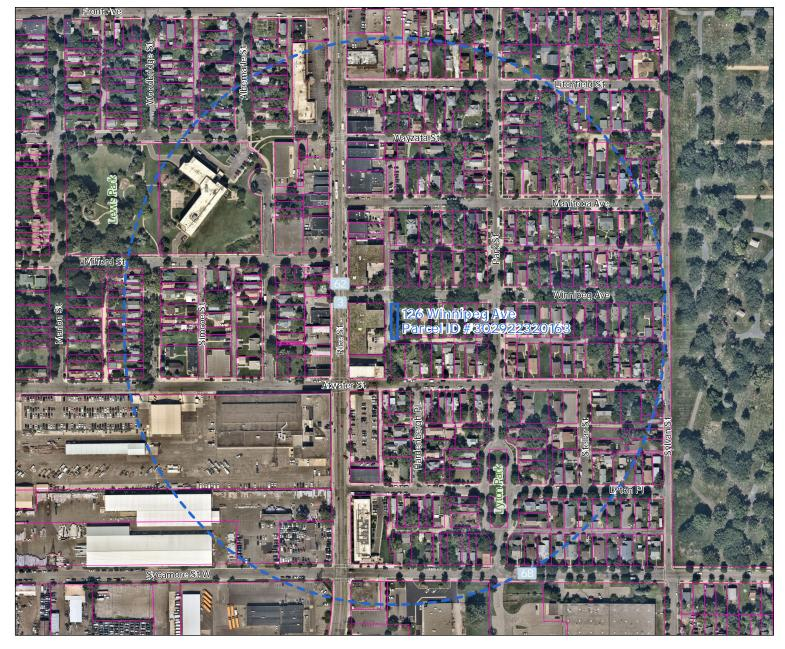
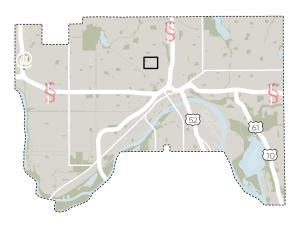
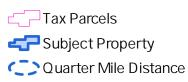
126 Winnipeg Splinter Parcel

HRA Board Report Map • Tuesday, November 21, 2023





DATA CREDITS: St. Paul Enterprise GIS: Parcel Polygons: current Ramsey County data via Minnesota Geospatial Commons: Road and Building Polygons: 2017 Impervious surface dataset, Ramsey County. Water bodies via Minnesota DIR. Copyright nearmap 2025 + LINITATIONS ON USE: This document was prepared by the Saint Paul Planning and Economic Development Department and is linended to be used for reference and illustrative purposes only. This drawing is not a legally recorded plan, survey official tax map or engineering schematic and is not intended to be used as such - DATE: 1/2/2023/3.33 PM - DOCUMENT PATH: C: VJuserks/266/SCIty of Saint Paul/PED-Research & Mapping - Documents/Projects/HRA Board Reports/2023/2023-11-21/26 Winnipeg Split Parcel for J enn Dull/4 - GIS/2023-11-21/26 Winnipeg Split Parcelaprx



SAINT PAUL PLANNING & ECONOMIC DEVELOPMENT © Fire Stations

C Library Locations

a Police Stations

Recreation Facilities

å Schools

Trails

Transit Routes

Transit Stops

