# HELP US IMAGINE THE FUTURE RIVER LEARNING CENTER!

June 22, 2022 Organizational Committee Meeting

> W Architecture and Landscape Architecture with 4RMULA + 106 Group + Solution Blue + ETM + CPMI



https://greatriverpassage.org/projects/river-learning-center/

Key Partners	City of Saint Paul	Great River Passage Conservan		
	Land Manag Project Manager	er + Private Fundraising Strategic Pro Developmen	oject	
	Mississippi Park Connection	Wilderness Inquiry	Your Boat Club	Tribal Historic Preservation Officers (THPOS)
Tenant + Programming	Programming + Fundraising	Fundraising + Programming + Operations Center	Marina tenant	Indigenous leadership

Community

Three capital projects will transform Saint Paul's riverfront into centers of riveroriented activity that provide diverse, authentic landscapes and experiences.



#### GATEWAY

#### **Mississippi River Learning Center**

The gateway to the Mississippi River, welcoming residents and visitors to this national feature with four-season programming that honors, promotes stewardship of, and teaches the culture, history and ecology of the river.



#### PROMENADE

#### **River Balcony**

A 1.5-mile promenade that extends along Downtown Saint Paul's signature Mississippi River Bluff and down to the river. The Balcony transforms urban infrastructure into public space that connects parks, civic landmarks and private development the length of Kellogg Boulevard.



#### LANDSCAPE

#### **East Side River District**

A dynamic urban landscape where historically incompatible uses can comfortably coexist and:



#### This <u>forward thinking</u>, mixed-use, river-focused center will combine National Park Service Headquarters with <u>year-round environmental</u>, <u>cultural</u>, <u>and historical learning</u> plus outdoor recreation experiences along Saint Paul's stretch of the Mississippi River.

Located at the Watergate Marina site at Crosby Farm Regional Park, the Mississippi River Learning Center will transform this area into an easy-to-reach hub that strengthens the community's connection to an incredible natural resource and foster generations of park users and river stewards. The Mississippi River Learning Center builds on a 40-year legacy of reorienting Saint Paul to the Mississippi. By connecting our city's two greatest assets—its people and the river—we can bring the river back from the edge to the center of public life and community identity.



#### **Creating A Center**

The Mississippi River Learning Center will be perfectly situated at a strategic, 25-acre city-owned site, sitting at the convergence of key cultural, historical, ecological, recreational, and developmental sites, with MSP Airport, Mall of America, and Ft. Snelling nearby.

With 17 miles of river, 26 miles of river edge, and 3,500 acres of publicly owned land, Saint Paul's economy, ecology, and cultural identity are defined by the river. As it flows through us, the Mississippi is the lifeblood of the River Capital. As such, our history, culture, health, and wellbeing are inextricably linked to the Mississippi. In other words, we are the river, and we are committed to making the Mississippi River Learning Center a beautiful, safe, welcoming, and accessible place for all.



#### **Designing A Gateway**

The Twin Cities stretch of the Mississippi is a national park, but today has few spots to safely access the river. With its two sheltered bays opening up the river in new ways to thousands of local and national visitors, the Mississippi River Learning Center will be the gateway to the Mississippi River. It is the contemporary meeting point of:

• Forward-thinking design that is small in scale, light on the land, and responds to the interplay of the site's dynamic river conditions and sensitive riparian ecology

- Restorative landscape design
- · Equity-focused design and engagement
- A true public-private partnership in ownership, funding, programming, and management



#### Developing Generations of River Stewards

The Mississippi River Learning Center will host yearround environmental, cultural, and historical education and recreation opportunities that are integrated into the region's routines, traditions, and collective identity. We will build a river-centered community that values the Mississippi and will care for it in the future.

With key partners like the National Park Service, Mississippi Park Connection, and Wilderness Inquiry hosting programming at the site, Mississippi River Learning Center visitors will:

• Be moved by the river, whether literally (in a kayak) or by connecting with the natural beauty and wildlife of the River Capital.

## **Preliminary Building Program**

- Wilderness Inquiry facility 14,700
- Your Boat Club admin 7,600
- Your Boat Club workspace 6,400
- National Park Service admin + storage space 12,700
- River Learning Center 8,000 sf
- Mississippi Park Connection admin + storage space included above
- St Paul Parks admin 400 offices
- Great River Passage Conservancy admin space 400 sf.
- Boat house
- Remote Storage
- + Parking

## **River Learning Center is**

...An important Dakota Landscape

#### **Bdoté**

This is not a "park."

This is shared community place. No one owns it.

This is not a single location, but part of a connected system of natural and cultural areas. Everything is related. Restore lost connections.

Minimize footprint of anything built here. Listen to the water. Listen to the land. Listen to the sun. Listen to the plants and animals. Let ecology drive the design.

Any buildings created should not look like colonist structures, recalling farm structures or Fort Snelling.

Go beyond sustainability, be regenerative and restorative.

Portray the authentic history of the area, good and bad.

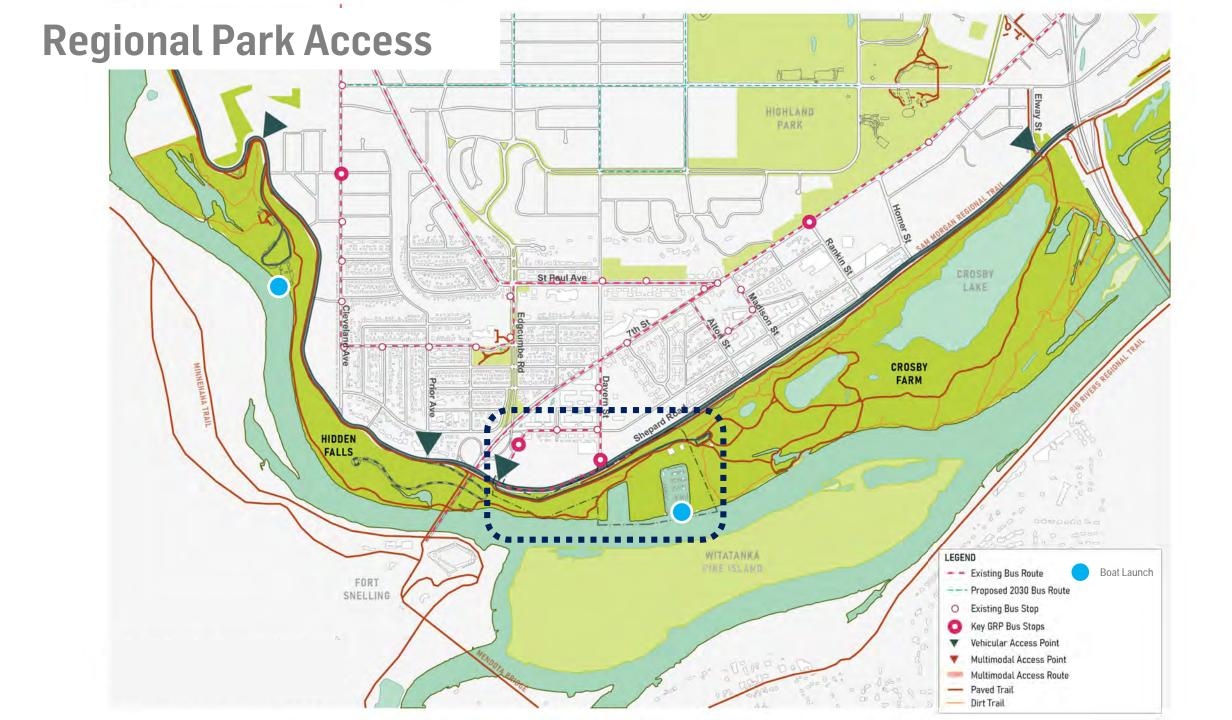
Provide areas where private ceremonies and storytelling can happen for Indigenous People.

> Make sure Native people share in opportunities created by this project: cultural, economic, and access.

Plan and design for our grandchildren and theirs, generations to come.

# **River Learning Center is**

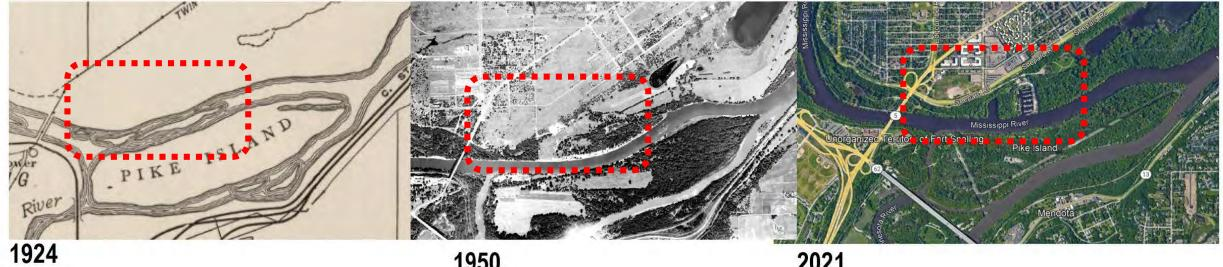
...A part of the Hidden Falls Crosby Farms Regional Park



# **River Learning Center is**

## ...An Urban Wilderness

## Floodplain forest-**Dynamic River Edge**



1950



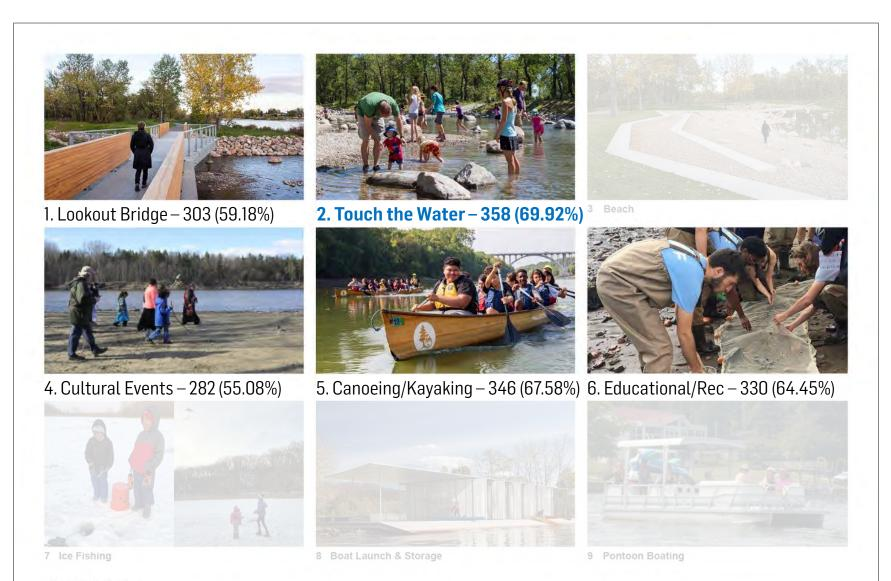




The Public feels the River Learning Center is...

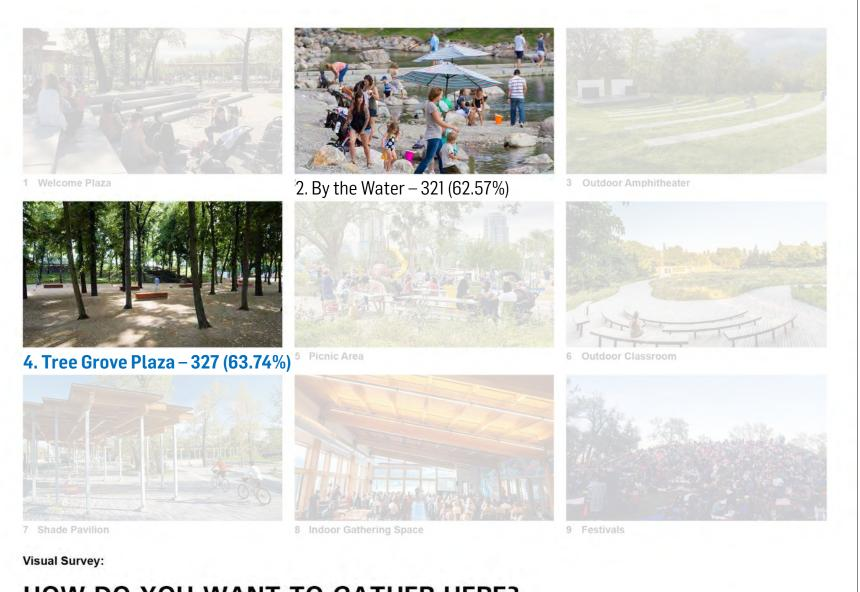
#### **Community responses – in your words**





Visual Survey:

#### WHAT WOULD YOU LIKE TO DO AT THE RIVER?

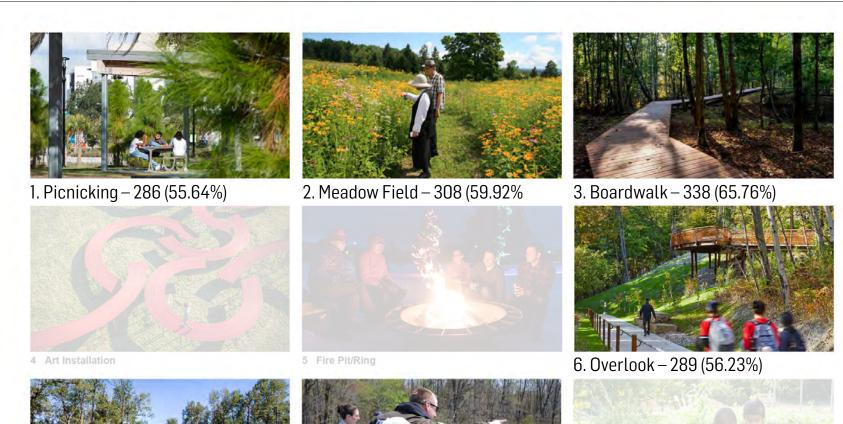


HOW DO YOU WANT TO GATHER HERE?



Visual Survey:

#### WHAT WOULD YOU LIKE TO DO IN THE LANDSCAPE?

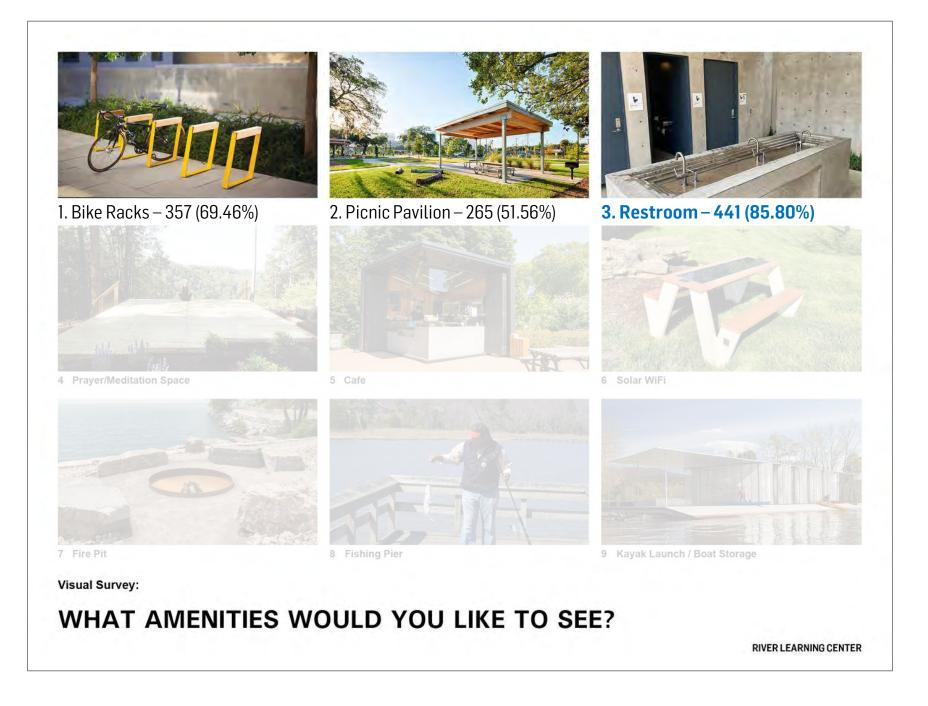



7. Wetland/River Access – 376 (73.15%) 8. Bird Watching – 320 (62.26%)

9 Community Garden

Visual Survey:

WHAT ELSE WOULD YOU LIKE TO DO IN THE LANDSCAPE?





가지 집안 다가 지지 않는 것이다.

WHAT WOULD YOU LIKE TO LEARN ABOUT THE SITE?

### WHAT KEEPS YOU FROM THE RIVER?

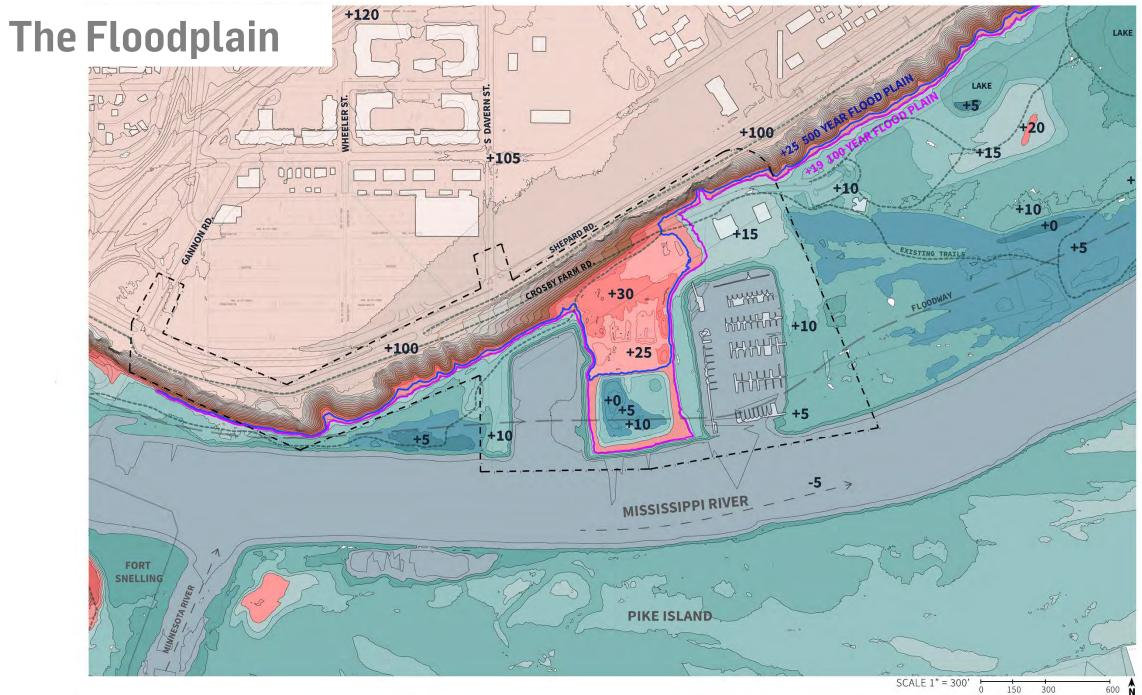
#### Nothing 1.

- Lack of access to the park (by water, by foot, 7. Lack of personal time to visit 2. by bike, disability, roads are too busy to cross) 8. **Poor parking** options
- 3. Distance
- Crime 4.
- Feeling unsafe or unwelcome as 5. woman/LGBTQ/BIPOC

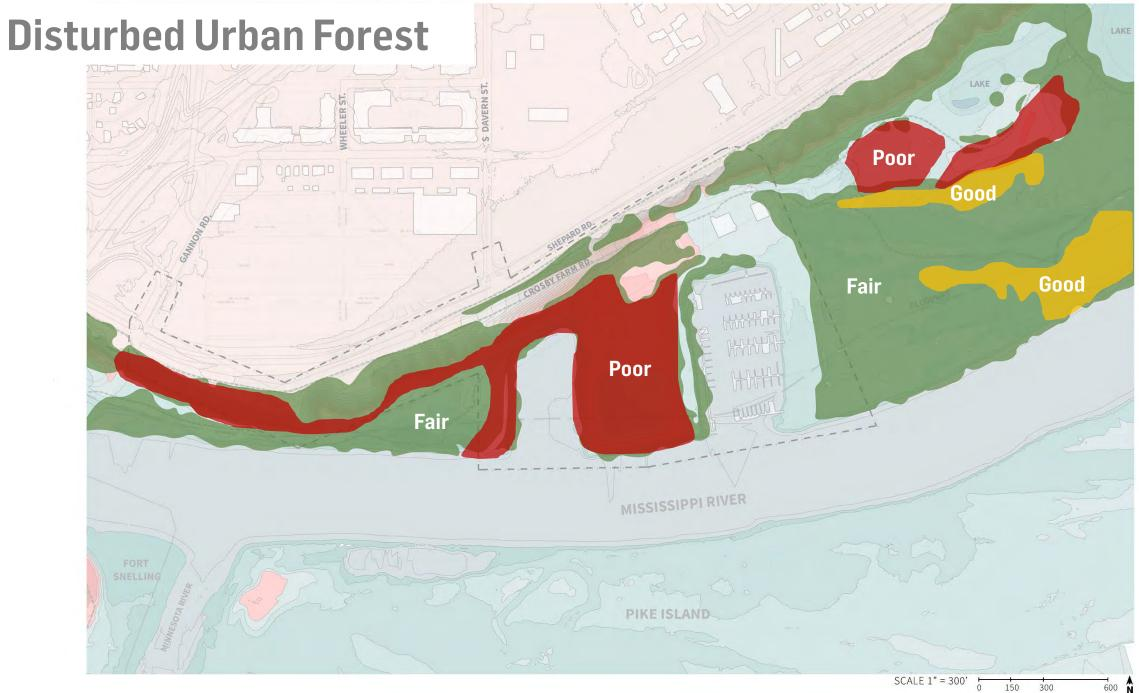
- 6. Lack of access to water/water activities

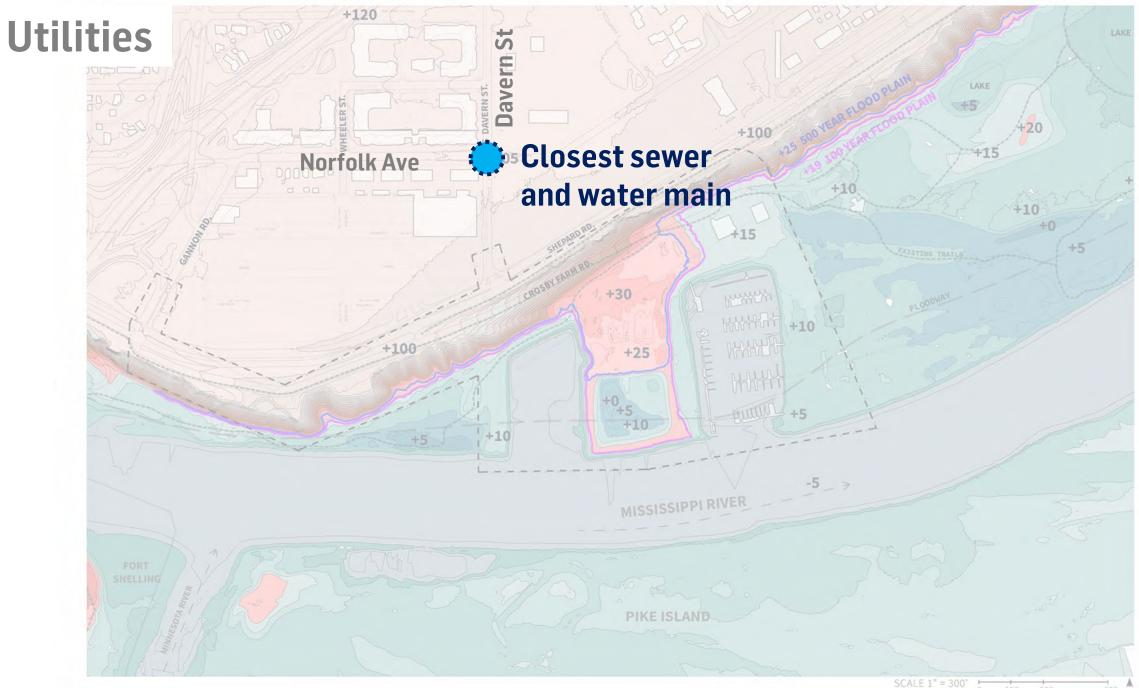
- 9. Lack of amenities
- **10.** Poor park maintenance (disrepair, trash, water pollution, poor trails)

Site opportunities and constraints...



600 N 





10 600 N

#### **Existing Site: How to connect the parts to create a Unique River Experience?**



## **River Learning Center is...**

- A visible national gateway to the Mississippi
- A place to experience land, water and culture
- Small-scale, light on the land, and forward thinking
- Beautiful, safe, welcoming and accessible to all
- Regenerative and restorative: planned for future generations

### **3 Alternative Schemes**



- All schemes make the site more visible with a welcoming entrance
- All schemes create universal access from the bluff to the floodplain
- All schemes locate major buildings out of the floodplain
- All schemes place major new elements (islands, buildings) on disturbed land and improve the ecology

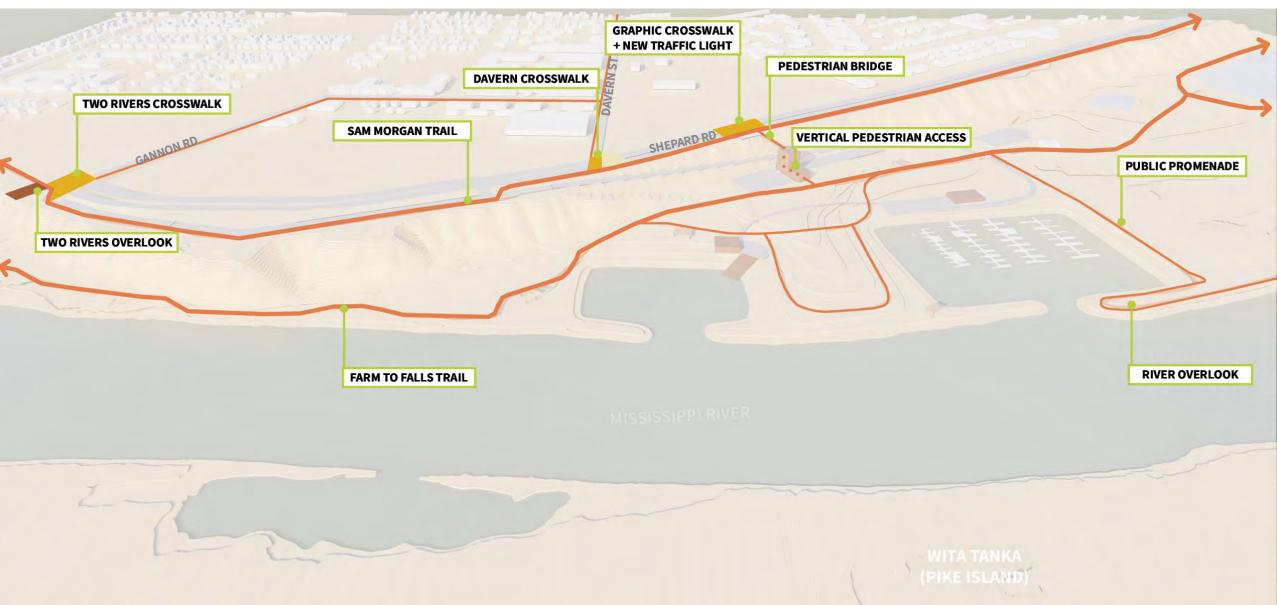
# Alternative #1 River Learning Center as a Bridge



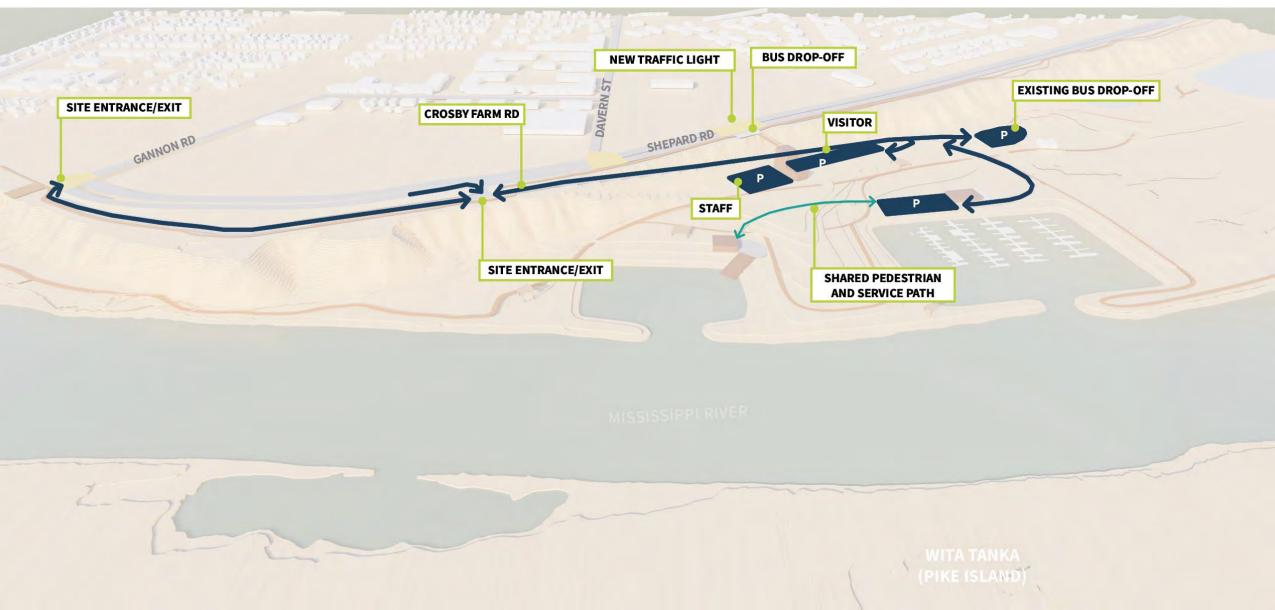
Building provides pedestrian access down to river



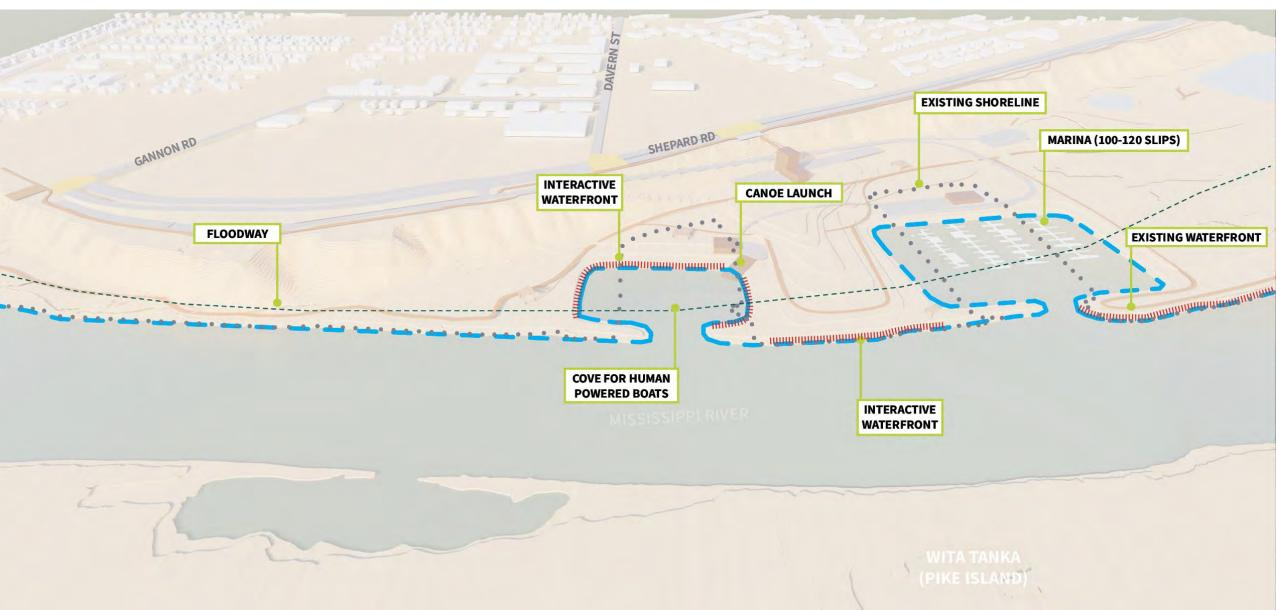
Building provides pedestrian access down to river



Existing road connects to expanded parking

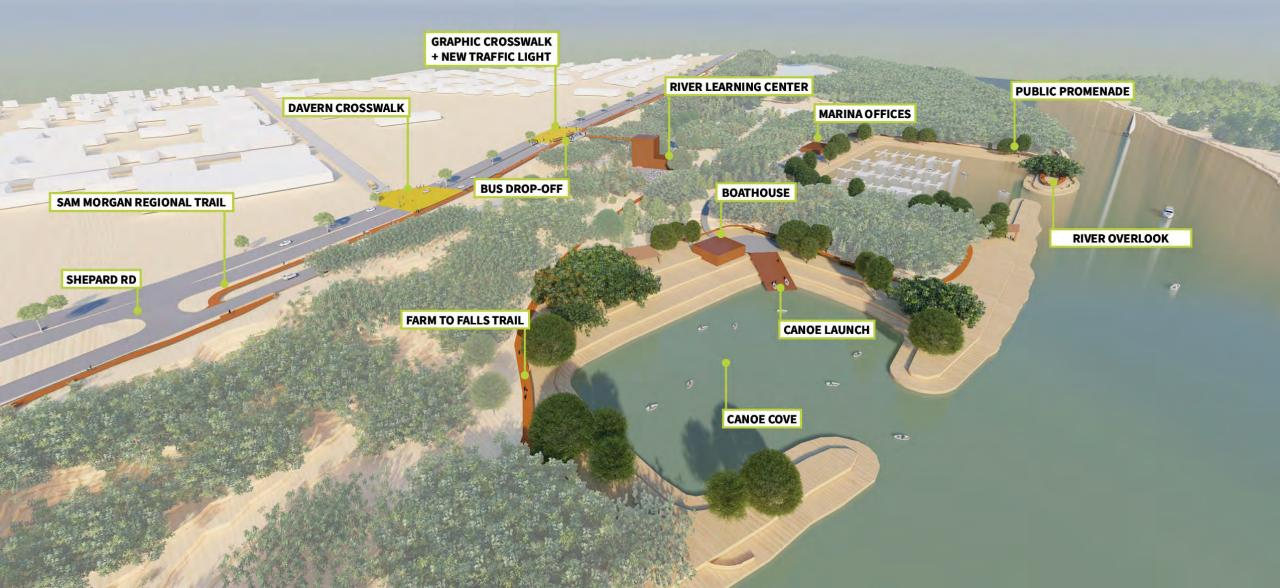


Inlets are oriented to provide more area around building









## Alt #1: The Bridge



## Alt #1: The Bridge



### Alt #1: The Bridge



#### **Summary:**

- Most direct interior connection down to the River (elevator, stairs)
- Offers views onto the River & Pike Island
- All bus drop off and parking at river level
- Reconfigured marina to create more outdoor space between river & bluff

Alternative #2 River Learning Center as a choreographed path connecting Bluff to Floodplain

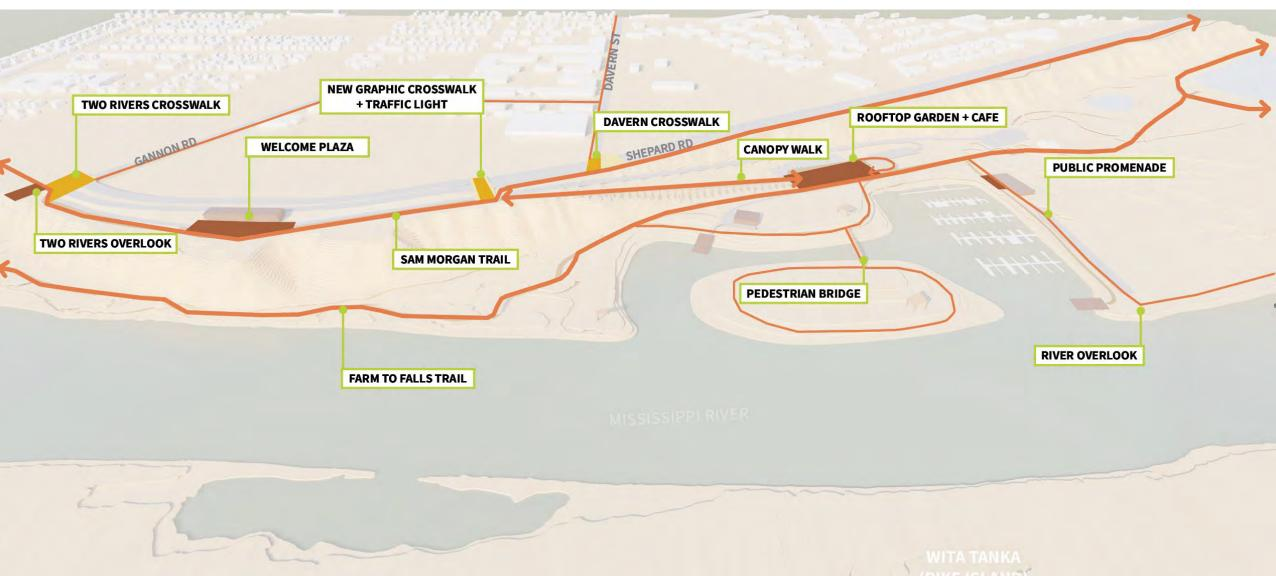
#### Alt #2: The Path – Bluff to Floodplain



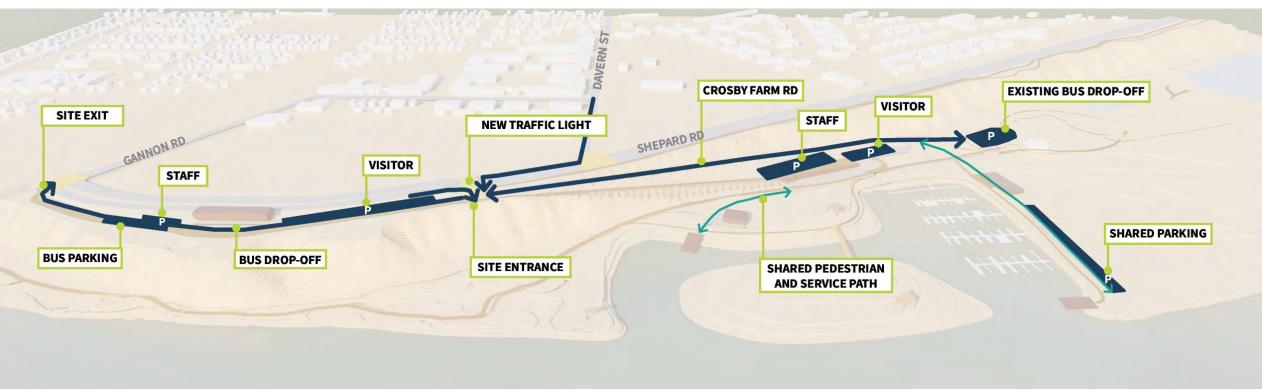
#### Building is split into two parts



Universal access from Sam Morgan trail to river



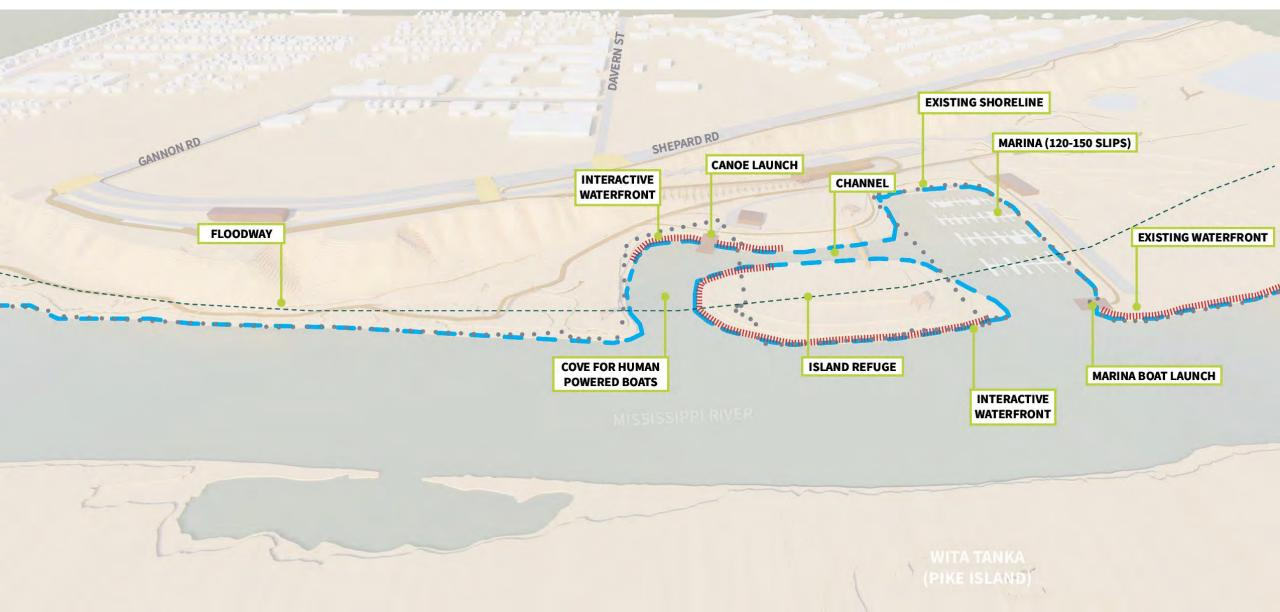
New light at Site entrance-One-way loop to service NPS and visitor buses and cars



MISSISSIPPI RIVER



#### New channel creates an island











### Alt #2: The Path | Bluff Building





### Alt #2: The Path | River Building



## Alt #2: The Path – Bluff to Floodplain



#### Summary:

- A welcome center at the top of the bluff with NPS offices, parking and bus drop off
- Universal access down to the River
  Learning Center (elevated walk) with
  rooftop public space
- Minimized impact at the river level
- Island for contemplation or exploration
- Marina remains at current size

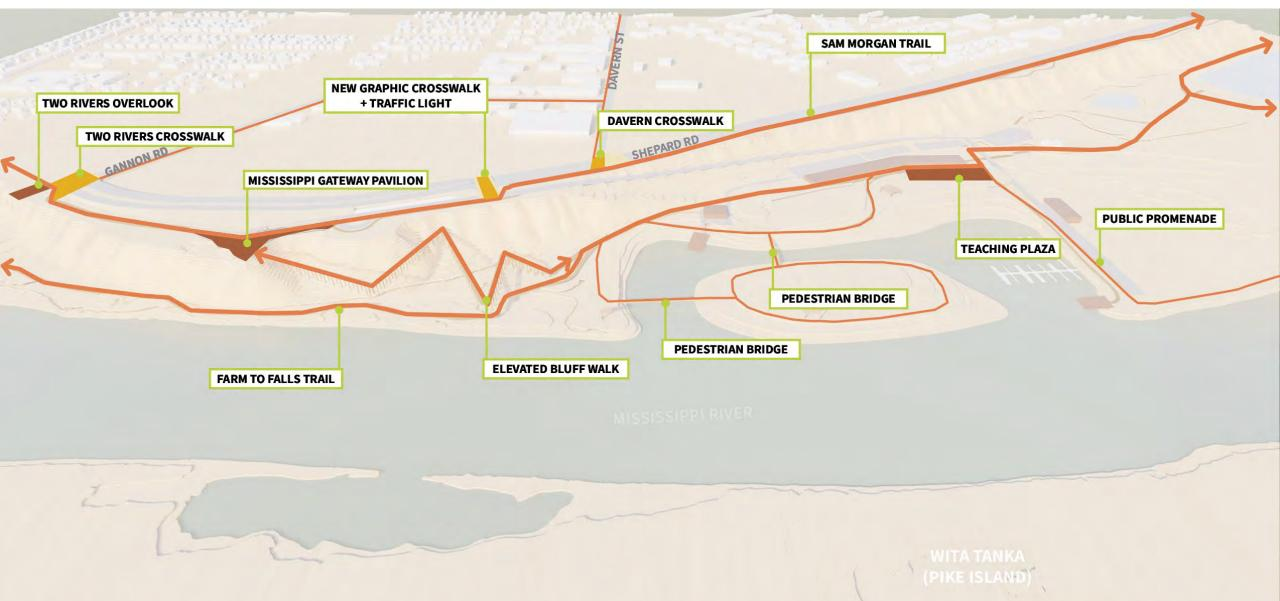
Alternative #3 River Learning Center as a Destination by the River



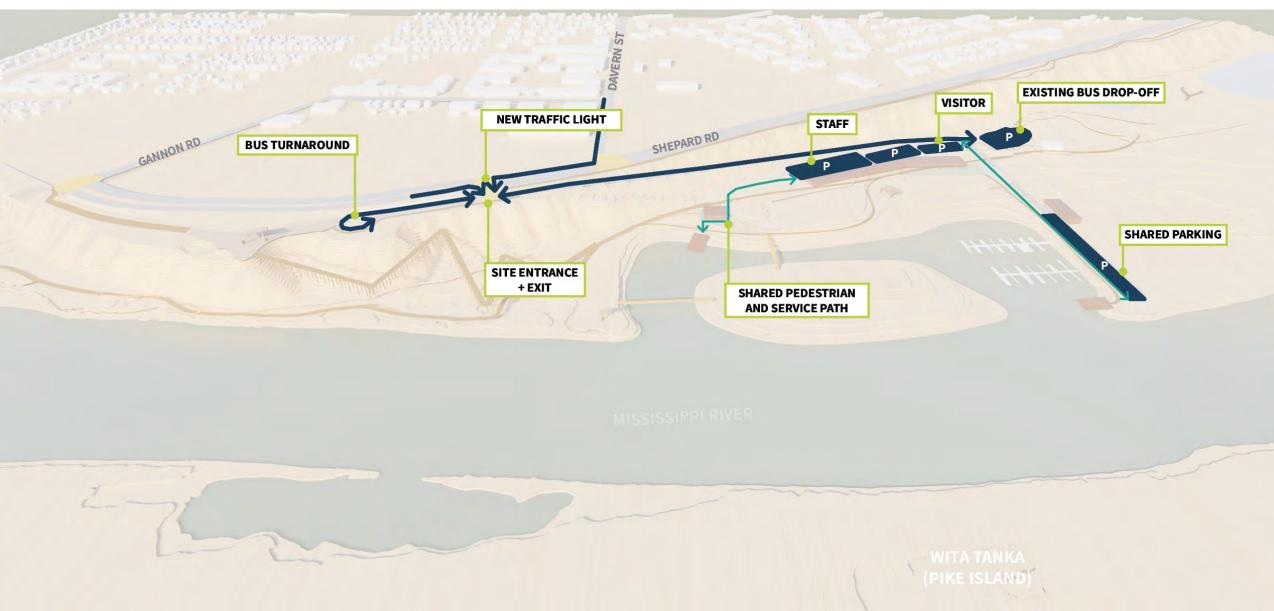
#### Single building by the river



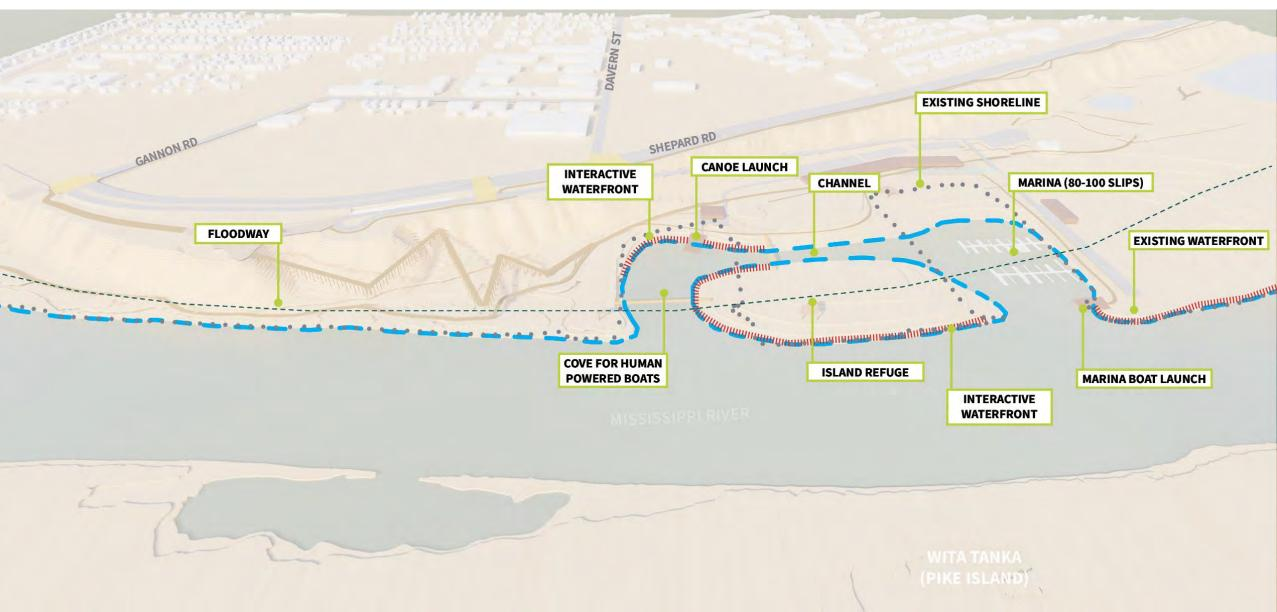
Canopy Walk connects Bluff gateway to River

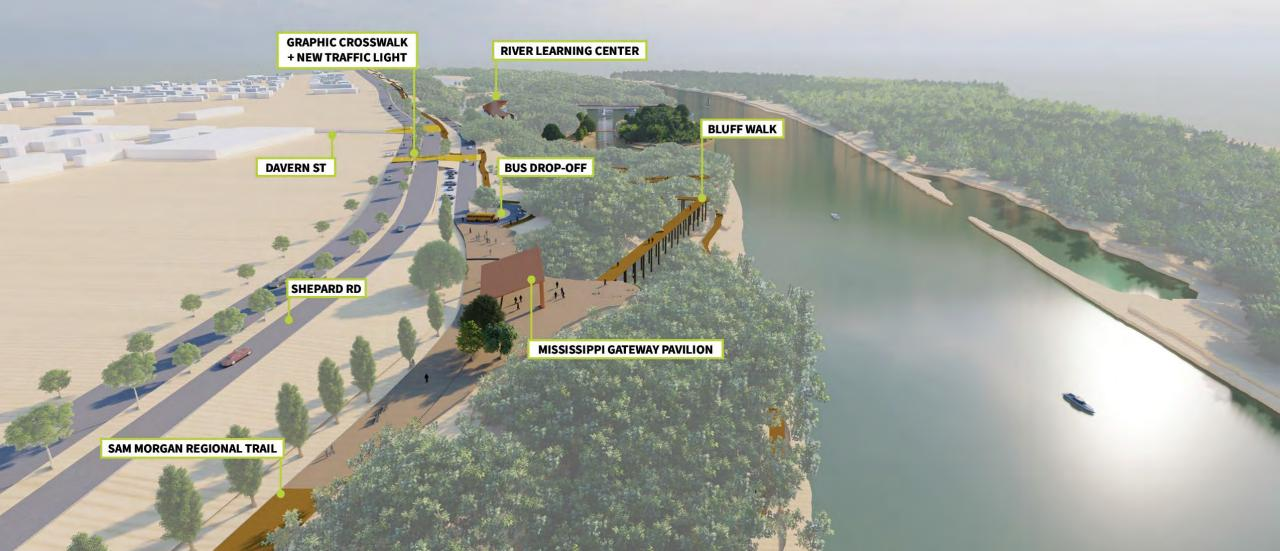


Parking and Option for bus turnaround at bluff, rest at river



Smaller Marina for larger public space by the River Learning Center











River Learning Center and support offices (NPS and WI)









Elevated walk connects bluff to river











#### **Summary:**

- Landscape experience knits the site together unfolding the landscape
- Sharable spaces all in one building collaborative environment at the river
- All bus drop off and parking at river level
- Island for contemplation or exploration
- Smaller marina

#### **3 Alternative Schemes**

#### Alt #1: The Bridge



- Most direct interior connection down to the River (elevator, stairs)
- Offers views onto the River & Pike Island
- All bus drop off and parking at river level
- Reconfigured Marina to create more outdoor space between marina & bluff

#### Alt #2: The Path



- A welcome center at the top with NPS offices, parking and bus drop off
- Universal access down to the River Learning Center (elevated walk) with rooftop public space
- Minimized impact at the river level
- Island for contemplation or exploration
- Marina remains at current size



- Landscape experience knits the site together unfolding the landscape
- Sharable spaces all in one building collaborative environment at the river
- All bus drop off and parking at river level
- Island for contemplation or exploration
- Smaller marina

**River Learning Center?** What will make it a unique and attractive place? What is its identity? How will everyone feel welcome?

# Next Steps

Now: Open House Discussions at Stations

7/21 Community Meeting #3: Preferred Scheme

• Date TBD (Fall 2022) Community Meeting #4: Schematic Design Completion & Celebration!

Questions or comments, please contact Project Manager: Anne Gardner-Anne.Gardner@ci.stpaul.mn.us