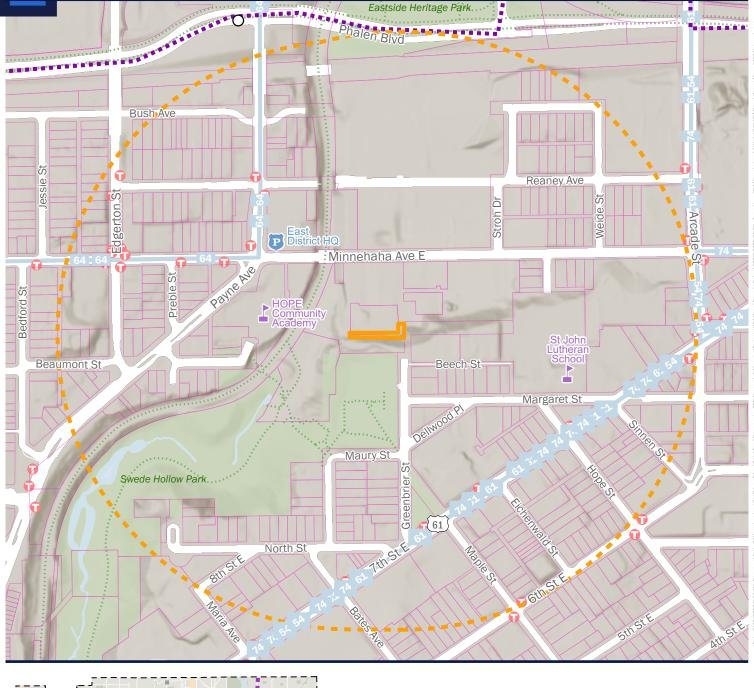
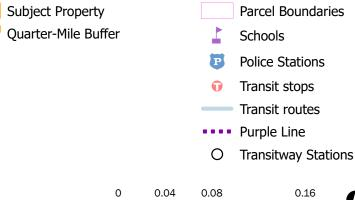
Temporary Use - 694 Minnehaha - Saint Paul Brewing HRA Board Report Map July 13th, 2022

AAA

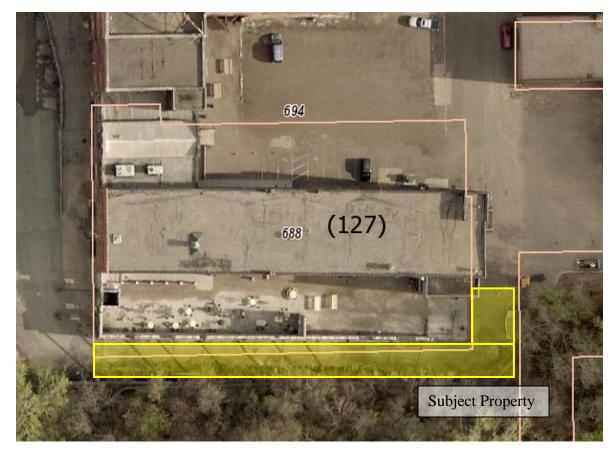







Miles

This document was prepared by the Saint Paul Planning and Economic Deve not intended to be used as such. Data source: St. Paul Enterprise GIS, 2021.



Subject Property, as highlighted in YELLOW. Subject Property includes the HRA property between the existing retaining wall and the southern and eastern edges of the Saint Paul Brewing Parcel at 688 Minnehaha.



Subject Property photo facing west.