Exhibit A

Ordinance Permit 20210010303

Exhibit H

Form of Public Infrastructure Conveyance

PUBLIC INFRASTRUCTURE CONVEYANCE

ORDINANCE PERMIT # #20210010303

This Public Infrastructure Conveyance Agreement ("<u>Agreement</u>") is made and entered into effective _February 28, 2022, by and between PROJECT PAUL, LLC, a Delaware limited liability company ("<u>Developer</u>"), and CITY OF SAINT PAUL, MINNESOTA, a municipal corporation existing under the laws of the State of Minnesota ("<u>City</u>").

NOW, THEREFORE, in consideration of the mutual obligations of the parties hereto, each of them does hereby covenant and agree as follows:

- 1. <u>Notification</u>. The Developer has delivered to the City a duly executed Certificate of Completion and, thereafter, the City has determined that the applicable components of the Public Infrastructure as described in <u>Exhibit A</u> hereto (the "<u>Infrastructure</u>") appear to have been constructed in accordance with the approved plans and specifications and the preliminary and final plat and has so notified the Developer in writing. As a result, via this Agreement, the Developer is conveying the Property to the City in accordance with the Site Improvement Performance Agreement, dated December 19, 2019. The acceptance of the Infrastructure does not take effect until the Saint Paul City Council accepts the Infrastructure via Resolution.
- 2. <u>Representations.</u> The Developer hereby represents, certifies, and promises to the City the following:
 - (a) With respect to the Property, Developer has complied with the provision of the Redevelopment Agreement, dated December 19, 2019, including that the Property conveyed to the City in this Agreement is completely constructed, constructed in compliance with all applicable Standards as described in the St. Paul Department of Public Works' Construction of Infrastructure by Private Developers Policy, is free of defects, and is free and clear of any encumbrances or liens.
 - (b) A final walk-through inspection with appropriate City staff has been completed and any required corrective work (written punch list) determined through said walk-through or as determined under the normal and ordinary course of on-site observations by City staff or those hired by the City to complete such observations, has been completed.
 - (c) The following documents respecting the Property are complete, accurate, and have been filed with the appropriate department(s) of the City of Saint Paul:
 - (i) Original, reproducible As-Built Plans acceptable to the Department of Public Works, City of Saint Paul are on file with said Department.
 - (ii) Certificate of Completion signed by Engineer of Record who is a licensed Professional Engineer with the State of Minnesota per Minnesota State Statute 326.

- (iii) For sewer systems, video records of televised inspections of sewer mains have been submitted by permittee and approved by Sewer Utility staff.
- (iv) For sewer systems, sewer connection permit information on file with Public Works.
- (v) Operation and Maintenance plans.
- (vi) All other permit requirements as set forth in the Ford site ordinance permit policy.
- (d) Developer has undertaken any and all necessary actions to assign warranties it owns or possesses on or with the Property to the City.
- (e) Developer will duly execute and deliver any other documents as may be reasonably and customarily required in connection with the transfer of the Property to the City.
- 3. <u>Conveyance</u>. The Developer hereby dedicates, conveys and assigns in good title to the City of Saint Paul, together with all hereditaments and appurtenances all rights, entitlements, benefits, permits, approvals, and licenses that pertain to, with, or in the Property in its entirety, without reservation or exception, together with all warrantees, free and clear of any mortgage, pledge, hypothecation, encumbrance, lease, license, lien or others security interest. If necessary, Developer shall execute a recordable Warranty Deed to be recorded with the Ramsey County Registrar's Office.

IN WITNESS WHEREOF, the City and Developer have caused this Agreement to be duly executed in their names and on their behalf, all on or as of the date first above written.

PROJECT PAUL, LLC, a Delaware limited liability company

By: Ryan Companies US, Inc., a Minnesota corporation, its Sole Member

\
Name: Maureen Michalski

Its: Vice President of Development

STATE OF MINNESOTU)

COUNTY OF HENNEPIN) ss.

Notary Publica

Exhibit G

Form of Completion Certificate



CITY OF SAINT PAUL DEPARTMENT OF PUBLIC WORKS

Certificate of Compliance

I hereby certify that work completed under this Ordinance Permit and materials provided for installation conform to the appropriate specifications and provisions of and the Department of Public Works, City of Saint Paul, Minnesota, Standard Supplemental Specifications for Construction of Public Infrastructure by Private Developers Policy, as amended, and that I am a duly Licensed Professional Engineer under the laws of the State of Minnesota.

Circuit C		
Project Description		
20210010303		
Permit Number		
bel Hinnerlamp	53081	1/6/2022
(Signature and License No.)		Date
Kimley-Horn and Associates Inc.		
Organization (Print)		

1/2012

SAINT PAUL

CITY OF ST PAUL

Department of Public Works 25 West 4th Street 1500 City Hall Annex Saint Paul, MN 55102

ORDINANCE PERMIT

	OFFICE USE ONLY
Application	No
Application	Date
SPR File #	
Permit No.	

City in America			_	
Type of Permit (select one only):	,			
☐Base Roadway	☐Roadway Sidewalks		alks	☐ Sanitary Sewer Collection System
□Bridge		□Roadway Traffic		☐Storm Sewer Collection System
☐Retaining Wall		☐Sanitary Drop S	haft	☐ Storm Sewer Treatment System
Phase:	Location (Street I	On From/To and	Adjacent Lots/Rlocks):	
Thase.	Location (Street On, From/To, and Adjacent Lots/Blocks):			
	Permit revised 1/27/22 by David Kuebler to include plan sheets associated with Falls Passage			
	West lighting. A copy of the revised permit was provided to the Ryan/Project Paul team.			
Description of Work: [Include the incorporated by reference.]	e description provid	led in the permit ap	plication and all subsequent	t amendments or revisions, which are hereby
Applicant Contact Person:	Contact Person T	Title:	Contact Person Telephor	ne: Contact Person Email:
Bond Co.:			Bond Amount:	Bond No.:
Bond Co			Dona rimount.	Bond Ivo.
Insurance Co.:		Insurance Certificate No.:).:
Permit Conditions:				

This permit is issued with the stipulation that the work of the permittee and related agents, employees and contractors shall conform in all respects to the Redevelopment Agreement (including all Legal Requirements as defined by Article 1), the City of Saint Paul Department of Public Works Ordinance Permit Process Document, and the Department of Public Works List of Applicable Standards & Specifications. The permit shall be available for display at the site referred to herein and shown to any Police Officer or Inspector upon demand and does not authorize or allow for interference with the work of any Contract made or to be made with the City of Saint Paul.

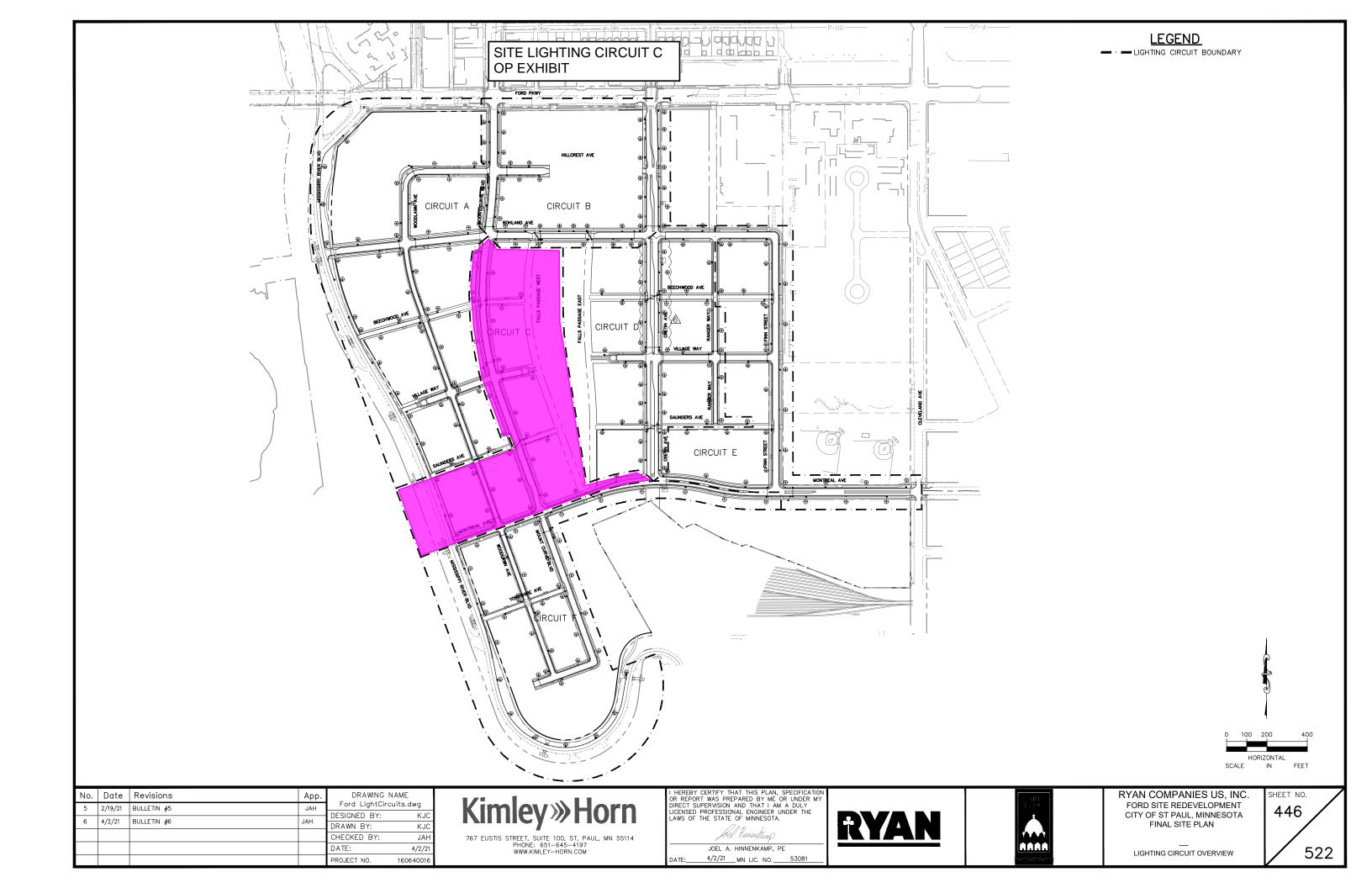
THIS PERMIT MAY BE REVOKED AT ANY TIME BY THE DIRECTOR OF PUBLIC WORKS

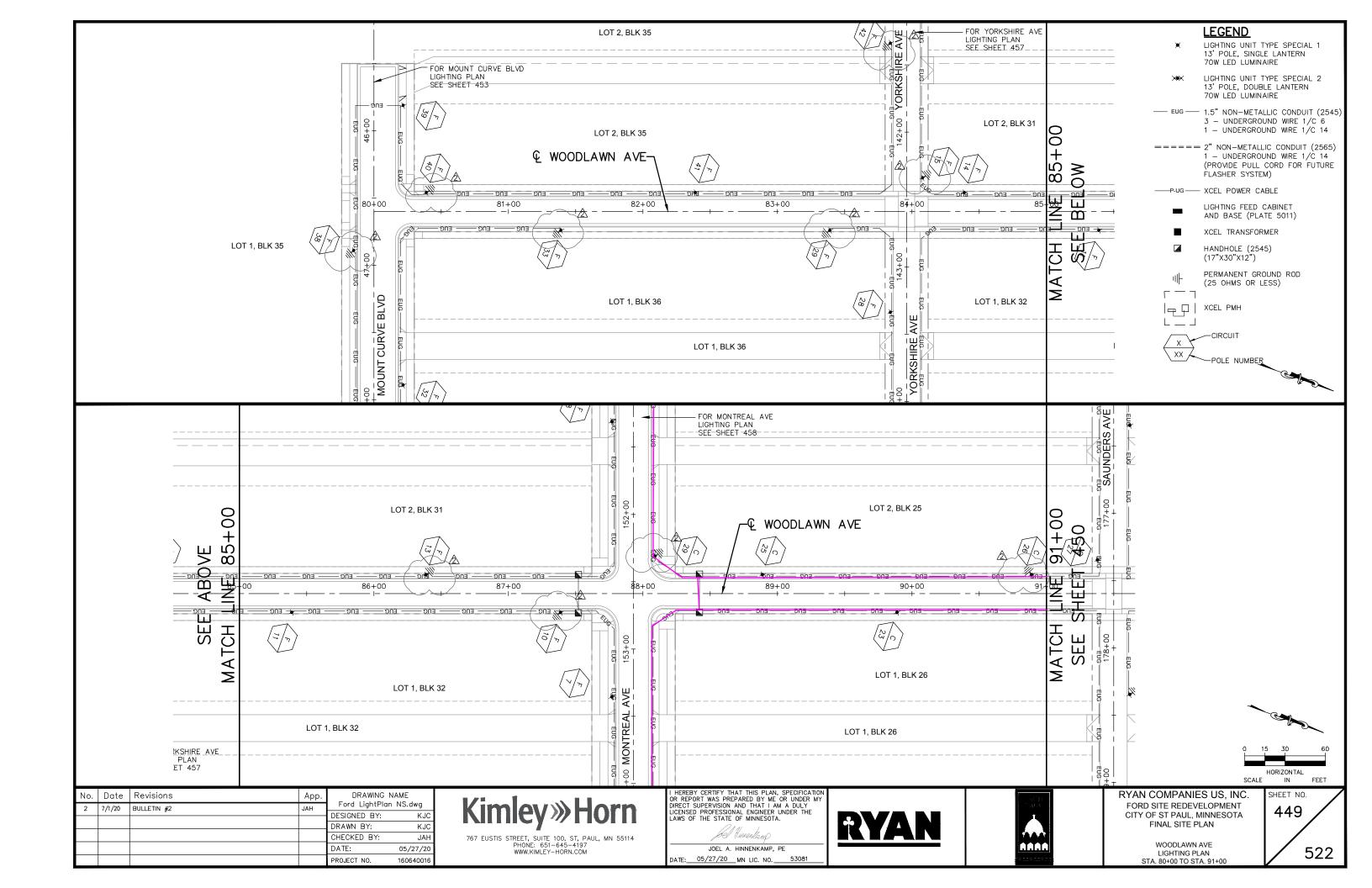
A PERMIT FOR THE ABOVE DESCRI David Kuebler	RIBED CONSTRUCTION IS AU	THORIZED BY:	
Signature	Title	Date	
Printed Name			

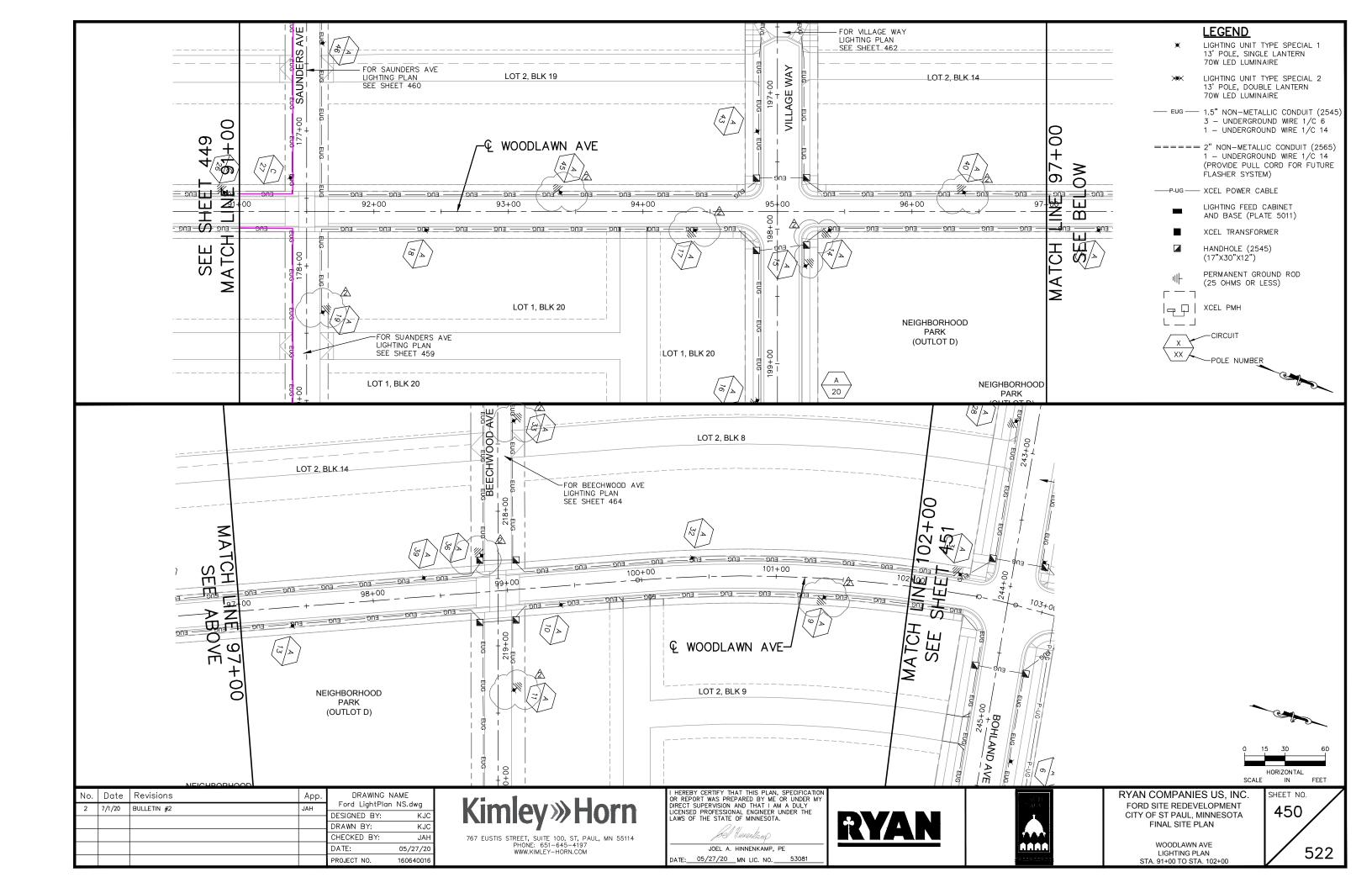
PERMIT NUMBER

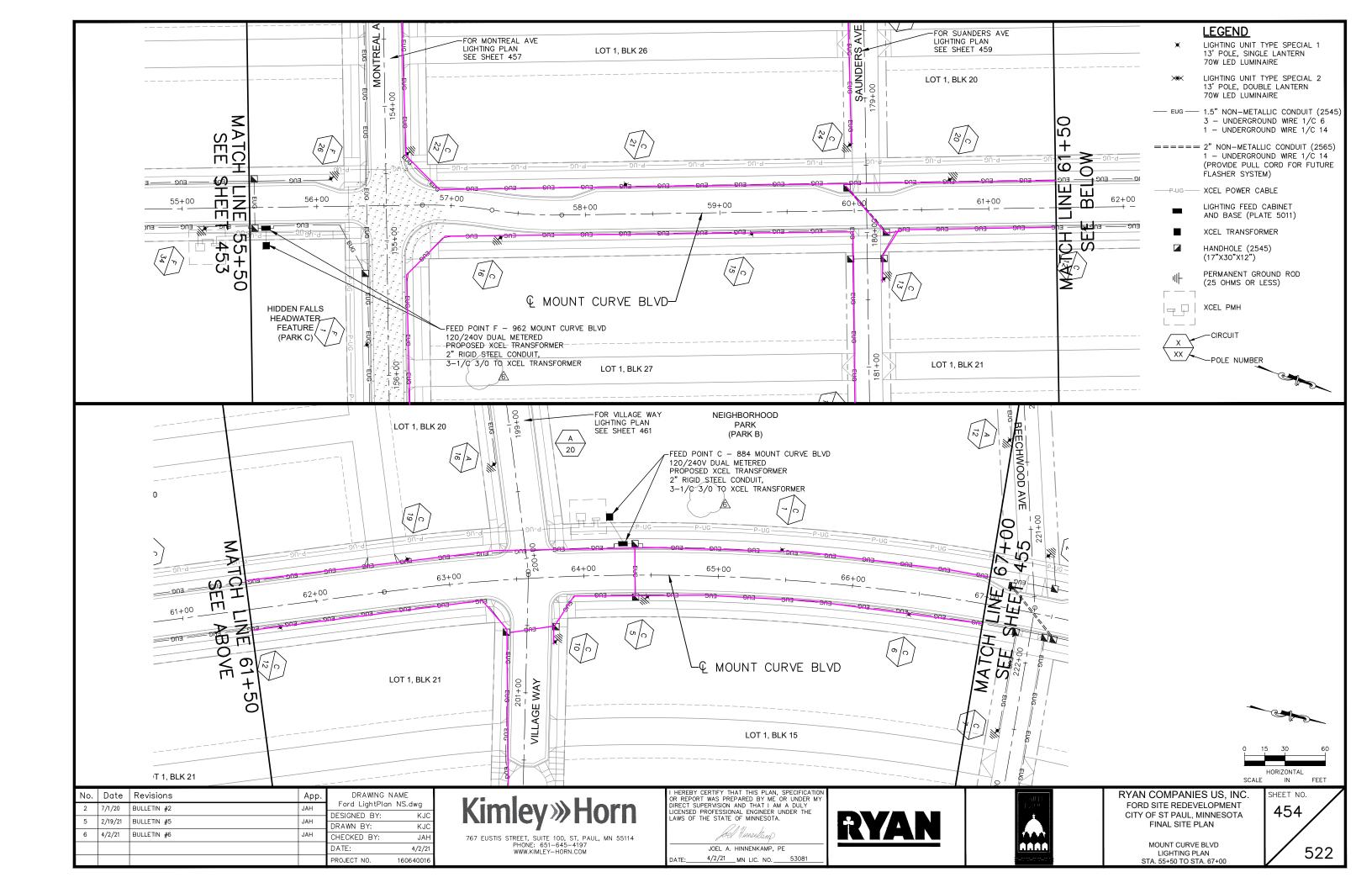
ITEMS TO BE COMPLETED PRIOR TO ACCEPTANCE OF INFRASTRUCTURE AND RELEASE OF PERMIT

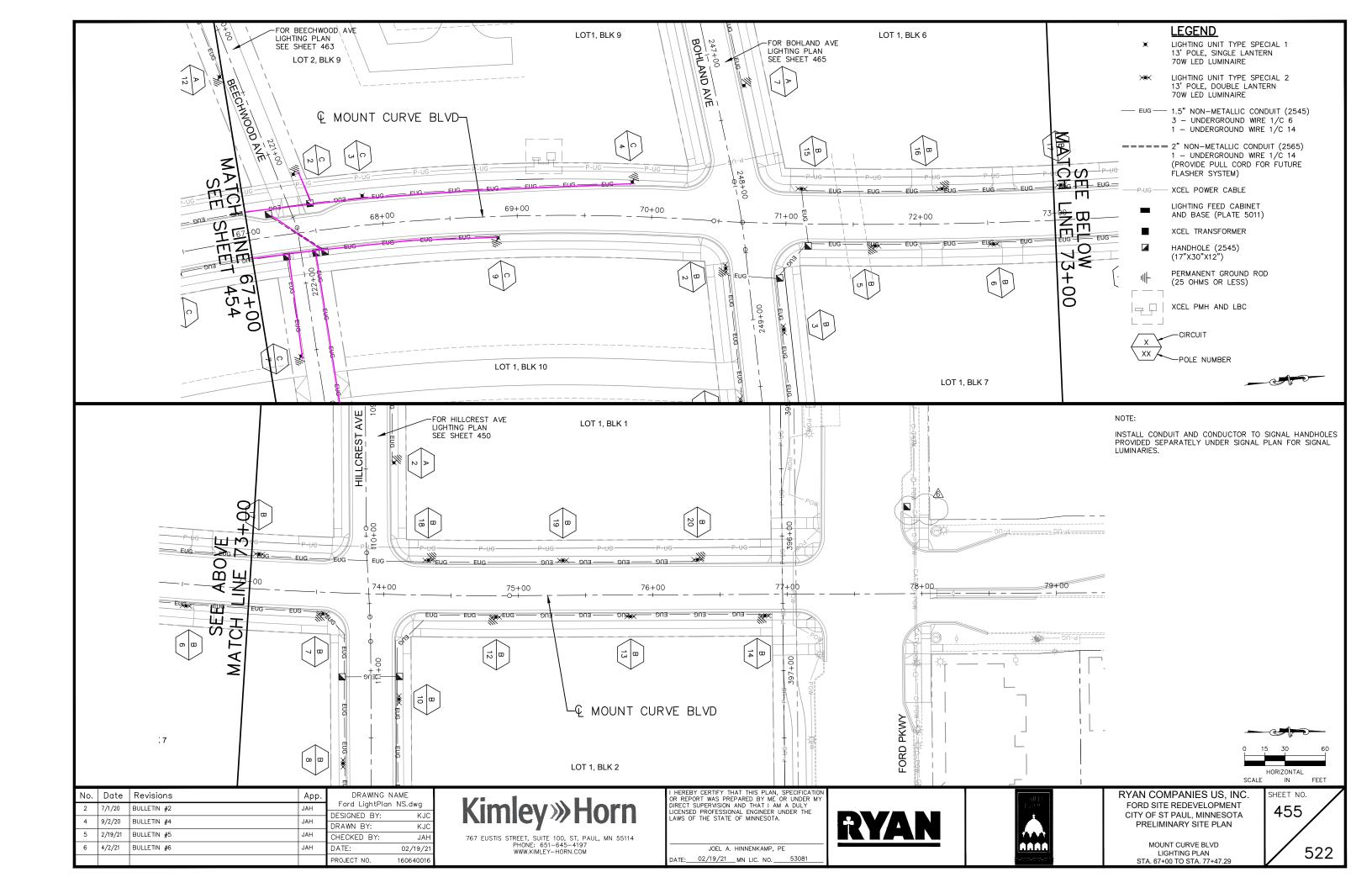
Prior to acceptance of any infrastructure and release of City permits, the following items must be completed to the satisfaction of the City:
☐ Corrective (punch list) work completed;
☐ Original reproducible CAD and PDF as-built plans, signed by the Engineer of Record, provided to Public Works; Submittal of final copies of Metropolitan Council Environmental Services and MN Pollution Control Agency Permits (Sewer Extension, SAC Determination, etc.);
☐ Full compliance with project Quality Management Plan or other document(s) governing quality management and quality assurance;
☐ Documentation of compliance with all applicable City and non-City permit requirements, including, but not limited to: City Public Works Right-of-Way Office, Minnesota Pollution Control Agency, Capitol Region Watershed District, and National Pollution Discharge Elimination System permit requirements;
NA Documentation of roadway materials at compaction of grading and base, plant mix design report, strength;
NATI Video of all sanitary sewer mains and laterals, storm sewer mains and laterals, and any structural BMP's (pipe galleries, draintile, sediment control structures, weir structures, etc.) installed under any permit, provided to the Public Works Sewer Division;
NA Sewer Permit drawings for paving connections or stubs installed to service vertical development provided to Public Works, in addition to Private Service Lateral Permit Drawings;
Documentation of Public Works notified for signal and lighting inspection of pole field layouts (staking), conduits and foundations installed, poles and wiring installed, and head positioning and phasing/detection verification (signals only);
NA For infrastructure within parks: Documentation that Parks Department has been notified of completion status;
NA All applicable operation and maintenance manuals provided to Public Works; and
△ Certificate of Compliance signed and submitted to City by Engineer of Record.
·
RELEASE OF PERMIT:
Permit No Council Res. No Permit Date
Release Authorized by Title

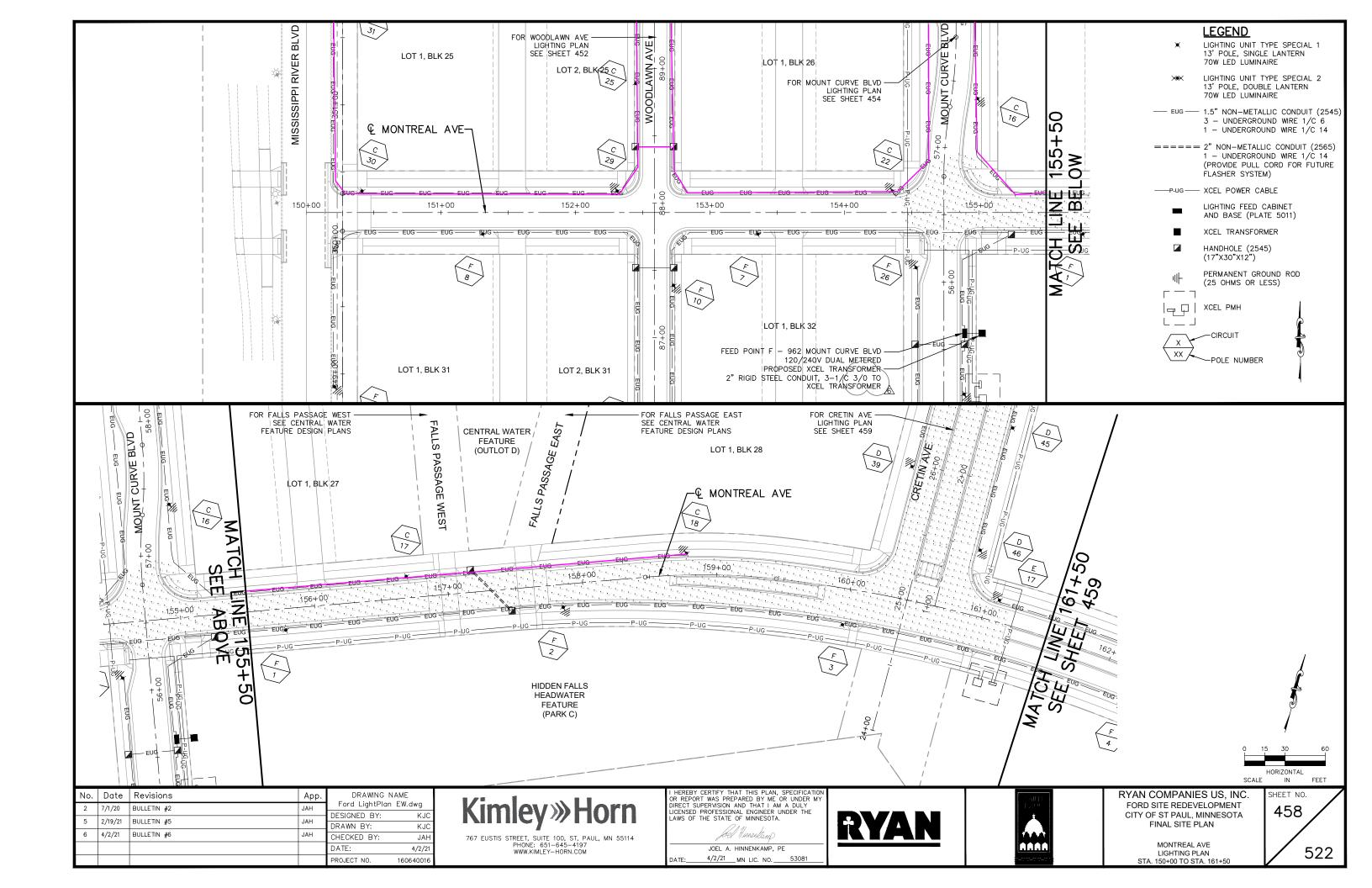


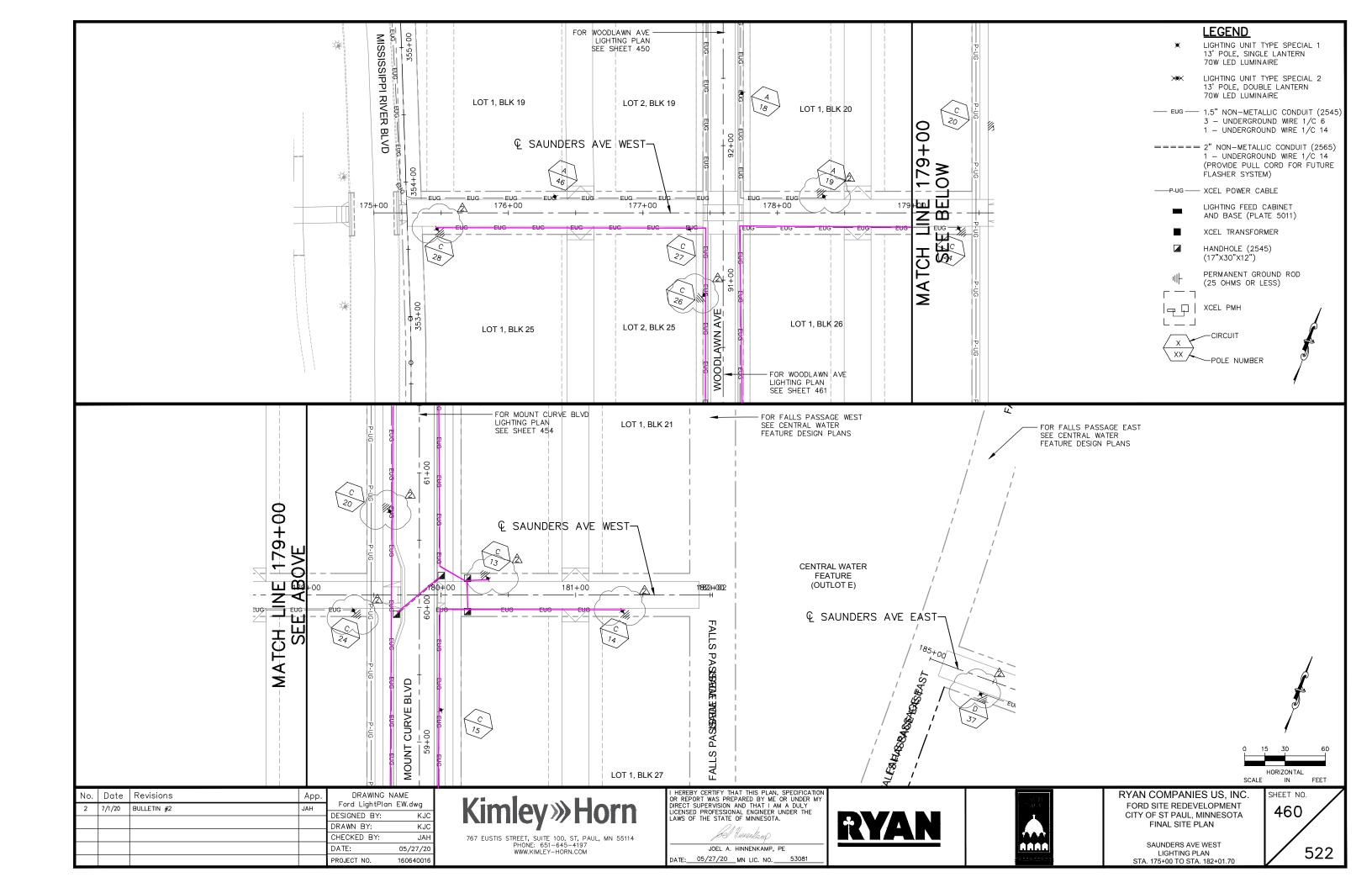


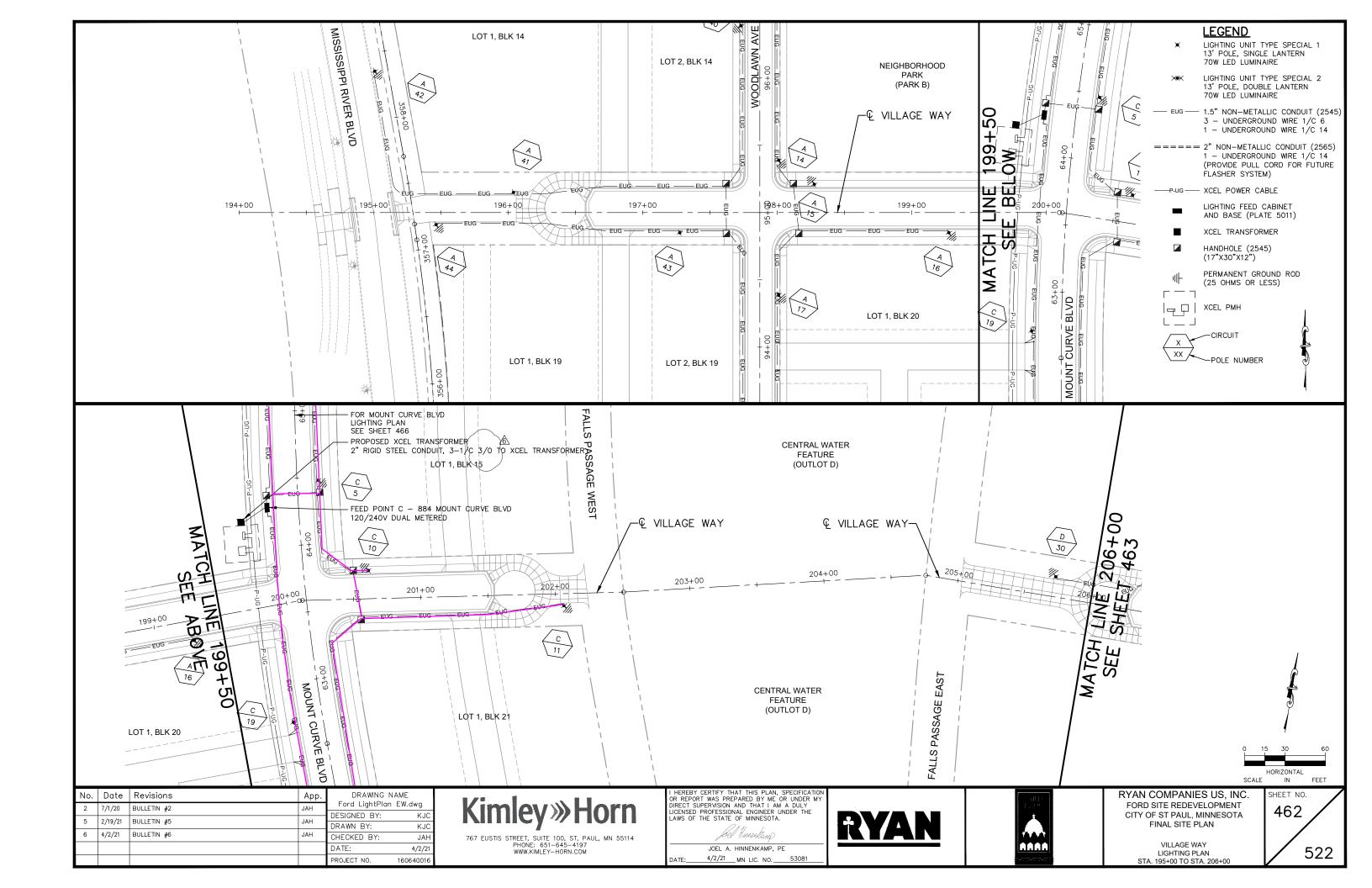


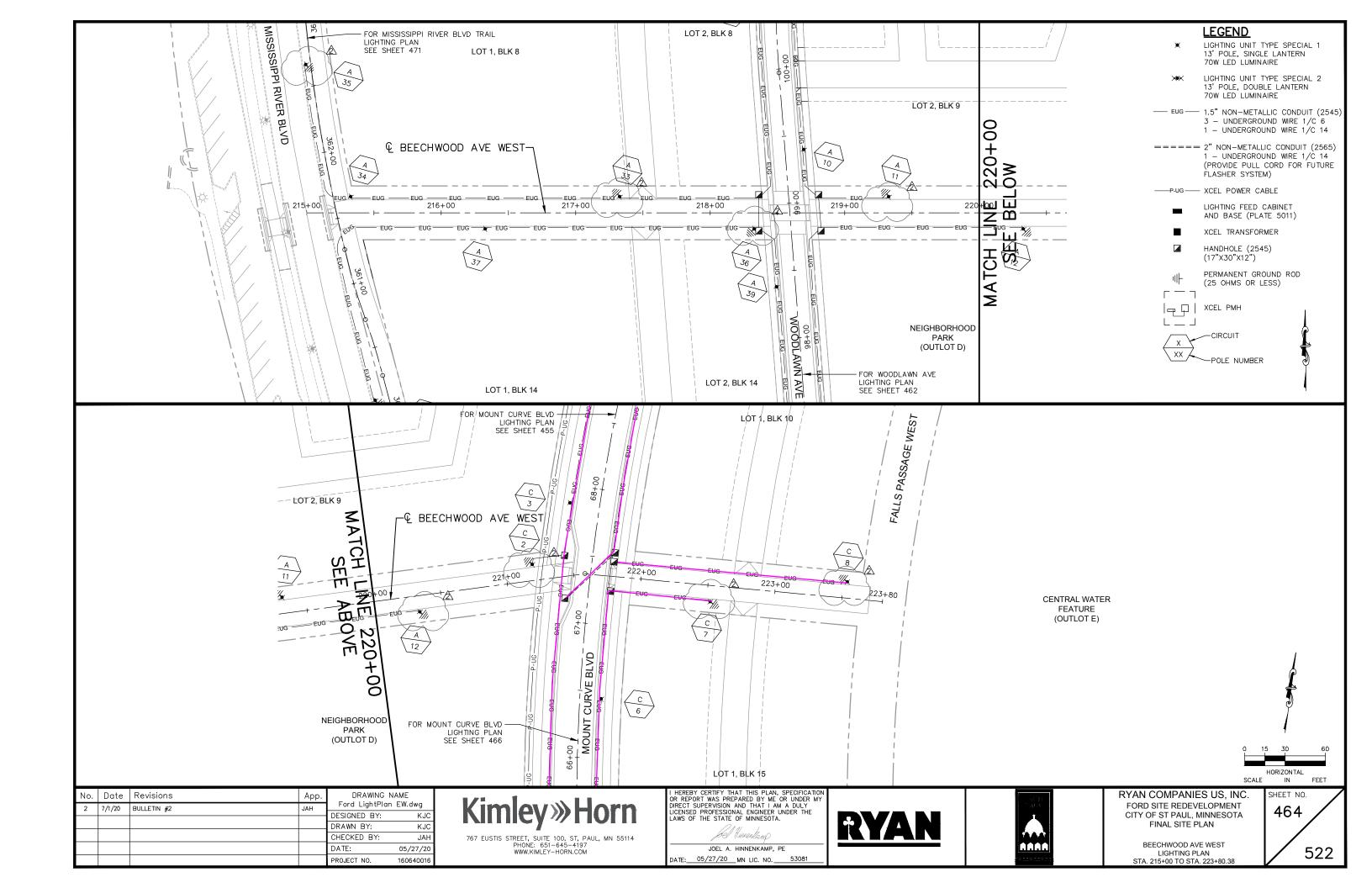


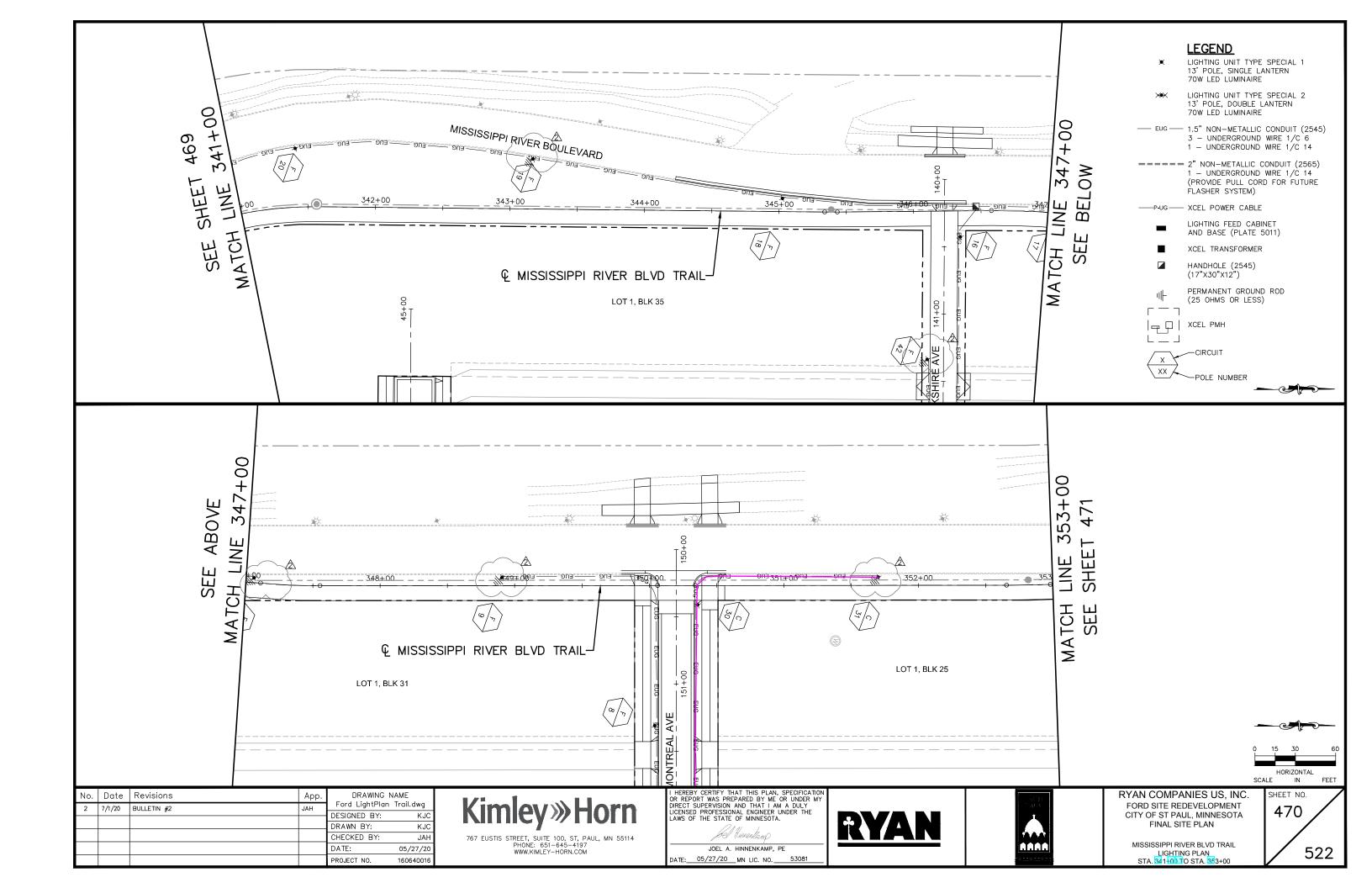






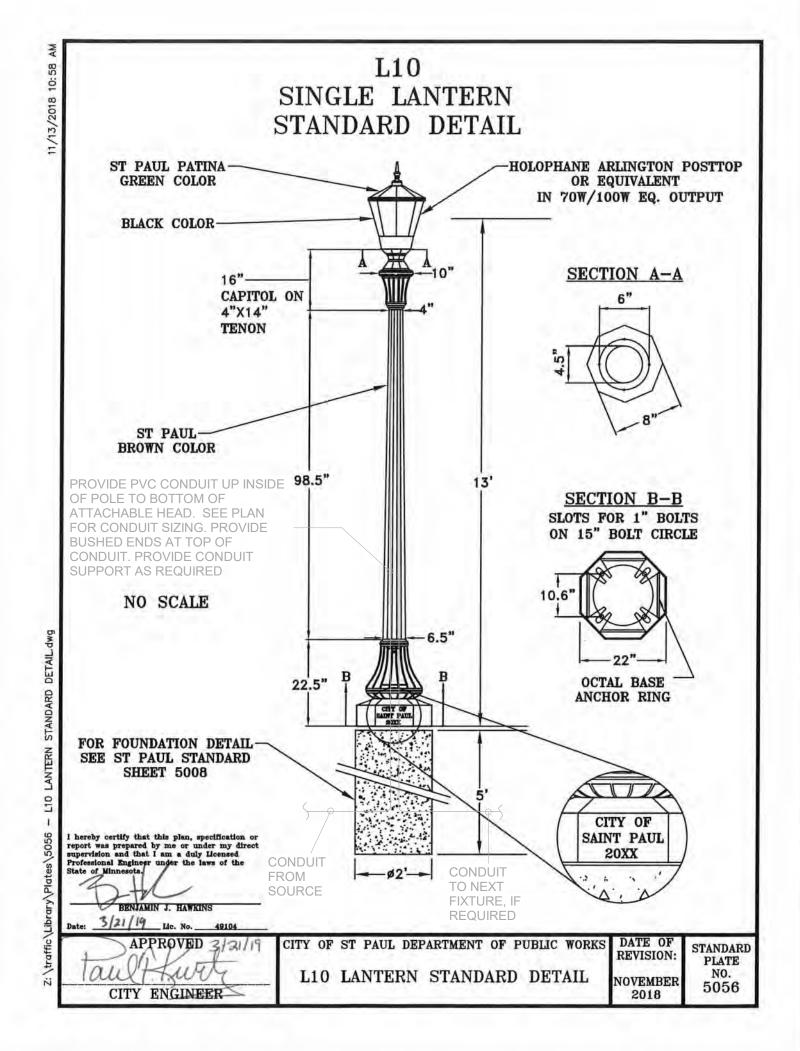








A. TYPE 'A' FIXTURES SHOWN HALFTONE AND ANNOTATED WITH "(NIC)" ARE NOT INCLUDED IN THIS SCOPE OF WORK, BUT ARE PLANNED IN ADJACENT AREAS AND CONTRIBUTE TO LIGHTING LEVELS SHOWN ON PHOTOMETRIC PLANS.



BULLETIN #1 APP. DRAWN BY: WN

CHECKED BY: WN

PROJECT NO. 20009

09/02/2020

530 N THIRD ST, SUITE 120, MINNEAPOLIS, MN 55102 PH: 612.333.3702 FAX: 515.288.8359 www.thinkconfluence.com

I HEREBY CERTIFY THAT THIS PLAN, SPECIFICATION, OR REPORT WAS PREPARED BY ME OR UNDER MY DIRECT SUPERVISION, AND THAT I AM A DULY LICENSED PROFESSIONAL ENGINEER UNDER THE LAWS OF THE STATE OF MINNESOTA.


DATE: 08/10/20 LICENSE #: 49864





TELEPHONE: 415-314-7862





MODEL: ARE2-P40-27K-AS-PY5-CMC(ST PAUL PATINA GREEN/BLACK)-S. NOTE: PROVIDE WITH 13' ST. PAUL STANDARD POLE, BASE, AND

LUMINAIRE SCHEDULE - ELECTRICAL SITE PLAN

NOTE: PROVIDE WITH 13' ST. PAUL STANDARD POLE, BASE, AND

B: DESC: ADJUSTABLE IN-GRADE LIGHT, 7" DIAMETER

MODEL: PDX7 B 12LED WHT30K MVOLT FL FLCSR 34S

MODEL: VENUX TC 3D W927 (LENGTHS PER PLANS) IP67

ELECTRICAL SERVICE AND DISTRIBUTION ASSEMBLY.

E: DESC: LED POINT LIGHT, RECESSED IN HANDRAIL

IN THIS SCHEDULE ARE INCLUDED IN EVERY SCOPE OF WORK.

NOTE: PROVIDE WITH LED LINEAR, NON-DIMMABLÉ, IP65-RATED DRIVER

NOTE: PROVIDE WITH DRIVER SIZED TO SUPPORT ASSOCIATED LOAD AND MAXILED MAXILINK DMX/POWER INTEGRATOR. CONNECT TO

NOTE: PROVIDE WITH WAGNER, NON-DIMMABLE DRIVER SIZED TO SUPPORT ASSOCIATED LOAD AND WITH IN-GROUND, NEMA 3R

ENCLOSURE. REFER TO MANUFACTURER'S INSTALLATION INSTRUCTIONS. SHOP DRAWING REVIEW REQUIRED.

NOTE: THIS SCHEDULE IS INTENDED TO BE A MASTER LUMINAIRE SCHEDULE FOR WORK IN PARK A, PARK C, OUTLOT C, AND OUTLOT D. NOT ALL LUMINAIRES LISTED

CONTROLBRIGHT DMX CONTROLLER AND REMOTE ACCESS GATEWAY IN

C: DESC: ENCAPSULATED OUTDOOR RATED FLEXIBLE LED

TYPE A: DESC: POST-TOP AREA LIGHT

FOUNDATION.

FOUNDATION.

SERIES: ARLINGTON

A1: DESC: POST-TOP AREA LIGHT MANUFACTURER: HOLOPHANE

> MANUFACTURER: HYDREL SERIES: PARADOX 7

MANUFACTURER: LED LINEAR

SIZED TO SUPPORT ASSOCIATED LOAD

SERIES: VARIOLED FLEX

D: DESC: LANDSCAPE LIGHT MANUFACTURER: MAXILED SERIES: MAXIPUNCH

> MANUFACTURER: WAGNER SERIES: LUMENPOD16 MODEL: LULF27K703

MODEL: 302

SERIES: ARLINGTON

MANUFACTURER: HOLOPHANE

RYAN COMPANIES US, INC FORD SITE REDEVELOPMENT CITY OF SAINT PAUL, MN

SHEET NO. OUTLOT D E100

REVISION SCHEDULE ISSUE NO. DATE REVISIONS 09/02/2020 BULLETIN #1

CONFLUENCE

ELECTRICAL SITE PLAN

A. TYPE 'A' FIXTURES SHOWN HALFTONE AND ANNOTATED WITH "(NIC)" ARE NOT INCLUDED IN THIS SCOPE OF WORK, BUT ARE PLANNED IN ADJACENT AREAS AND CONTRIBUTE TO LIGHTING LEVELS SHOWN ON PHOTOMETRIC PLANS.

 $\langle \# \rangle$ KEYED NOTES - ELECTRICAL SITE PLAN

1. NOT USED.

- 2. UTILITY TRANSFORMER. VERIFY LOCATION AND REQUIREMENTS WITH UTILITY COMPANY ENGINEER. PROVIDE CONCRETE PAD AS REQUIRED. REFER TO ELECTRICAL DETAIL.
- 3. ELECTRICAL SERVICE AND DISTRIBUTION ASSEMBLY DCD. REFER TO RISER DIAGRAM SHEET E300.
- 4. PROVIDE 1-1/2" PVC WITH PULL CORD FROM PANEL DCD-H1 TO ZAMBONI SHELTER. STUB UP 48" AFF AND CAP.
- 5. PROVIDE CONNECTION TO IRRIGATION PUMP VFD. VERIFY LOCATION IN THE FIELD. CIRCUIT TO PANEL DCD-H1 WITH 1" PVC -(3) #10 AND (1) #12 GROUND.
- 6. PROVIDE JUNCTION BOX WITH 480V-3Ph-20A NEMA 3R RATED SINGLE TWIST-LOCK RECEPTACLE FOR FOUNTAIN PUMP. LOCATE RECEPTACLE NEAR BACK OF ARCHWAY ABOVE WATER LINE. PROVIDE MATCHING PLUGSET ON PUMP. CIRCUIT TO PANEL DCD-H1 WITH 1" PVC - (3) #10 AND (1) #12 GROUND.
- PROVIDE 1-1/2" PVC WITH PULL CORD TO PANEL DCD-H1. PROVIDE CAP ON CONDUIT. MARK CONDUIT FOR FUTURE USE.
- 8. LOW VOLTAGE/LED LIGHTING FIXTURE POWER SUPPLY/DRIVER IN NEMA 3R ENCLOSURE. LOCATE IN PLANTING OR LAWN AREA -COORDINATE WITH LANDSCAPE ARCHITECT PRIOR TO INSTALLATION.
- (9. CIRCUIT NOTED CORRESPONDS TO CIRCUIT AT CITY FEED POINT. CONNECT FIXTURE TO CITY ELECTRICAL DISTRIBUTION, COORDINATE WITH INFRASTRUCTURE LIGHTING PLANS.
- 10.LOCATION OF CITY FEED POINT B 2233 BOHLAND AVE. 120/240V METERED DISTRIBUTION.

1 ELECTRICAL PLAN - AREA 2 1" = 30'-0"

REVISION SCHEDULE DATE REVISIONS APP. ISSUE NO. 09/02/2020 BULLETIN #1

BULLETIN #1

DRAWN BY: WN CHECKED BY: WN 09/02/2020

PROJECT NO. 20009


CONFLUENCE

530 N THIRD ST, SUITE 120, MINNEAPOLIS, MN 55102 PH: 612.333.3702 FAX: 515.288.8359 www.thinkconfluence.com

I HEREBY CERTIFY THAT THIS PLAN, SPECIFICATION, OR REPORT WAS PREPARED BY ME OR UNDER MY DIRECT SUPERVISION, AND THAT I AM A DULY LICENSED PROFESSIONAL ENGINEER UNDER THE LAWS OF THE STATE OF MINNESOTA.

DATE: 08/10/20 LICENSE #: 49864





RYAN COMPANIES US, INC FORD SITE REDEVELOPMENT CITY OF SAINT PAUL, MN BULLETIN #1

SHEET NO. OUTLOT D E101

A. TYPE 'A' FIXTURES SHOWN HALFTONE AND ANNOTATED WITH "(NIC)" ARE NOT INCLUDED IN THIS SCOPE OF WORK, BUT ARE PLANNED IN ADJACENT AREAS AND CONTRIBUTE TO LIGHTING LEVELS SHOWN ON PHOTOMETRIC PLANS.

KEYED NOTES - ELECTRICAL SITE PLAN

1. CIRCUIT NOTED CORRESPONDS TO CIRCUIT AT CITY FEED POINT.
CONNECT FIXTURE TO CITY ELECTRICAL DISTRIBUTION,
COORDINATE WITH INFRASTRUCTURE LIGHTING PLANS.

1 ELECTRICAL PLAN - AREA 3 1" = 30'-0"

REVISION SCHEDULE

ISSUE NO. DATE REVISIONS APP.

1 09/02/2020 BULLETIN #1

BULLETIN #1

DRAWN BY: WN
CHECKED BY: WN

PROJECT NO. 20009

09/02/2020

CONFLUENCE

530 N THIRD ST, SUITE 120, MINNEAPOLIS, MN 55102 PH: 612.333.3702 FAX: 515.288.8359 www.thinkconfluence.com


I HEREBY CERTIFY THAT THIS PLAN, SPECIFICATION, OR REPORT WAS PREPARED BY ME OR UNDER MY DIRECT SUPERVISION, AND THAT I AM A DULY LICENSED PROFESSIONAL ENGINEER UNDER THE LAWS OF THE STATE OF MINNESOTA.

PRINTED NAME: Willow Nichols
SIGNATURE:

DATE: 08/10/20 LICENSE #: 49864

RYAN

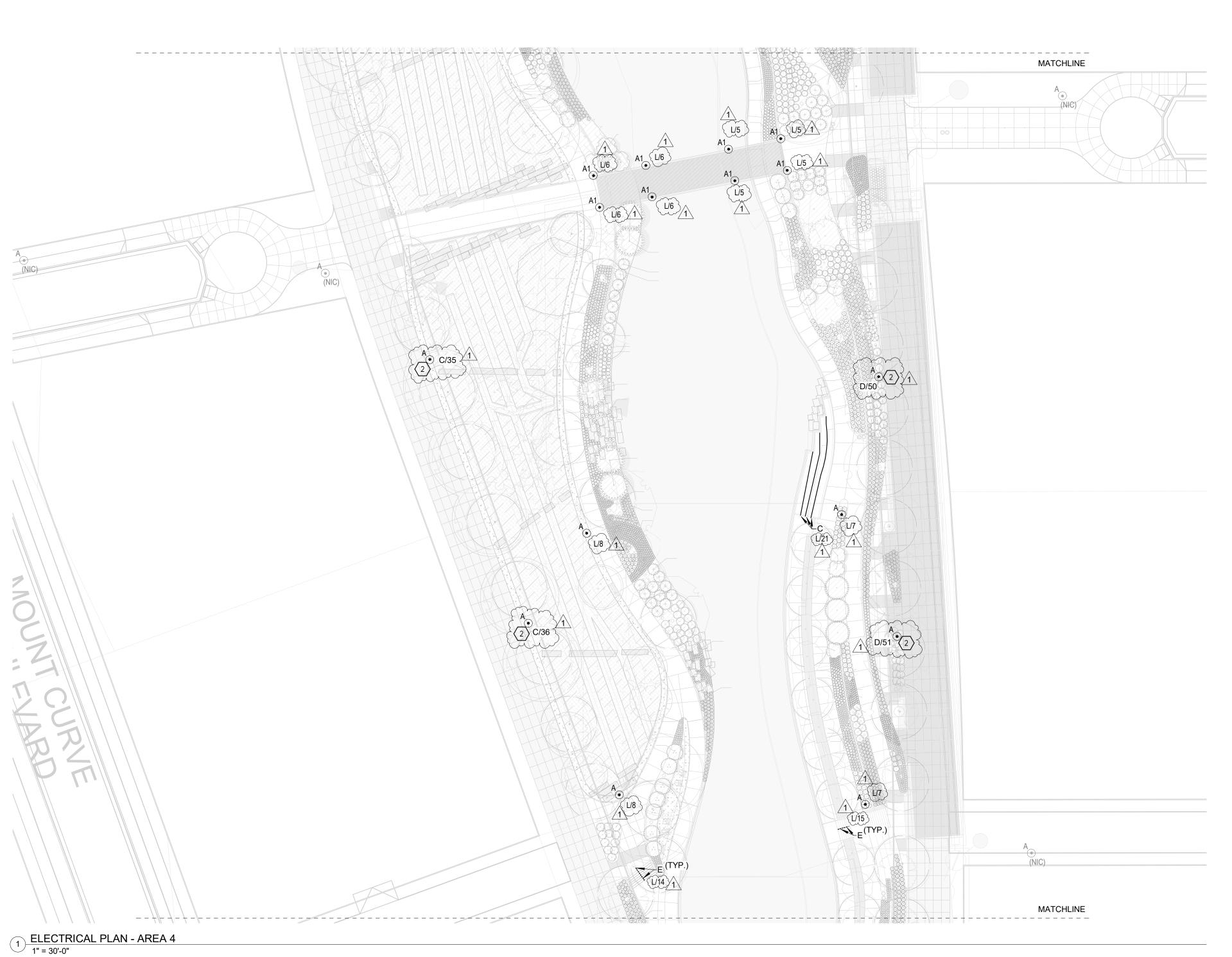




RYAN COMPANIES US, INC
FORD SITE REDEVELOPMENT
CITY OF SAINT PAUL, MN
BULLETIN #1

OUTLOT D E102

ELECTRICAL OUTLOT D PLAN



A. TYPE 'A' FIXTURES SHOWN HALFTONE AND ANNOTATED WITH "(NIC)" ARE NOT INCLUDED IN THIS SCOPE OF WORK, BUT ARE PLANNED IN ADJACENT AREAS AND CONTRIBUTE TO LIGHTING LEVELS SHOWN ON PHOTOMETRIC PLANS.

⟨#⟩ KEYED NOTES - ELECTRICAL SITE PLAN

. LOW VOLTAGE/LED LIGHTING FIXTURE POWER SUPPLY/DRIVER IN NEMA 3R ENCLOSURE. LOCATE IN PLANTING OR LAWN AREA -COORDINATE WITH LANDSCAPE ARCHITECT PRIOR TO INSTALLATION.

CIRCUIT NOTED CORRESPONDS TO CIRCUIT AT CITY FEED POINT. CONNECT FIXTURE TO CITY ELECTRICAL DISTRIBUTION,
COORDINATE WITH INFRASTRUCTURE LIGHTING PLANS.

REVISION SCHEDULE ISSUE NO. DATE REVISIONS APP. BULLETIN #1 09/02/2020

BULLETIN #1

DRAWN BY: WN CHECKED BY: WN 09/02/2020

PROJECT NO. 20009

CONFLUENCE


530 N THIRD ST, SUITE 120, MINNEAPOLIS, MN 55102 PH: 612.333.3702 FAX: 515.288.8359 www.thinkconfluence.com

I HEREBY CERTIFY THAT THIS PLAN, SPECIFICATION, OR REPORT WAS PREPARED BY ME OR UNDER MY DIRECT SUPERVISION, AND THAT I AM A DULY LICENSED PROFESSIONAL ENGINEER UNDER THE LAWS OF THE STATE OF MINNESOTA.

DATE: 08/10/20 LICENSE #: 49864







RYAN COMPANIES US, INC FORD SITE REDEVELOPMENT CITY OF SAINT PAUL, MN BULLETIN #1

SHEET NO. OUTLOT D E103

ELECTRICAL OUTLOT D PLAN

A. TYPE 'A' FIXTURES SHOWN HALFTONE AND ANNOTATED WITH "(NIC)" ARE NOT INCLUDED IN THIS SCOPE OF WORK, BUT ARE PLANNED IN ADJACENT AREAS AND CONTRIBUTE TO LIGHTING LEVELS SHOWN ON PHOTOMETRIC PLANS.

KEYED NOTES - ELECTRICAL SITE PLAN

1. LOW VOLTAGE/LED LIGHTING FIXTURE POWER SUPPLY/DRIVER IN NEMA 3R ENCLOSURE. LOCATE IN PLANTING OR LAWN AREA - COORDINATE WITH LANDSCAPE ARCHITECT PRIOR TO INSTALLATION.

CIRCUIT NOTED CORRESPONDS TO CIRCUIT AT CITY FEED POINT. CONNECT FIXTURE TO CITY ELECTRICAL DISTRIBUTION, COORDINATE WITH INFRASTRUCTURE LIGHTING PLANS.

1 ELECTRICAL PLAN - AREA 5 1" = 30'-0"

REVISION SCHEDULE ISSUE NO. DATE REVISIONS APP. BULLETIN #1 09/02/2020

BULLETIN #1

DRAWN BY: WN CHECKED BY: WN

PROJECT NO. 20009

09/02/2020


530 N THIRD ST, SUITE 120, MINNEAPOLIS, MN 55102 PH: 612.333.3702 FAX: 515.288.8359 www.thinkconfluence.com

CONFLUENCE

I HEREBY CERTIFY THAT THIS PLAN, SPECIFICATION, OR REPORT WAS PREPARED BY ME OR UNDER MY DIRECT SUPERVISION, AND THAT I AM A DULY LICENSED PROFESSIONAL ENGINEER UNDER THE LAWS OF THE STATE OF MINNESOTA.

DATE: 08/10/20 LICENSE #: 49864





RYAN COMPANIES US, INC FORD SITE REDEVELOPMENT CITY OF SAINT PAUL, MN BULLETIN #1

SHEET NO. OUTLOT D E104

ELECTRICAL OUTLOT D PLAN